

Overview - Map 1 of 15

Location: Haddam, etc.

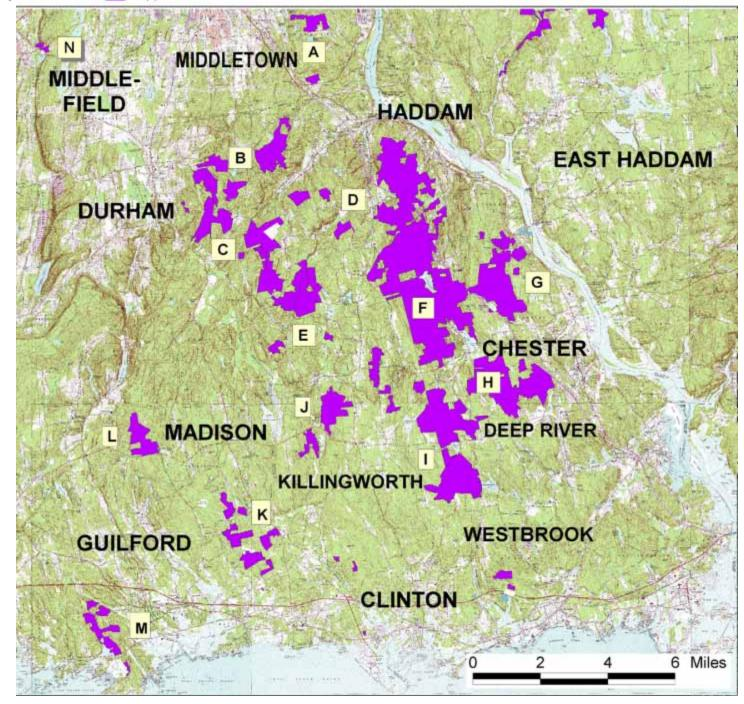
Description: This map depicts an approximation of property boundaries. Please observe all signs and boundary markers. Consult the current Hunting and Trapping field guide for a list of permissable hunting and trapping.

Map Updated: 6/1/06

Note: This map depicts an approximation of property boundaries. Please obey all postings.

7 SYMBOLS:

Approximate Boundaries





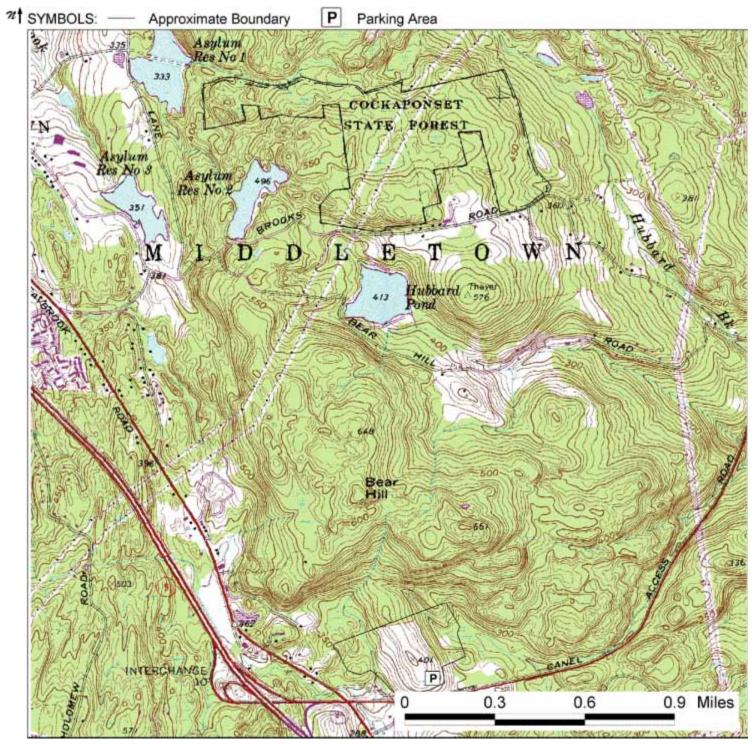
Map 2 of 15

Location: Middletown; Middle Haddam Quadrangle

Description: 246 acres; Open field, hardwood shrub habitat under powerline and mixed hardwoods.

Access: To northern parcel from Brooks Rd. To southern parcel from a small parking lot located on the north side of Aircraft Rd.

Map Updated: 6/1/06



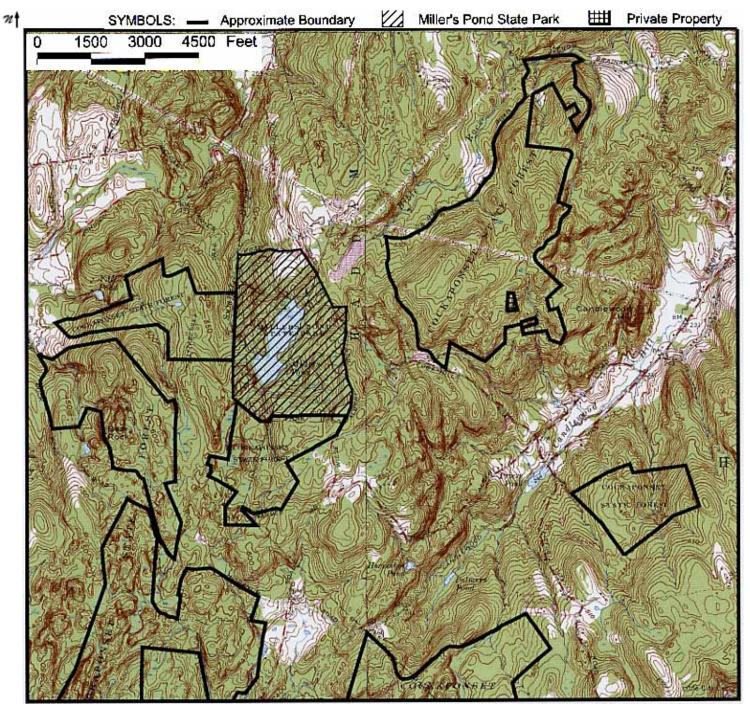


Map 3 of 15

Location: Durham, Haddam; Durham Quadrangle, Haddam Quadrangle Description: 2054 acres; Predominantly upland hardwoods with substatial mountain laurel understory, wetlands and shrub habitat under Power Line R.O.W.

Access: From town roads.

Map Updated: 12/1/00





n

Cockaponset State Forest

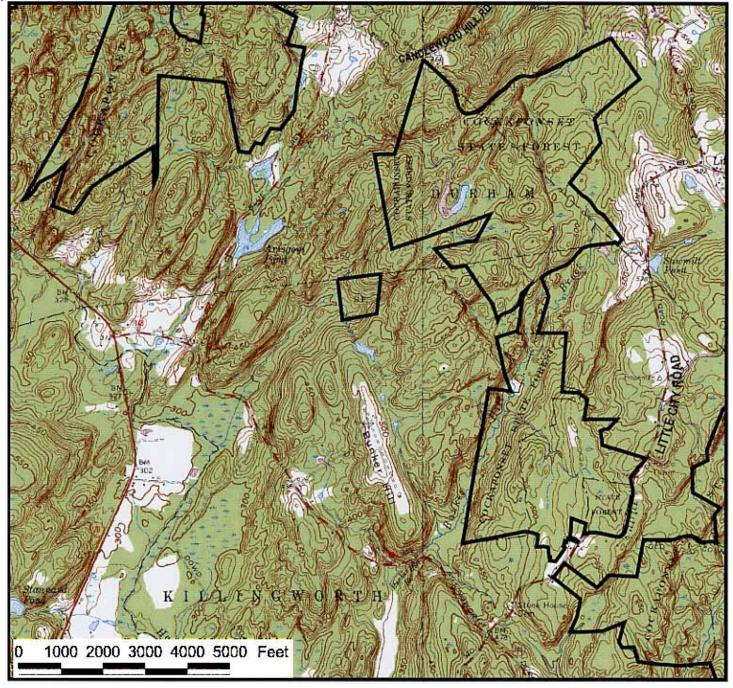
Map 4 of 15

Location: Haddam; Haddam Quadrangle, Durham Quadrangle Description: 1975 acres; Predominantly upland hardwoods (with substantial mountain laurel understory) hardwood wetlands and a marsh.

Access: From Little City, Tanderwood Rd., Bunker Hill Rd. and Higganum Rd.

Map Updated: 8/1/02

SYMBOLS: — Approximate Boundary

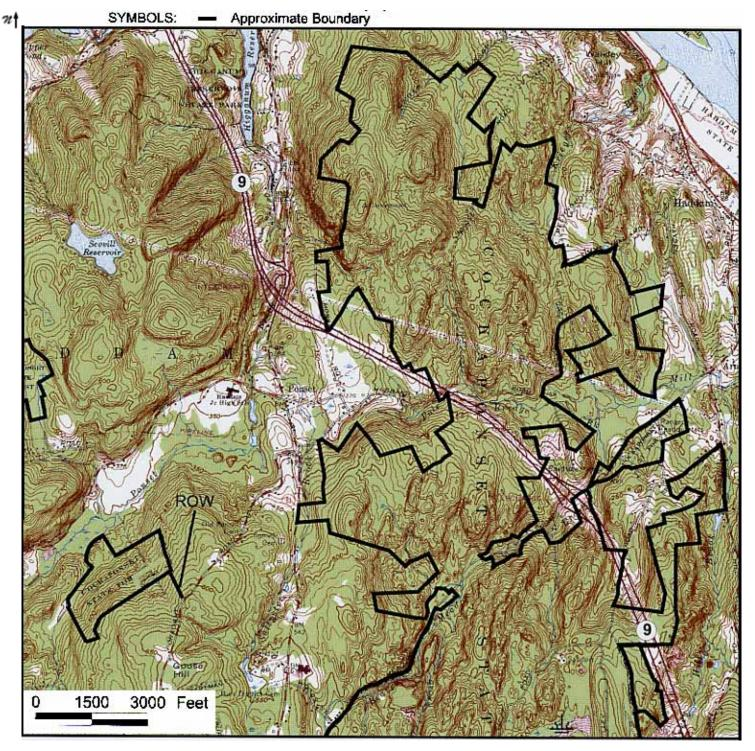




Map 5 of 15

Location: Haddam; Haddam Quadrangle Description: 578 acres; Predominantly upland hardwood with wetlands, shrub habitat and marsh.

Map Updated: 8/1/02

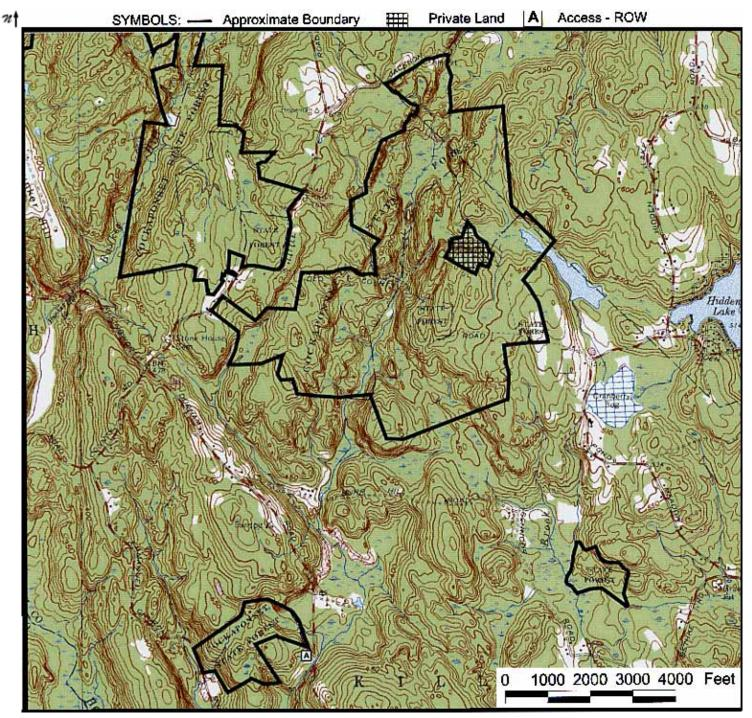




Map 6 of 15

Location: Haddam, Killingworth; Haddam Quadrangle **Description:** 1146 acres; Mixed hardwoods and wetlands.

Map Updated: 7/1/01

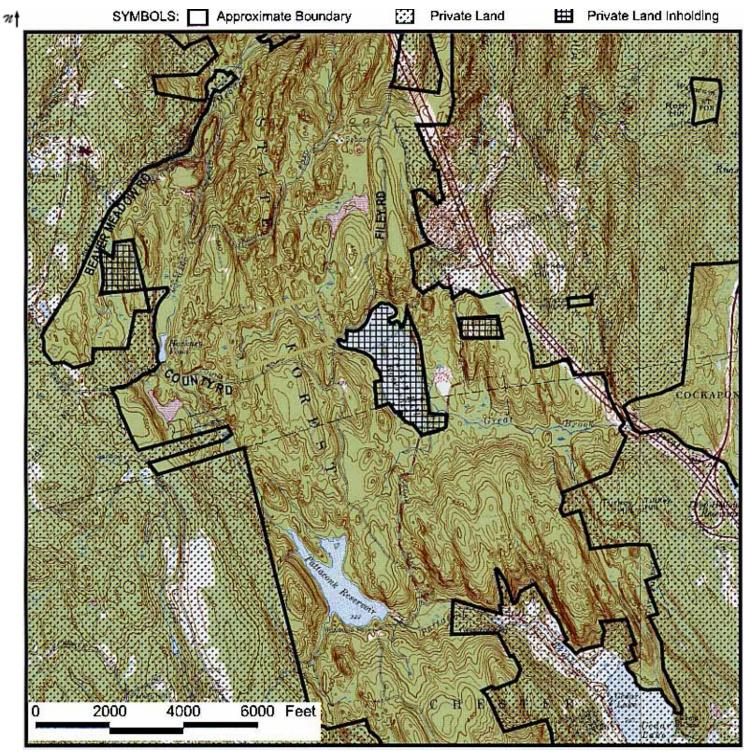




Map 7 of 15

Location: Haddam; Haddam Quadrangle Description: 5636 acres; Mixed hardwood forest and wetlands and some pine/spruce stands.

Map Updated: 10/1/01





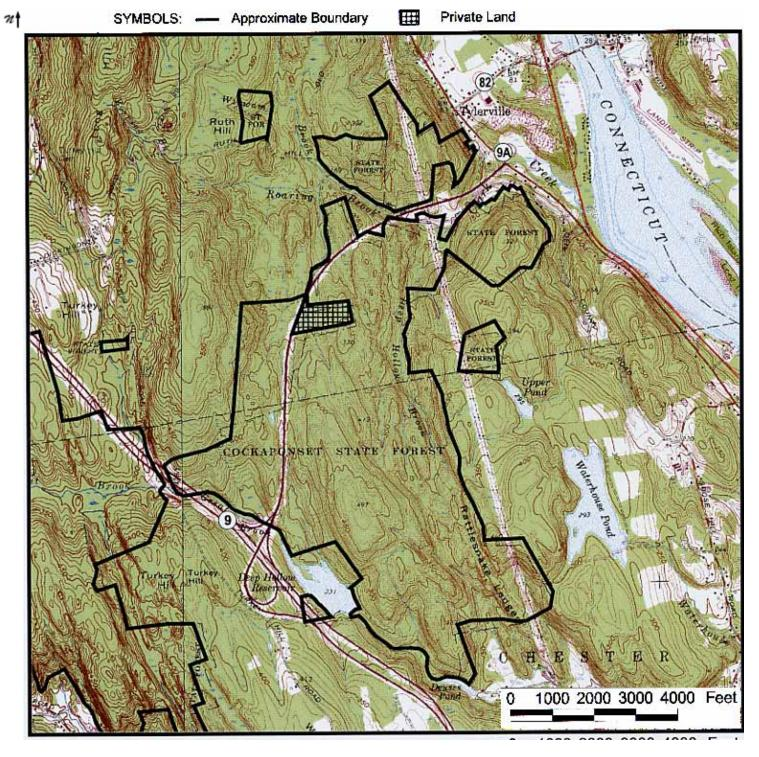
Map 8 of 15

Location: Haddam, Chester; Deep River Quadrangle

Description: 1301 acres; Predominantly mixed hardwoods; hemlock/hardwoods; wetlands and shrub habitat under powerlines.

Access: From Route 9, Exit 7.

Map Updated: 11/1/00





Map 9 of 15

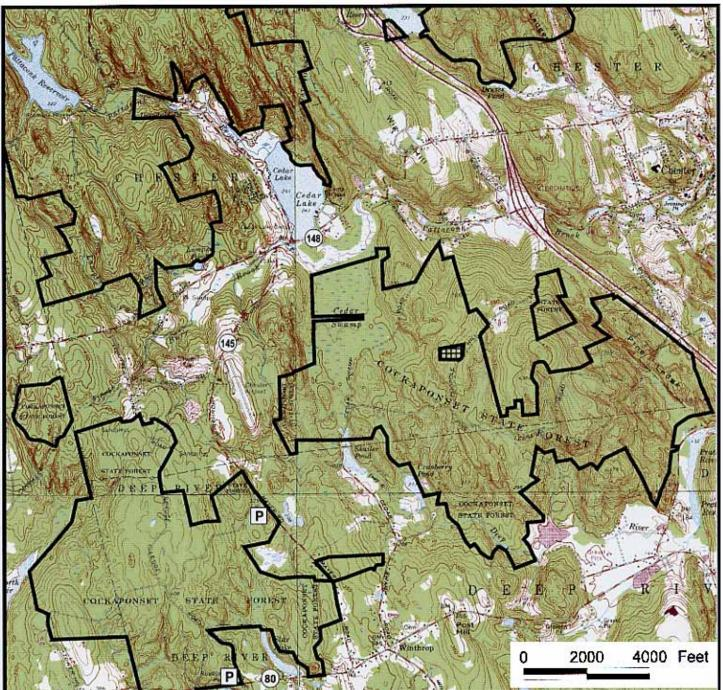
Location: Chester, Deep River, Killingworth; Deep River Quadrangle, Essex Quadrangle, Clinton Quadrangle **Description:** 2663 acres; Mixed hardwoods, hemlock, white ceder swamp, hardwood swamp and marsh. **Access:** Parking areas located on Route 80 and Route 145.

Map Updated: 12/1/00

Note: This map depicts an approximation of property boundaries. Please obey all postings.

71

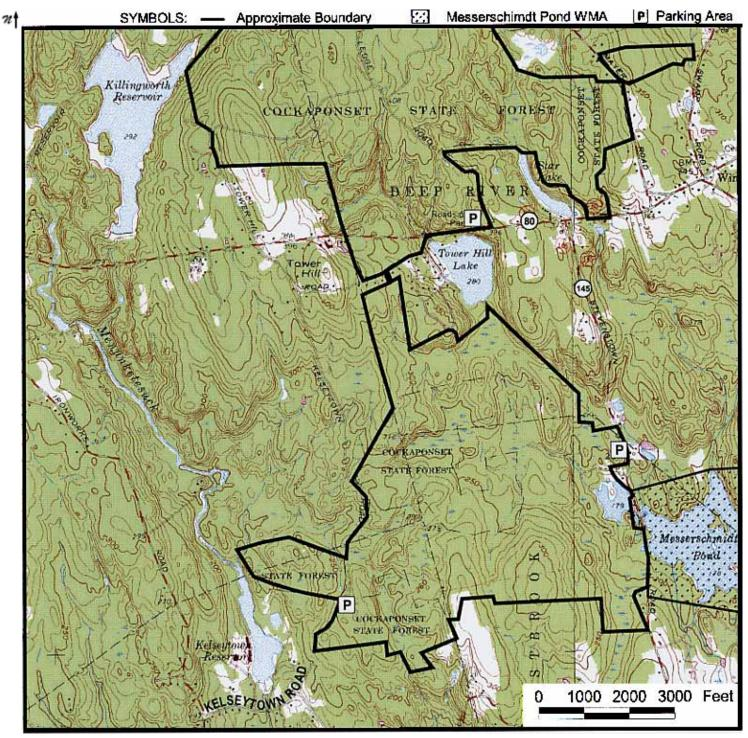
SYMBOLS: — Approximate Boundary III Private Property P Parking Area





Map 10 of 15

Location: Killingworth, Deep River, Clinton, Westbrook; Clinton Quadrangle, Essex Quadrangle
Description: 1388 acres; Mixed hardwoods, hardwood wetlands and open water.
Access: Parking lots located on Route 80, Route 145 and from the south side of Kelseytown Rd.
Map Updated: 10/1/01

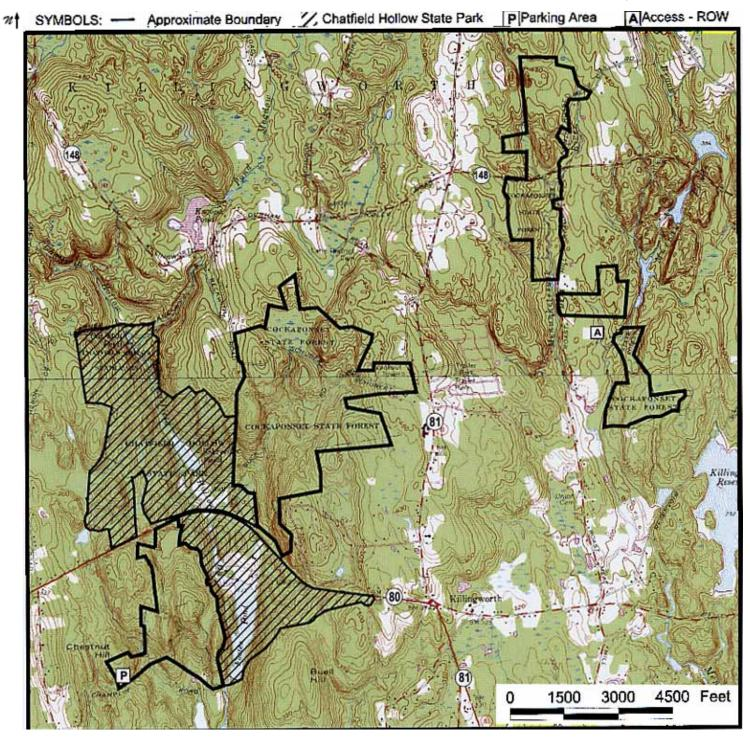




Map 11 of 15

Location: Killingworth; Clinton Quadrangle, Haddam QuadrangleDescription: 696 acres; Mixed hardwoods, white pine/norway spruce plantation, hardwood wetlands and marsh.

Map Updated: 10/1/01



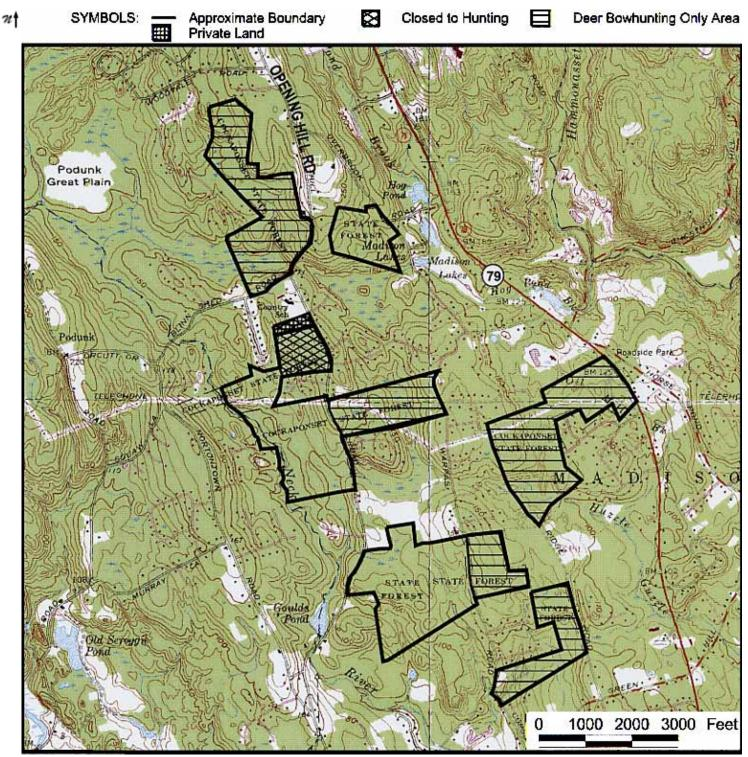


Map 12 of 15

Location: Madison; Clinton Quadrangle, Guilford Quadrangle

Description: Mixed hardwoods with some pine, hardwood wetlands and shrub habitat under powerline right of way.

Map Updated: 12/1/00





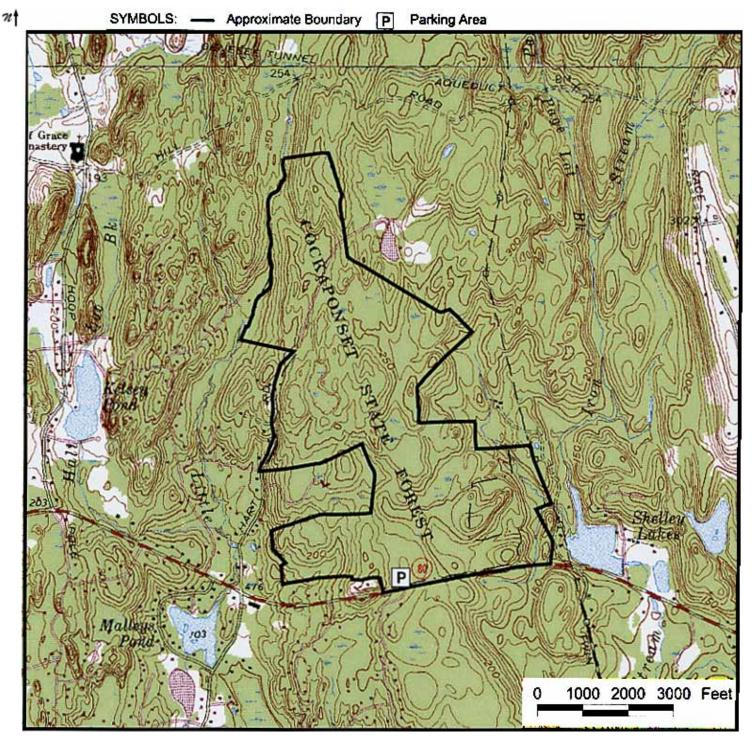
Map 13 of 15

Location: Guilford; Guilford Quadrangle

Description: 372 acres; Mixed hardwoods, and hardwood wetlands.

Access: Parking lot on North side of Route 80 west of Guilford/Madison Town line.

Map Updated: 12/1/00

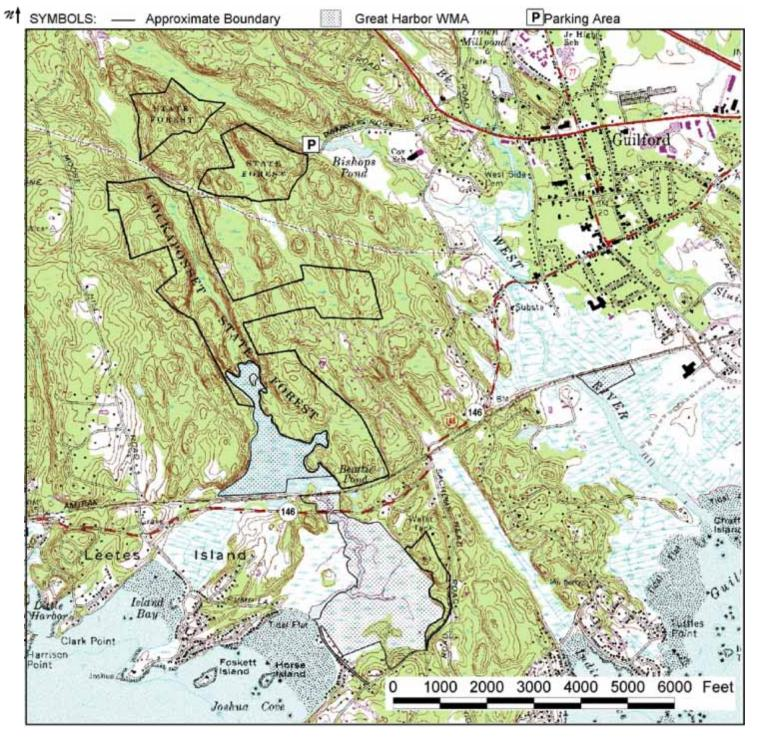




Map 14 of 15

Location: Guilford; Guilford QuadrangleDescription: 377 acres; Mixed Hardwoods and dying hemlock.Access: Parking area on Dunk Rock Road.

Map Updated: 11/1/05





Map 15 of 15

Location: Middlefield and Meriden Description: 25.8 acres Cockaponset SF and 68.5 acres Black Pond Wildlife Area Access: Old East Main St. or Mattabeseck Rd. Map Updated: 6/1/06

