

Deer Management Area - Overview Map



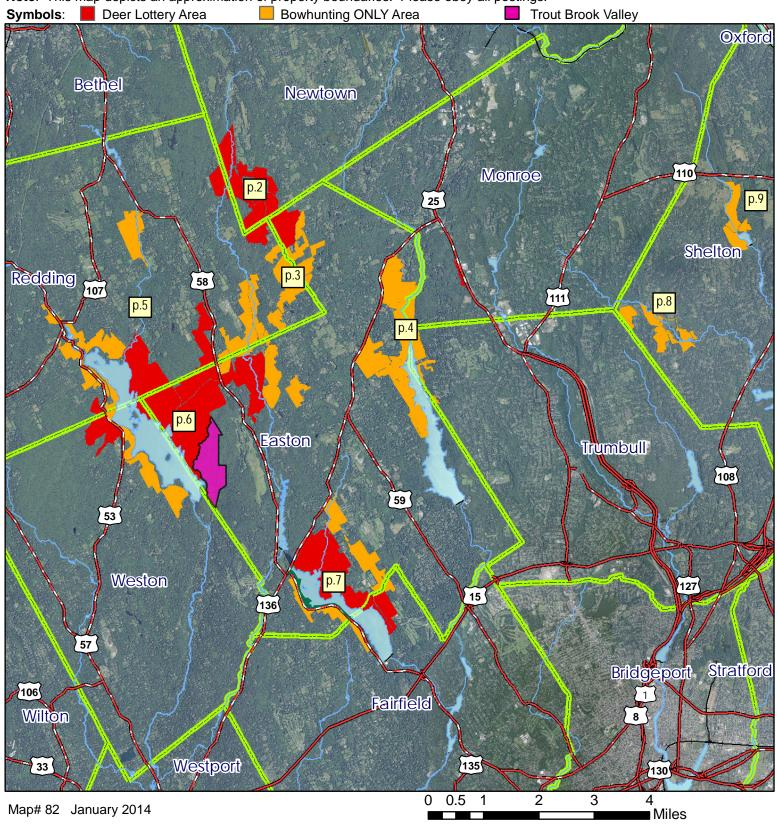
Location: Easton, Weston, Redding, Newtown, Monroe, Fairfield, Shelton

Description: Total Acreage 7,233. Some portion open as a Deer Lottery Area and some portions open to deer bowhunting

by special permit.

Access: Access to Centennial Watershed State Forest requires a permit from the Aquarion Water Company. Call (203) 452-3511 for information.

Note: This map depicts an approximation of property boundaries. Please obey all postings.





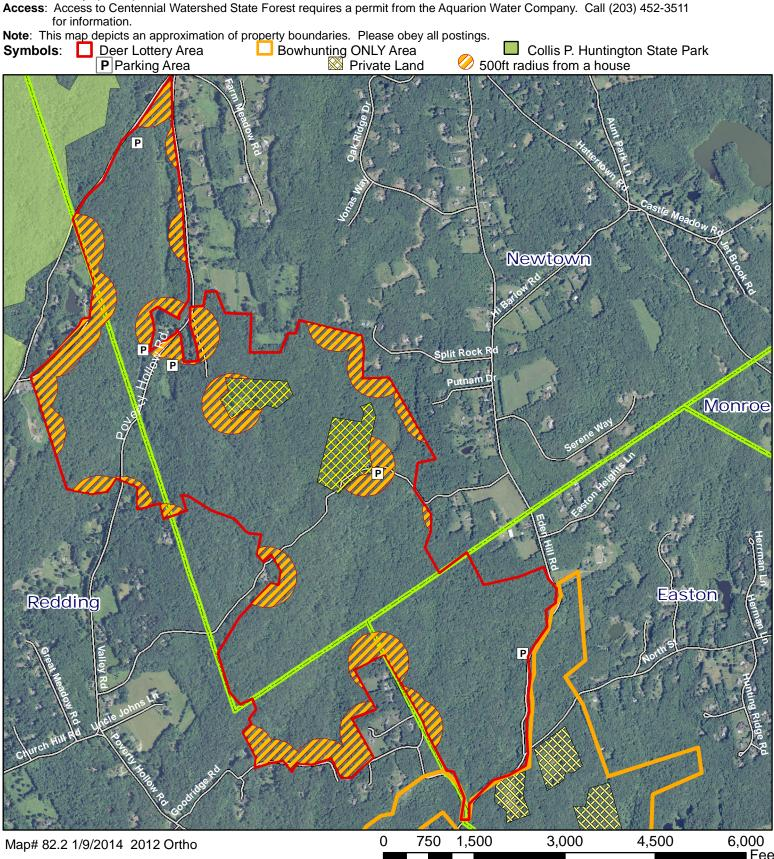
Deer Management Area - Page 2



Location: Easton, Weston, Redding

Description: Total Acreage ~853. Some portions open as a Deer Lottery Area and some portions open to deer bowhunting

by special permit.





Deer Management Area - Page 3



Location: Easton, Redding

Description: Total Acreage ~913. Some portions open as a Deer Lottery Area and some portions open to deer bowhunting

by special permit.

Access: Access to Centennial Watershed State Forest requires a permit from the Aquarion Water Company. Call (203) 452-3511

for information.

Note: This map depicts an approximation of property boundaries. Please obey all postings. **Symbols**: Deer Lottery Area Bowhunting ONLY Area 500ft radius from a house P Parking Area Private Land **Newtown** P Redding Easton Map# 82.3 1/10/2014 2012 Ortho 1,000 2,000 4,000 6,000 8,000



Deer Management Area - Page 4



Location: Easton, Monroe, Trumbull; Botsford and Long Hill Quadrangles **Description**: Total Acreage ~1282. Open to Bowhunting Only by permit.

Access: Access to Centennial Watershed State Forest requires a permit from the Aquarion Water Company. Call (203) 452-3511

for information.

Note: This map depicts an approximation of property boundaries. Please obey all postings.

P Parking Area Symbols: **Bowhunting ONLY Area** No Parking or Access from Patmar Lane Monroe Р Р Р Tashua Rd Easton Р Trumbull erhill Rd Map# 82.4 1/10/2014 1,500 3,000 6,000 9.000 12.000 2012 Ortho NAIP



Deer Management Area - Page 5



Location: Redding

Description: Total Acreage ~608. Some portions open as a Deer Lottery Area and some portions open to deer bowhunting

by special permit.

Access: Access to Centennial Watershed State Forest requires a permit from the Aquarion Water Company. Call (203) 452-3511

for information. Note: This map depicts an approximation of property boundaries. Please obey all postings. **Symbols**: Deer Lottery Area **Bowhunting ONLY Area** P Parking Area 500ft radius from a house P Redding Map# 82.5 1/10/2014 5,500 1,375 2,750 8,250 11.000 2012 Ortho NAIP



Deer Management Area - Page 6



Location: Redding, Weston and Easton

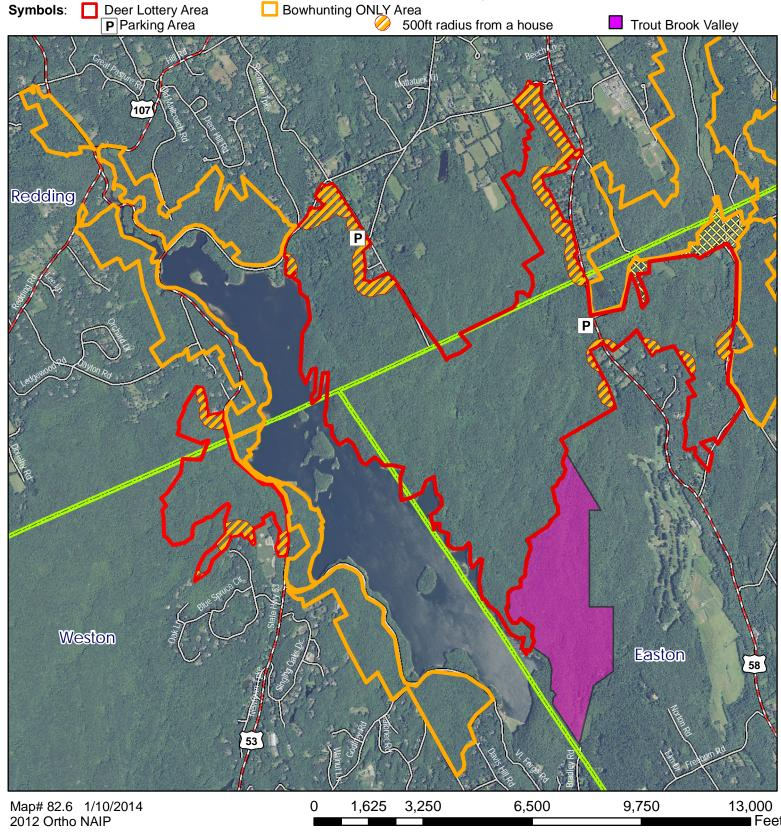
Description: Total Acreage ~3,233. Some portions open as a Deer Lottery Area and some portions open to deer bowhunting

by special permit.

Access: Access to Centennial Watershed State Forest requires a permit from the Aquarion Water Company. Call (203) 452-3511

for information.

Note: This map depicts an approximation of property boundaries. Please obey all postings.





Deer Management Area - Page 7



Location: Easton, Fairfield

Description: Total Acreage ~1,127. Some portions open as a Deer Lottery Area and some portions open to deer bowhunting

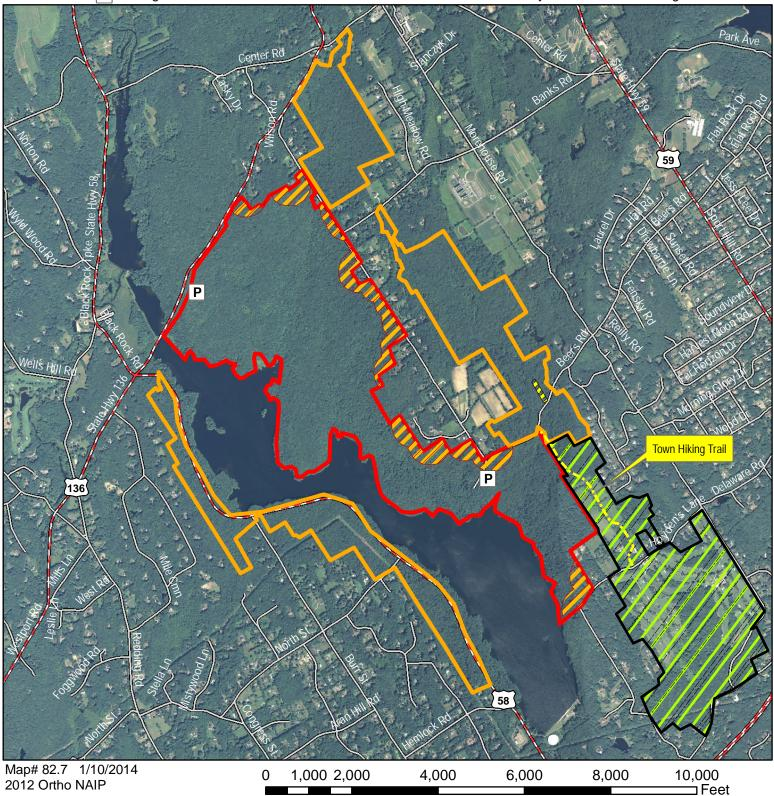
by special permit.

Access: Access to Centennial Watershed State Forest requires a permit from the Aquarion Water Company. Call (203) 452-3511

for information.

Note: This map depicts an approximation of property boundaries. Please obey all postings.

Symbols: Deer Lottery Area Bowhunting ONLY Area Town Open Space Area - No Hunting P Parking Area 500' boundary - No Firearms Hunting





Deer Management Area - Page 8

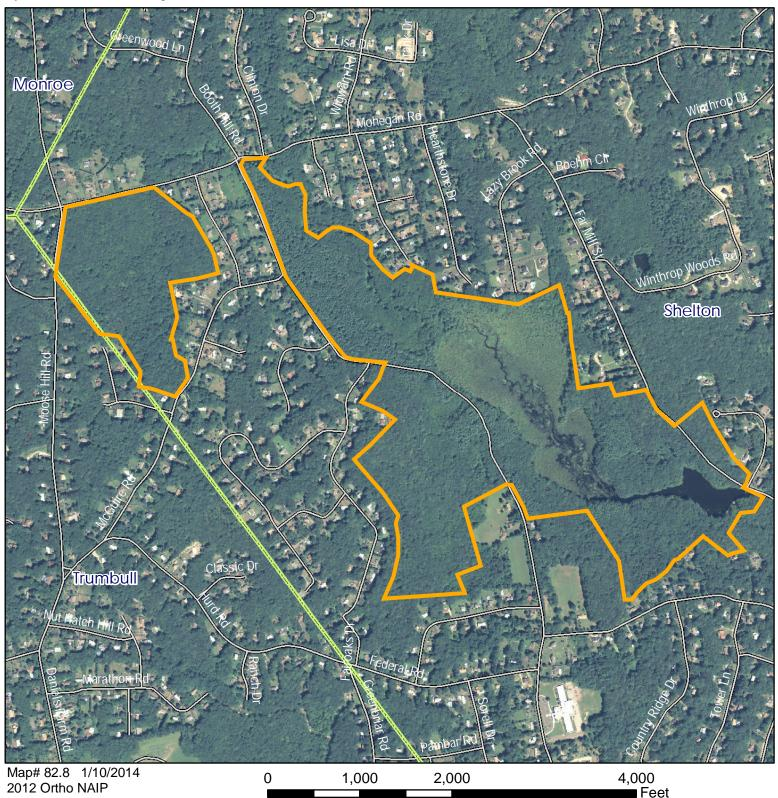


Location: Shelton

Description: Total Acreage 218. Open to deer bowhunting by special permit. **Access**: Access to Centennial Watershed State Forest requires a permit from the Aquarion Water Company. Call (203) 452-3511

for information.

Note: This map depicts an approximation of property boundaries. Please obey all postings.





Deer Management Area - Page 9



Location: Shelton

Description: Total Acreage 189. Open to deer bowhunting by special permit.

Access: Access to Centennial Watershed State Forest requires a permit from the Aquarion Water Company. Call (203) 452-3511

for information.

Note: This map depicts an approximation of property boundaries. Please obey all postings.

Symbols: Downunting Area

