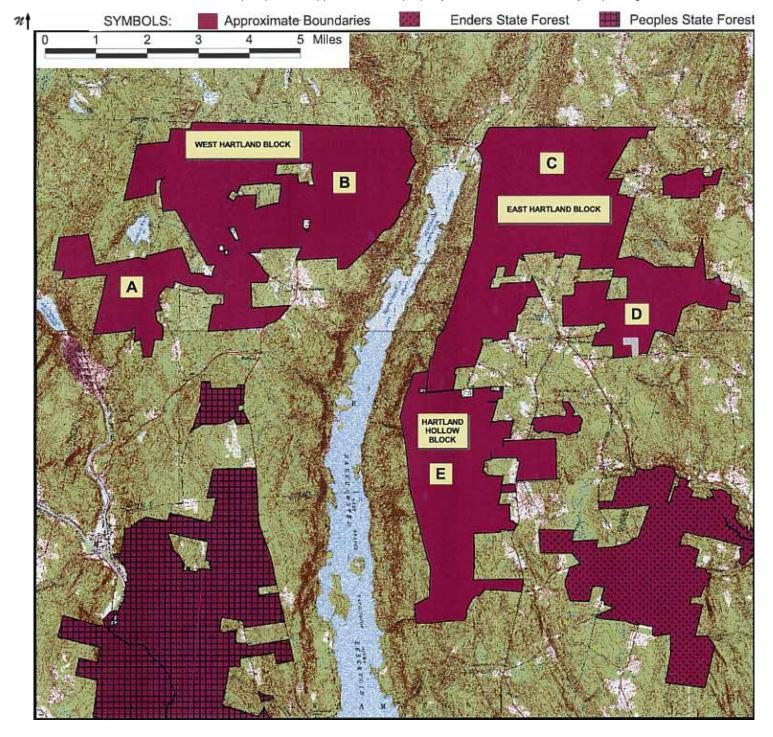


Overview - Map 1 of 6

Location: Hartland, etc.

Description:

Map Updated: 8/1/02





Parcel A - Map 2 of 6

Location: Colebrook, West Hartland, Tolland Center and West Granville Quadrangles

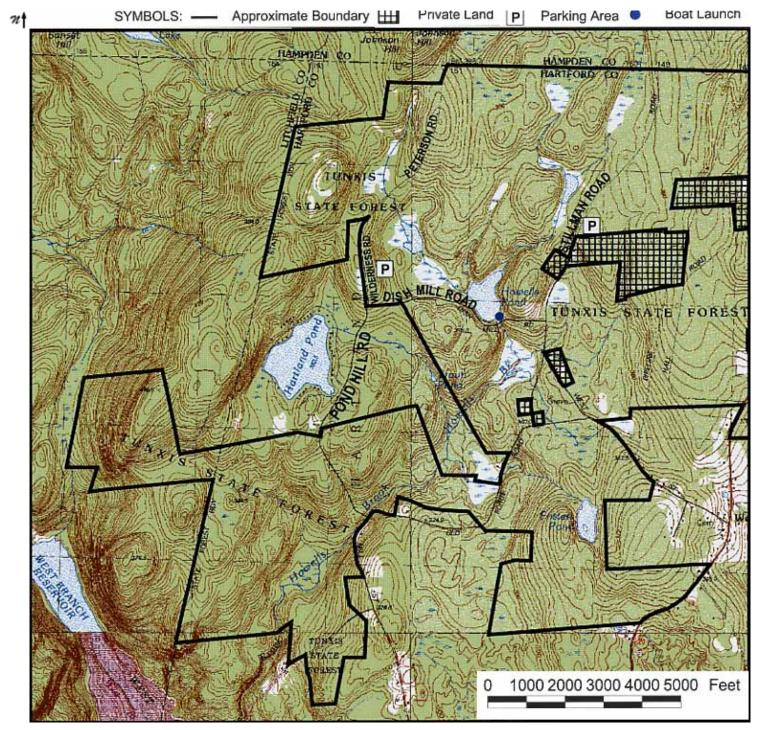
Description: West Hartland Block. 3,575 acres of mixed hardwood, softwood-hardwood and hemlock forests

with some swamps and open water

Access: Rt. 20 to West St. to Stillman Rd. to sign. Also Rt. 20 to West St. to Dish Mill Rd. to Wilderness Rd.

to sign

Map Updated: 9/1/01





Parcel B - Map 3 of 6

Location: Hartland; west Granville Quadrangles

Description: West Hartland Block. Mixed hardwood, softwood-hardwood and hemlock with some swamps

and open water.

Access: Rt. 20 to West St. to Stillman Rd. to parking sign

Map Updated: 8/1/02

Note: This map depicts an approximation of property boundaries. Please obey all postings.

Parking Area P Private Land Inholding n^{\dagger} SYMBOLS: Approximate Boundary TUNXIS FORES ALLS BROOK 1500 3000 4500 Feet

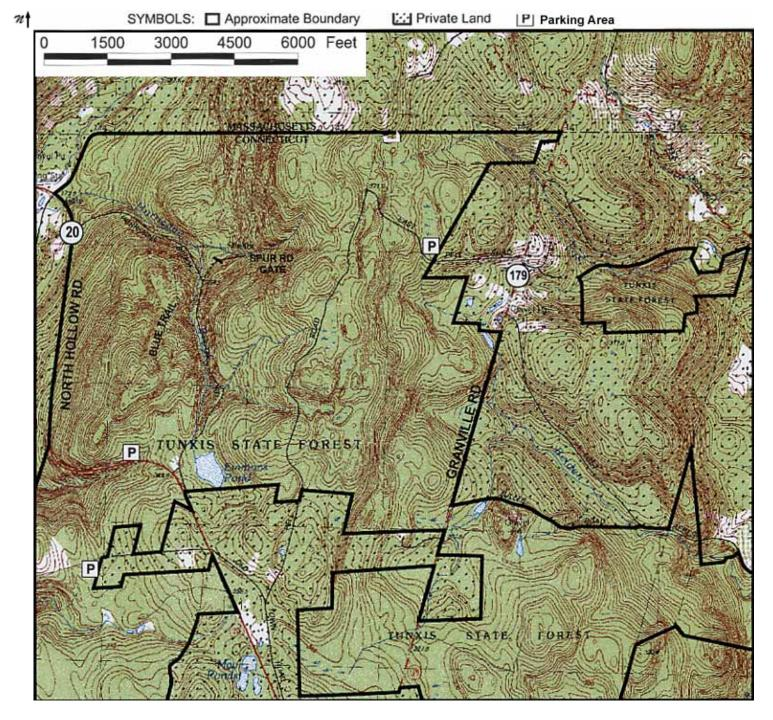


Parcel C - Map 4 of 6

Location: Hartland; West Granville and Southwick Quadrangles

Description: East Hartland Block. Approximately 3400 acres of mixed hardwood and hemlock forests. Steep upland terrain and wetlands common.

Map Updated: 9/1/01



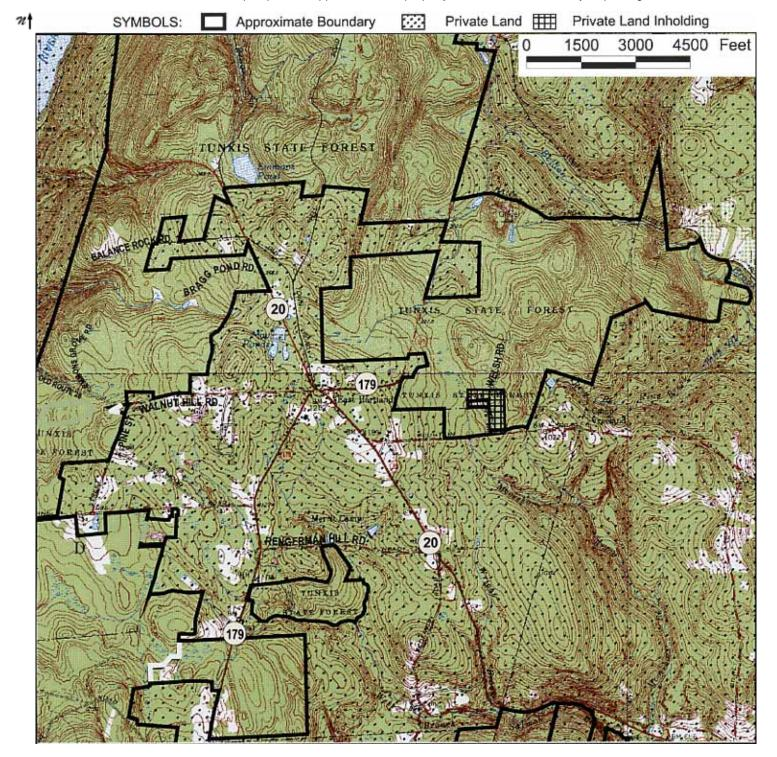


Parcel D - Map 5 of 6

Location: Hartland; West Granville, Southwick and New Hartford Quadrangles

Description: East Hartland and Hartland Hollow Block.

Map Updated: 8/1/02





Parcel E - Map 6 of 6

Location: Hartland; New Hartford Quadrangle

Description: Hartland Hollow Block. Mixed hardwood forest with extensive hemlock, white pine and mountain

laurel

Map Updated: 8/1/02

Note: This map depicts an approximation of property boundaries. Please obey all postings.

SYMBOLS: Approximate Boundary Private Land Private Land Inholding
Enders State Forest P Parking Area

