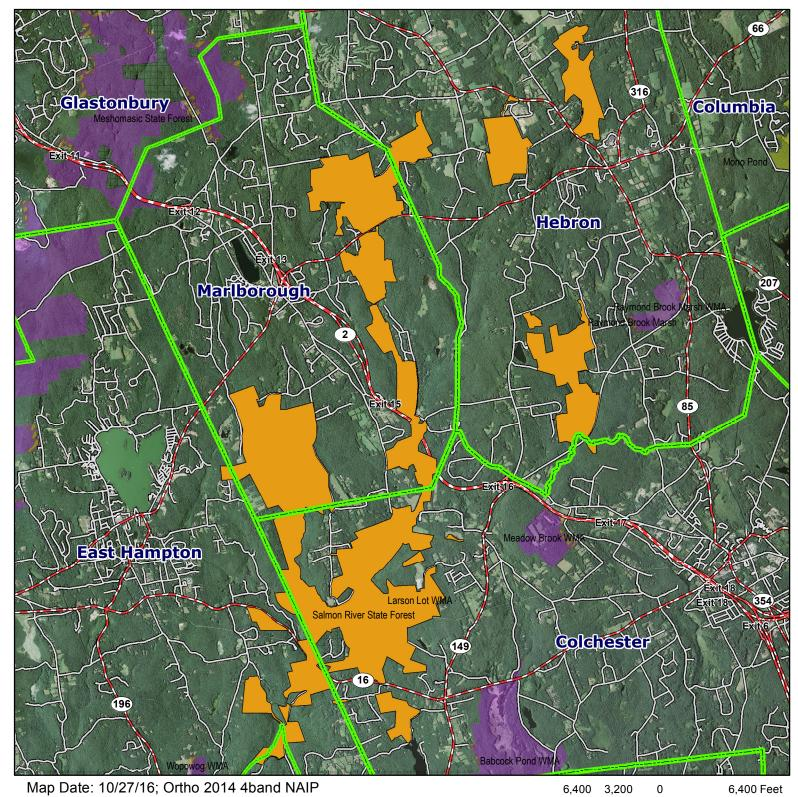


#### Salmon River State Forest Overview

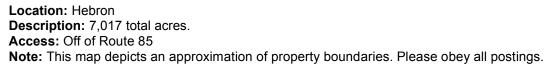
Location: Hebron, Marlborough, Colchester, East Hampton Description: 7,017 total acres. Note: This map depicts an approximation of property boundaries. Please obey all postings.

Symbols: Salmon River State Forest

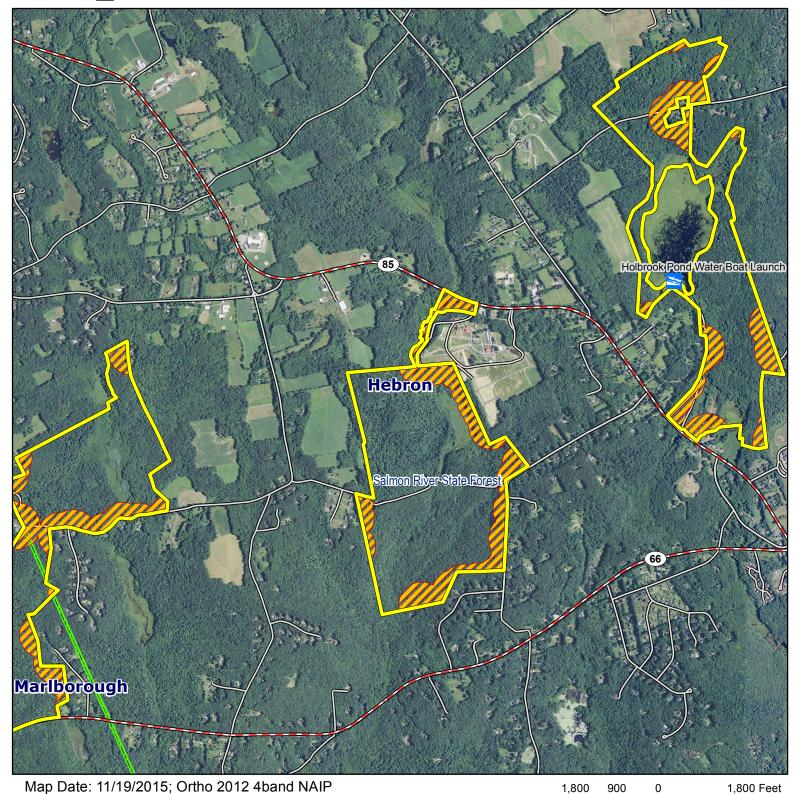




### Salmon River State Forest Hebron North



Symbols: Approximate Boundary 💋 500 foot buffer 🖽 Closed to Hunting

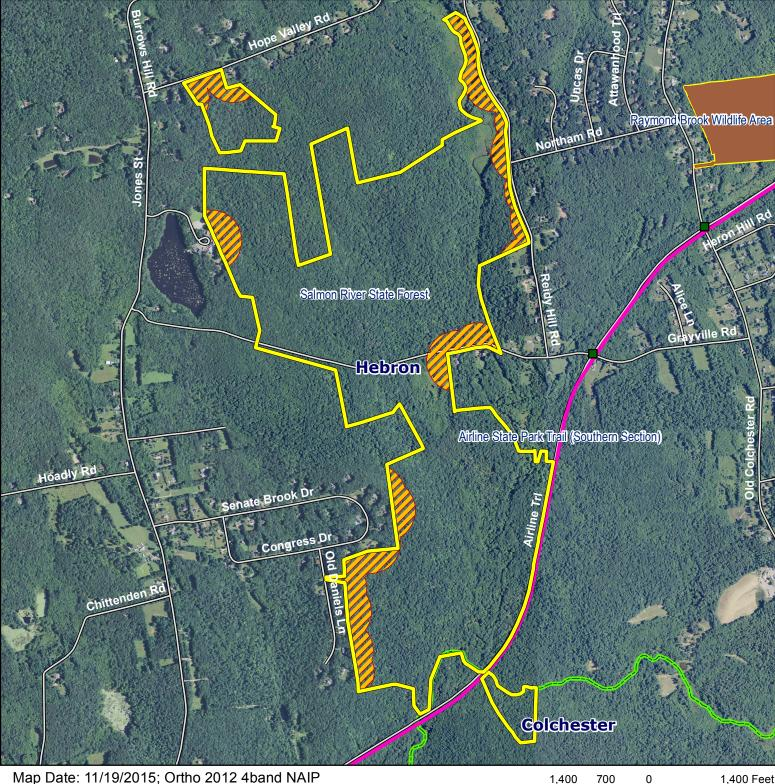




## **Salmon River State Forest Hebron South**

Location: Hebron, Colchester; Moodus and Colchester Quandrangles Description: 7,017 total acres. Access: Off of Reidy Hill and Grayville Road. Note: This map depicts an approximation of property boundaries. Please obey all postings.

Approximate Boundary 💋 500 foot buffer Symbols:



Map Date: 11/19/2015; Ortho 2012 4band NAIP

State of Connecticut - Department of Energy & Environmental Protection - 79 Elm St. - Hartford, CT 06106 - www.ct.gov/deep

700

0



# Salmon River State Forest Marlborough North



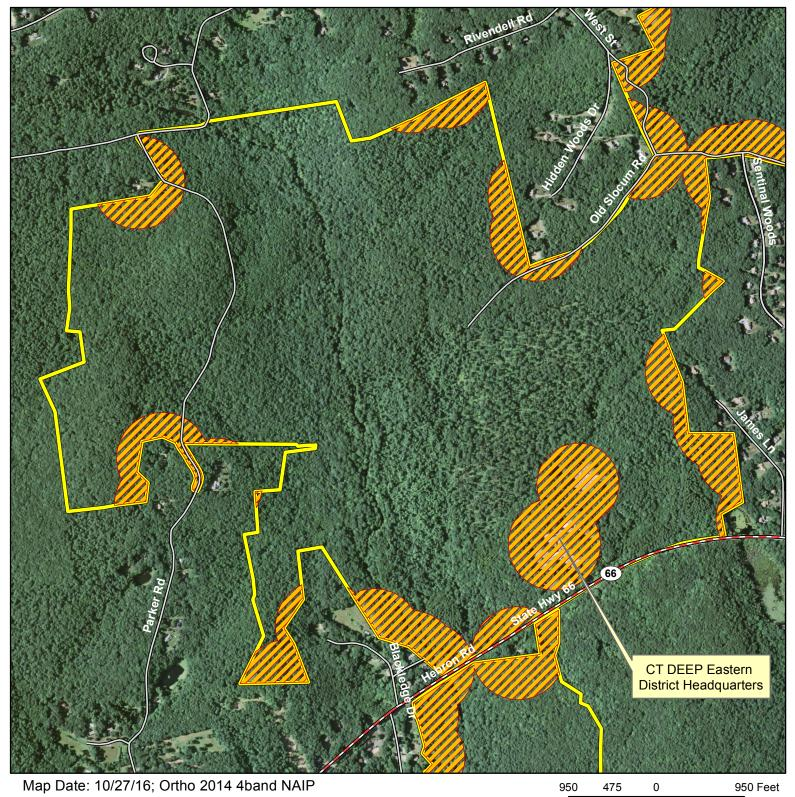
Location: Marlborough; Marlborough Quandrangles

Description: 7,017 total acres.

Access: Primary access off of Route 66

Note: This map depicts an approximation of property boundaries. Please obey all postings.

Symbols: 🔲 Approximate Boundary 💋 500 foot buffer

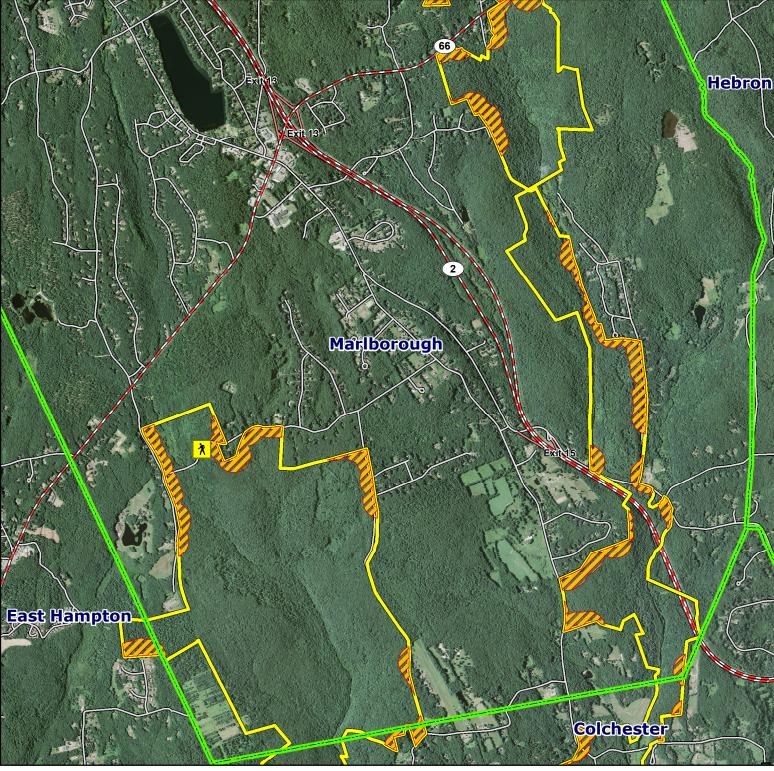




# Salmon River State Forest Marlborough South

Location: Marlborough; Marlborough and Moodus Quandrangles
Description: 7,017 total acres.
Access: Off of Flood Road and Ogden Lord Road.
Note: This map depicts an approximation of property boundaries. Please obey all postings.

Symbols: 🔲 Approximate Boundary 💋 500 foot buffer



Map Date: 10/27/2016; Ortho 2014 4band NAIP

State of Connecticut - Department of Energy & Environmental Protection - 79 Elm St. - Hartford, CT 06106 - www.ct.gov/deep

2,400 Feet

2,400

1.200



#### Salmon River State Forest East Hampton and Colchester North

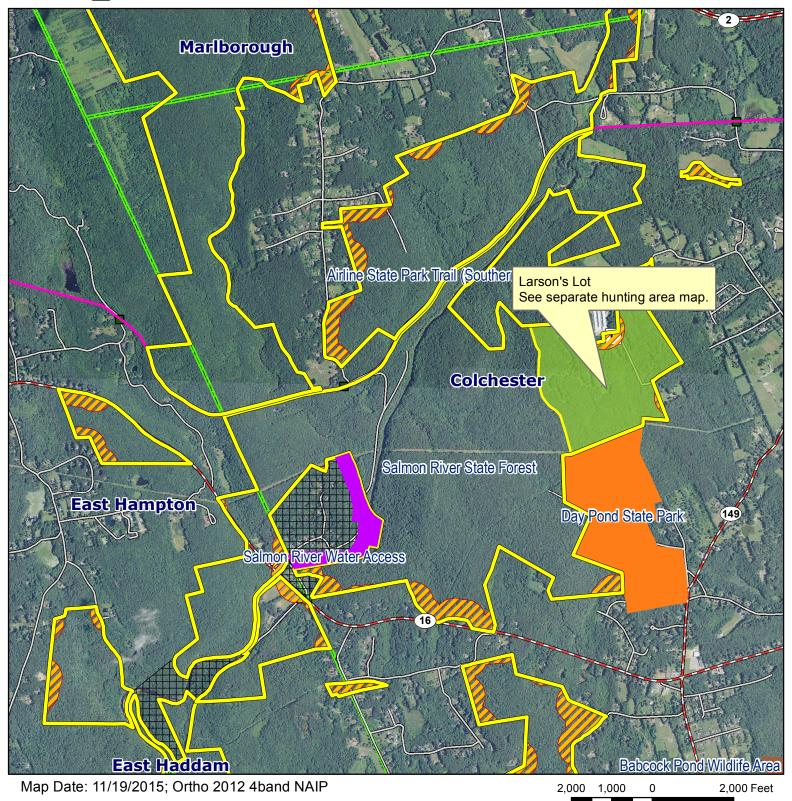
Location: Colchester, East Hampton; Moodus Quadrangle

Description: 7,017 total acres.

Access: Off of Route 149 to Shailor Hill Road, follow road to parking area for Larson's Lot.

**Note:** This map depicts an approximation of property boundaries. Please obey all postings. No hunting in Day Pond State Park.

Symbols: 🔲 Approximate Boundary 💋 500 foot buffer 🌐 Closed to Hunting





#### Salmon River State Forest East Hampton and Colchester South

**Location:** Colchester, East Hampton, East Haddam; Moodus Quadrangle **Description:** 7,017 total acres.

Access: Off of Route 16.

**Note:** This map depicts an approximation of property boundaries. Please obey all postings. No hunting in Day Pond State Park.

Symbols: 🔲 Approximate Boundary 💋 500 foot buffer 🖽 Closed to Hunting

