

Overview - Map 1 of 5

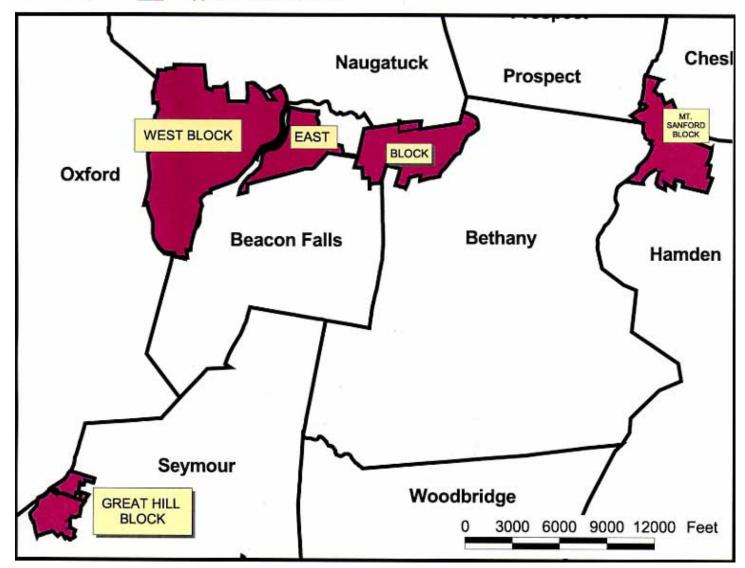
Location: Description:

Map Updated: 10/1/04

Note: This map depicts an approximation of property boundaries. Please obey all postings.

7 SYMBOLS:

Approximate Boundaries





West Block - Map 2 of 5



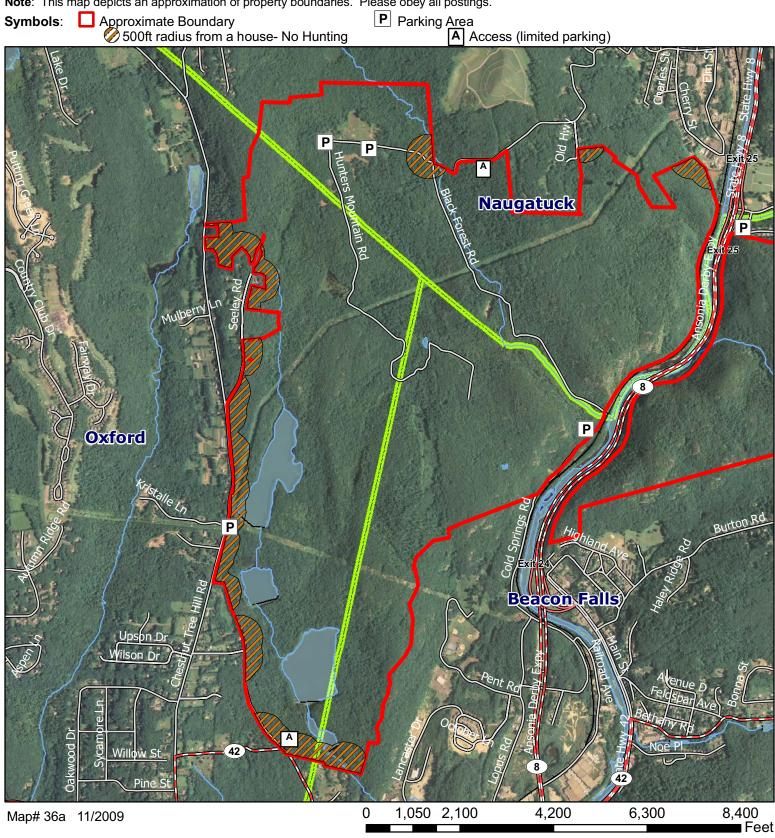
Location: Beacon Falls, Naugatuck, Oxford; Naugatuck Quadrangle

Description: Total Acreage 2225. Mixed hardwoods, pine plantations, laurel thickets, swampy areas.

Access: From Naugatuck - Cherry St. Ext. to Spencer St. to Lewis St. to Hunter Mountain Rd. From Beacon Falls - Old Route 8 travel west

over the iron bridge over Naugatuck River. Right at first stop sign. Right at next stop sign to Cold Spring Rd. Follow north.

Note: This map depicts an approximation of property boundaries. Please obey all postings.





East Block - Map 3 of 5

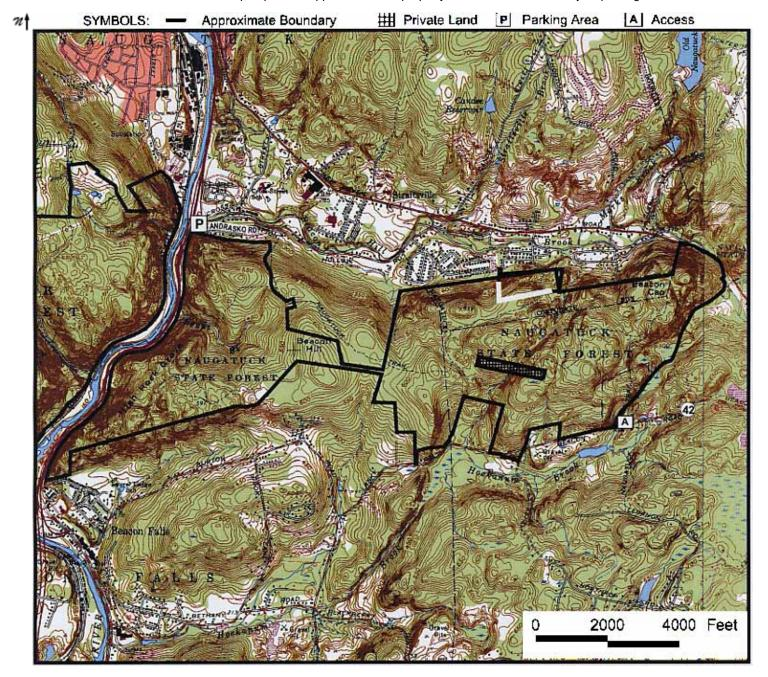
Location: Beacon Falls, Bethany; Naugatuck Quadrangle

Description: 1208 acres; Mixed hardwoods, pine plantations, laurel thickets, swampy areas.

Access: Parking off Andrasko Road and off Rt. 42 at Blue Trail Access.

Map Updated: 10/1/04

Note: This map depicts an approximation of property boundaries. Please obey all postings.





Mt. Sanford Block - Map 4 of 5



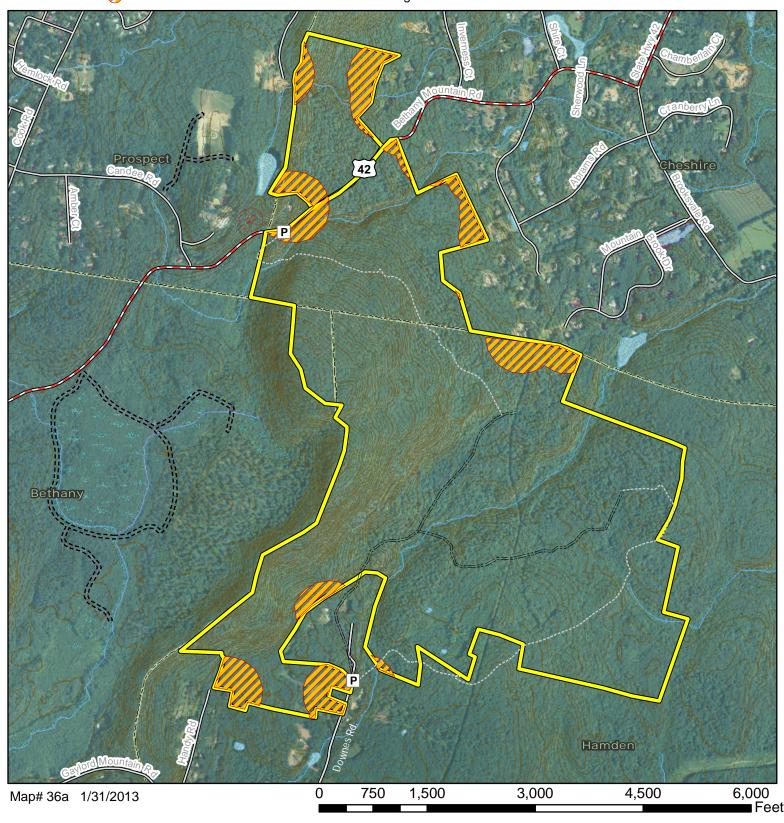
Location: Cheshire, Bethany, Hamden; Mount Carmel Quadrangle **Description**: Total Acreage 712. Mixed hardwoods.

Access: Gaylord Mountain Rd. to Downes Rd. - park in turn-around. Stay on the road or kiking trail. The YMCA Camp is private property.

Note: This map depicts an approximation of property boundaries. Please obey all postings.

Approximate Boundary P Parking Area

500ft radius from a house- No Firearms Hunting Trail





Great Hill Block - Map 5 of 5

Location: Seymour; Naugatuck Quadrangle

Description: Open for Bowhunting Only; 327 acres; mixed hardwoods. **Access:** Parking area on Route 188 or roadside access along Cemetery Rd.

Map Updated: 10/1/04

Note: This map depicts an approximation of property boundaries. Please obey all postings.

