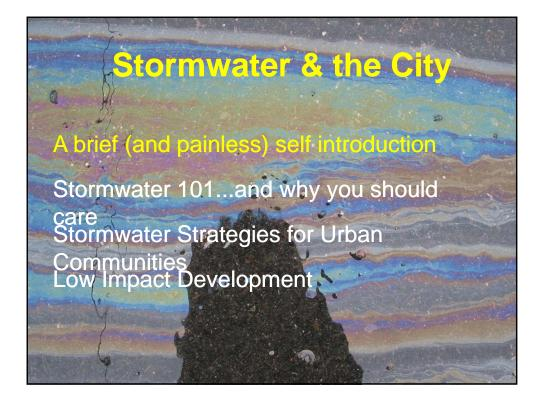


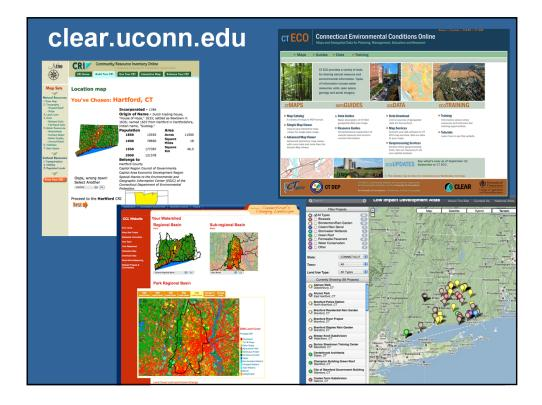
A brief (and painless) self introduction A brief (and painless) self introduction Stormwater 101...and why you should Care Stormwater Strategies for Urban Communities bow Impact Development

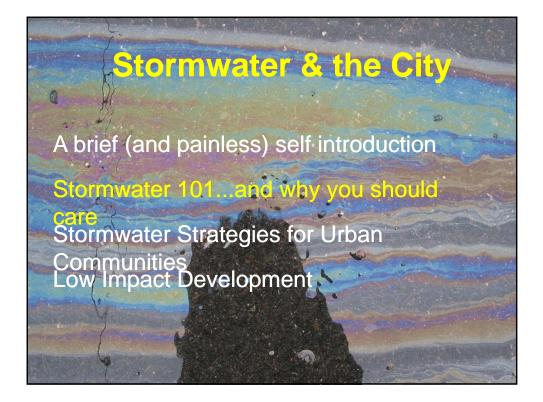


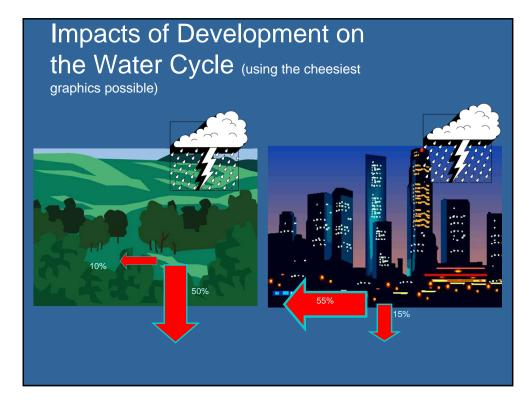


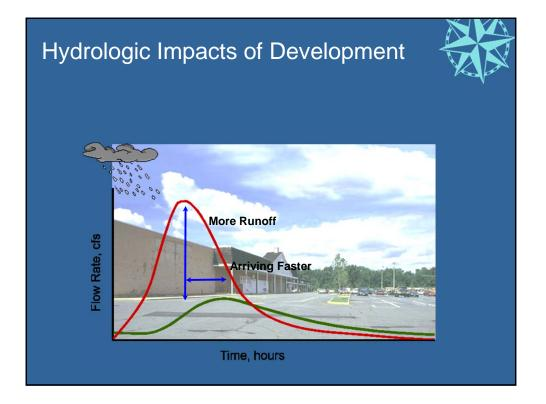












Water Quantity Impacts of Development



Water Quantity Impacts of Development



11

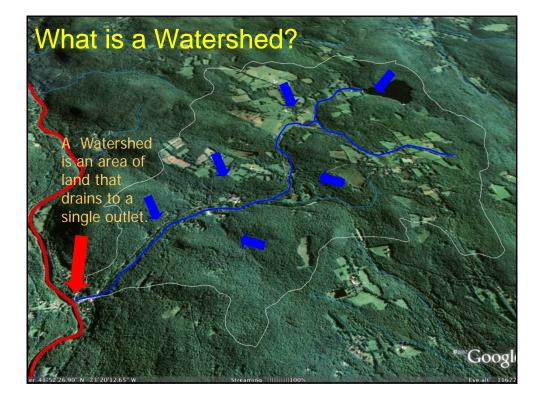
- Seattle 10.5 to 24.6 billion gallons
- American Rivers, 2002

Water Quality Impacts of Development

- Nutrients
- Pathogens
- Debris
- Toxic Contaminants
- Sediment
- Thermal Stress
- Etc., etc., etc.










7

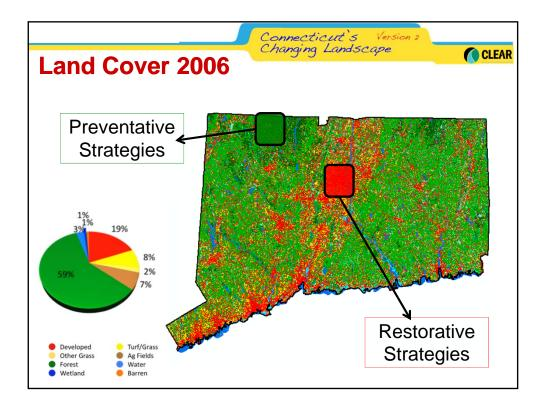






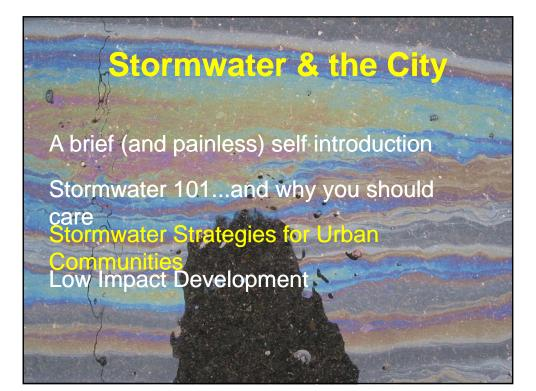
	purce Po	pliution	(Polluted Ru
for Threatened	robable Sources of Impairmee and Impaired Rivers and Stre eporting Year 2006	nts	the #1 Water Qu Problem in the U
Probable Source	Description of this table Probable Source Group	Miles Threatened or Impaired	^{oblem} in the
Source Unknown	Unknown	3	
Unspecified Urban Stormwater	Urban-Related Runoff/Stormwater	214	- <u> </u>
Municipal Point Source Discharges	Municipal Dishcarges/Sewage	132	
Sources Outside State Juristiction Or Borders	Other	107	
Industrial Point Source Discharge	Industrial	105	Part of the second s
Combined Sewer Overflows	Municipal Dishcarges/Sewage	80	
Landfills	Land Application/Waste Sites/Tanks	49	- Contraction of the second
Contaminated Sediments	Legacy/Historical Pollutants	49	Contraction of the second second
Sanitary Sewer Overflows (Collection System Failures)	Municipal Dishcarges/Sewage	47	-
Impacts From Hydrostructure Flow Regulation/Modification	Hydromodification	42	
Upstream Impoundments (E.G., PI-566 Nrcs Structures)	Hydromodification	41	
Channelization	Hydromodification	39	A REAL PROPERTY OF A REAL PROPER
Site Clearance (Land Development Or Redevelopment)	Construction	38	
Baseflow Depletion From Groundwater Withdrawals	Hydromodification	32	
Agriculture	Agriculture	29	-
Above Ground Storage Tank Leaks (Tank Farms)	Spills/Dumping	25	
Flow Alterations From Water Diversions	Hydromodification	24	
Golf Courses	Recreation And Tourism (Non-Boating)	22	
Dredge Mining	Resource Extraction	16	
Loss Of Riparian Habitat	Habitat Alterations (Not Directly Related To Hydromodification)	15	AS CONTRACTOR OF A
Animal Feeding Operations (Nps)	Agriculture	13	
Livestock (Grazing Or Feeding Operations)	Agriculture	10	* USEP
Waterfowl	Natural/Wildlife	9	







- 1. Reduce & disconnect stormwater pathways
- 2. Emphasize multifunctional green space
- 3. Maximize redevelopment opportunities
- 4. Rehabilitate trees & soils
- 5. Restore stream buffers





- 1. Reduce & disconnect stormwater pathways
- 2. Emphasize multifunctional spaces
- 3. Maximize redevelopment opportunities
- 4. Rehabilitate trees & soils
- 5. Restore stream buffers





- 1. Reduce & disconnect stormwater pathways
- 2. Emphasize multifunctional spaces
- 3. Maximize redevelopment opportunities
- 4. Rehabilitate trees & soils
- 5. Restore stream buffers

Compacted Soils

Lawn areas in suburban and urban settings and along road and driveway edges are almost sure to be compacted, reducing infiltration capacity







Urban trees as stormwater sponges



Restorative Strategies for Urban Communities

every week.



- 1. Reduce & disconnect stormwater pathways
- 2. Emphasize multifunctional spaces
- 3. Maximize redevelopment opportunities
- 4. Rehabilitate trees & soils
- 5. Restore stream buffers

Heritage Park Development Minneapolis, MN

Heritage Park redevelopment in Minneapolis was built on a 145acre site that formerly contained public housing developments. The emphasis is on stable, mixed-income affordable and sustainable urban neighborhood on the western edge of Minneapolis' downtown area.



Heritage Park Development Minneapolis, MN



Heritage Park Development Minneapolis, MN



Heritage Park Development Minneapolis, MN



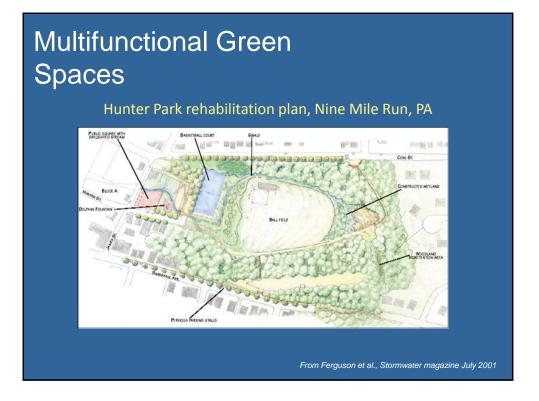


- 1. Reduce & disconnect stormwater pathways
- 2. Emphasize multifunctional spaces
- 3. Maximize redevelopment opportunities
- 4. Rehabilitate trees & soils
- 5. Restore stream buffers

Multifunctional Gray Spaces

Porous asphalt school playground, West Philadelphia, PA

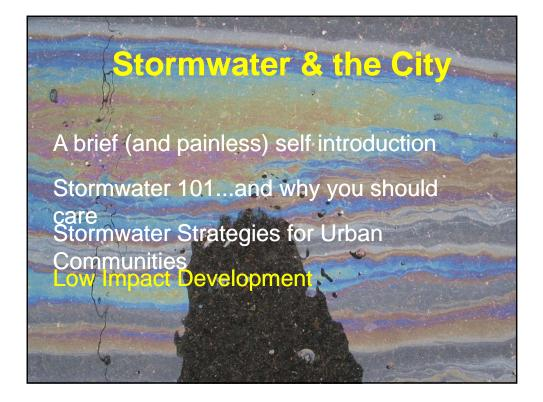






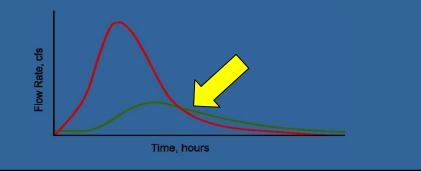
Reduce & disconnect stormwater pathways

- 2. Emphasize multifunctional green space
- 3. Maximize redevelopment opportunities
- 4. Rehabilitate trees & soils
- 5. Restore stream buffers

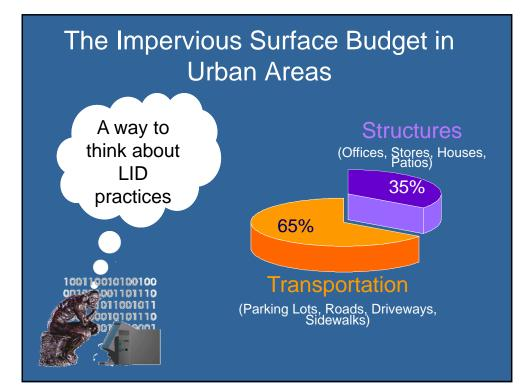


Low Impact Development

A site design strategy intended to maintain or replicate a site's natural hydrology through the use of small-scale controls integrated throughout the site to manage runoff as close to its source as possible










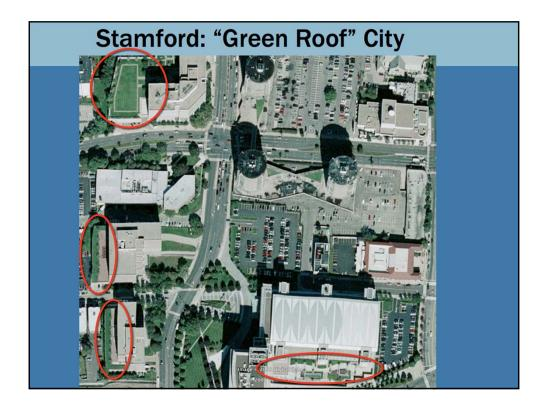
Intensive Green Roofs



Intensive Green Roofs in CT








Extensive Green Roofs




Extensive Green Roofs in CT









Disconnecting Roof Runoff



Disconnecting roof runoff downspouts: stormwater planters



Harvesting water: cisterns

Underground cisterns at EPA HQ, Washington DC



- Six 1,000-gallon cisterns each measuring 6 feet in diameter.
- EPA West building irrigation requirements: 7,500 gallons per week during summer months.

Cisterns in CT

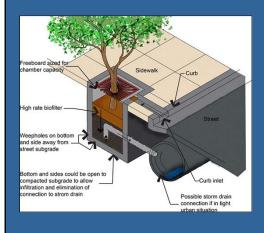
Sculpture Building, Yale has a 5,000 gallon cistern that collects excess runoff from roof and grounds, and is used for toilet flushing







Tight urban spaces: tree box filters






Parking Lot Runoff



Alternatives to Traditional Pavement





Pervious parking: grass & gravel paving



Pervious parking: grass & gravel paving

West Farms Mall, 2005







Porous parking with traditional pavement in travel lanes



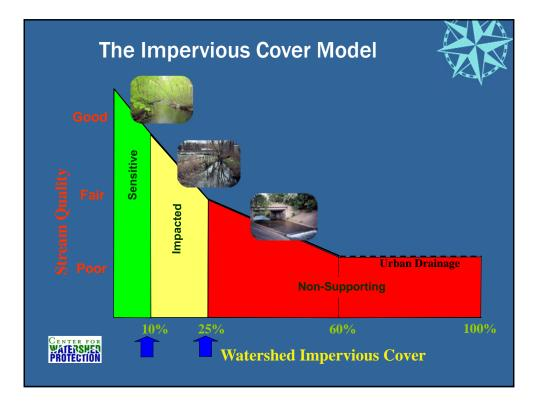




Rain Gardens (Finally!)



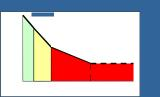




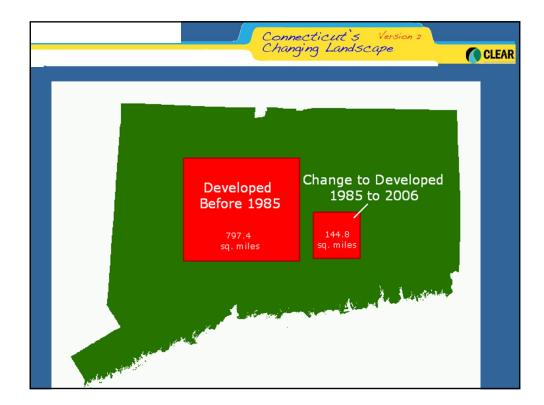
The Strength of the Evidence

More than 200 studies have been done on the relationship between IC and stream quality:

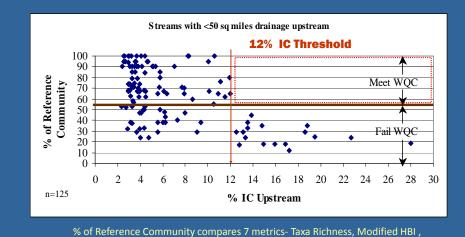
- Geomorphic (stream form) indicators
- Hydrologic Indicators
- Stream Habitat Indicators
- Water Quality Indicators
- Aquatic Diversity Indicators



CENTER FOR WATERSHED PROTECTION







Scraper/Filterer, EPT/Chironomidae, % Dominant Taxa, EPT Index, Community Loss

