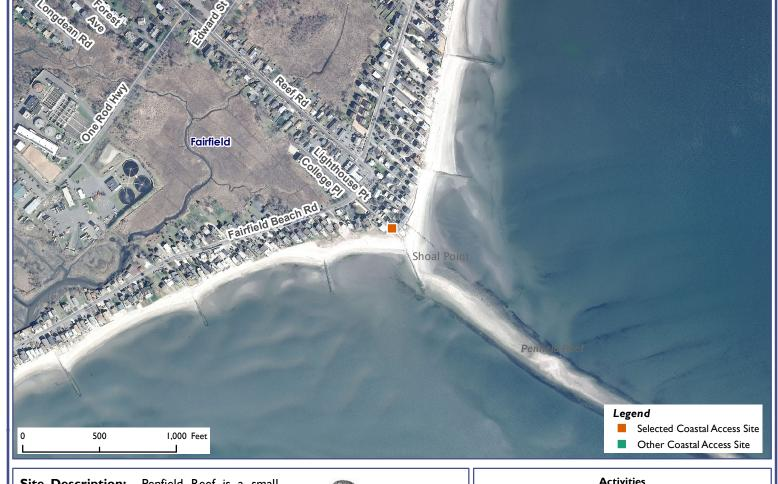
## **Connecticut Coastal Access Guide**

Penfield Reef

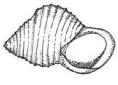
Fairfield Beach Road Fairfield, CT 6430



**Site Description:** Penfield Reef is a small parcel that provides public access to a jetty through a sandy beach for limited passive recreational opportunities, and is accessed via an easement through a private driveway.Visitors can fish and observe wildlife at Penfield Reef. Since there is no parking on-site, visitors should park at nearby Veterans Park on Reef Road.







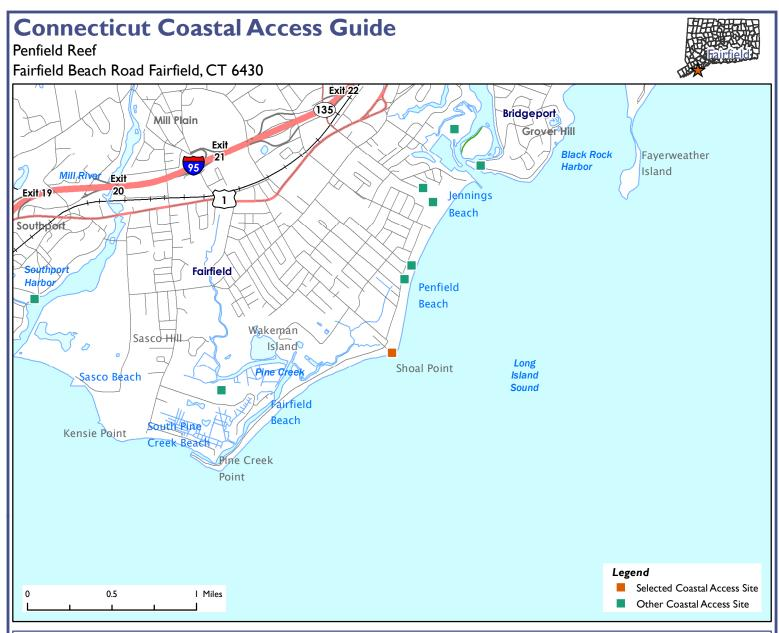
|                       | Activities           |                     |     |     |                                |     |  |
|-----------------------|----------------------|---------------------|-----|-----|--------------------------------|-----|--|
|                       | n                    | Bird & Wildlife     | Yes | åe. | Supervised Swimming            | No  |  |
|                       |                      | Crabbing            | No  | ae. | Unsupervised Swimming          | No  |  |
|                       | -                    | Fishing             | Yes |     | SCUBA Diving                   | No  |  |
|                       | $\heartsuit$         | Shellfishing        | No  | 軿   | Historic/Cultural Interest     | Yes |  |
|                       | *                    | Trails              | No  | ¥   | Waterfowl Hunting              | No  |  |
|                       | 7                    | Walkways            | No  |     |                                |     |  |
|                       | Facilities           |                     |     |     |                                |     |  |
|                       | ttt.                 | Access Pier         | No  | Ġ.  | Handicapped Access             | No  |  |
|                       | ۵.                   | Boat Launch Ramp    | No  | ¥   | Nature Center/Museum           | No  |  |
|                       | ♣                    | Car-top Boat Access | No  | ₽   | Picnic Area                    | No  |  |
|                       | Δ                    | Camping             | No  | æ   | RV Camping                     | No  |  |
|                       | 0                    | Food Concession     | No  | ŧŧ  | Sanitary Facilities (Seasonal) | No  |  |
| Environmental Setting |                      |                     |     |     |                                |     |  |
|                       | 200                  | Bluff, Escarpment   | No  |     | On Long Island Sound           | Yes |  |
|                       | Ֆ                    | Harbor Setting      | No  | 2   | Rocky Shore                    | Yes |  |
|                       | ***                  | Intertidal Flat     | Yes | 2   | Sandy Beach                    | No  |  |
|                       | <b>@</b>             | Island              | No  | Ľ   | Tidal River                    | No  |  |
|                       | 뇬                    | Tidal Wetland       | No  | L   | Lighthouse                     | No  |  |
|                       | Parking: Parking Lot |                     |     |     | Fee: No                        |     |  |



CONNECTICUT DEPARTMENT OF ENERGY & ENVIRONMENTAL PROTECTION 79 ELM STREET HARTFORD, CT 06106-5127

**EXPLORE CONNECTICUT'S SHORE** 





Latitude: 41.128104 Longitude: -73.243059

## **Directions:**

From the East: Take I-95 South to Exit 22. Turn left onto Route I35/North Benson Road and proceed .2 miles. Then, turn right onto U.S. Route I/Post Road and continue .2 miles. Next, turn left onto Beach Road and follow .8 miles. Take a right onto Fairfield Beach Road and continue .7 miles to its intersection with Reef Road. Turn right onto Reef Road, and proceed approximately .2 miles to the entrance to Veterans Park. The park should be used only for parking. To continue to the site, walk to the left (southward) when exiting Veterans Park onto Reef Road and follow to the end (about .3 miles). Next, turn right onto Fairfield Beach Road. Entrance is almost to the immediate left directly across the street from College Place. The easement/driveway has/had a street sign that identifies the site as "Lighthouse Point."

From the West: Take I-95 North to Exit 21. Turn right onto Mill Plain Road and proceed .2 miles. Next, turn left onto Route I/Post Road and continue .3 miles. Take a right onto Reef Road and follow approximately .8 miles. The entrance to Veterans Park will be on the left. The park should be used only for parking. To continue to the site, walk to the left (southward) when exiting Veterans Park onto Reef Road and follow to the end (about .3 miles). Next, turn right onto Fairfield Beach Road. Entrance is almost to the immediate left directly across the street from College Place. The easement/driveway has/had a street sign that identifies the site as "Lighthouse Point."



Additional Site Information: Town of Fairfield 75 Mill Plain Road Fairfield, CT 06824 http://www.fairfieldct.org/

General Questions or Comments: Land and Water Resources Division Phone: (860) 424-3034 Email: coastal.access@ct.gov www.ct.gov/deep



CONNECTICUT DEPARTMENT OF ENERGY & ENVIRONMENTAL PROTECTION 79 ELM STREET HARTFORD, CT 06106-5127

**EXPLORE CONNECTICUT'S SHORE** 

