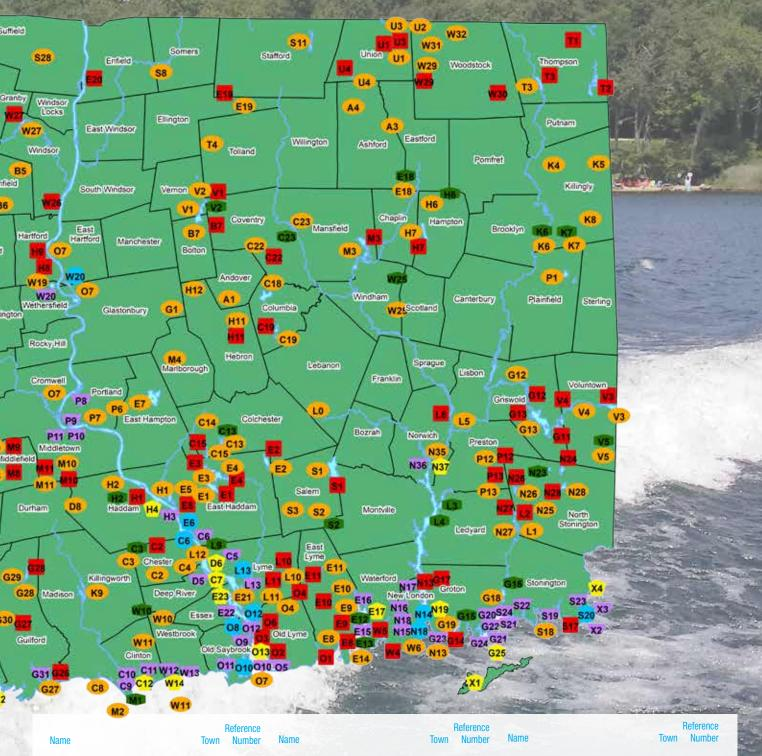
The map with local ordinances, state boat launches, pumpout facilities, and Boating Infrastructure Grant funded transient facilities is back again. New this year is an alphabetical list of state boat launches located on Connecticut lakes, ponds, and rivers listed by the waterbody name. If you're exploring a familiar waterbody or starting a new adventure, be sure to have the proper safety equipment by checking the list on page 32 or requesting a Vessel Safety Check by boating staff (see page 17 for additional information).

| J | | Reference | , | J | Reference | | , | Reference |
|------------------------------|--------------------|-----------|---|------------------|------------|----------------------------|---------------------|-----------|
| Name | Town | Number | Name | Town | Number | Name | Town | Number |
| Amos Lake | Preston | P12 | Dog Pond | Goshen | G2 | Lake Zoar | Southbury | S9 |
| Anderson Pond | North Stonington | N23 | Dooley Pond | Middletown | M11 | Lantern Hill | Ledyard | L2 |
| Avery Pond | Preston | P13 | Eagleville Lake | Coventry | C23 | Leonard Pond | Kent | К3 |
| Babcock Pond | Colchester | C13 | East River | Guilford | G26 | Lieutenant River | Old Lyme | 03 |
| Baldwin Bridge | Old Saybrook | 06 | Four Mile River | Old Lyme | 01 | Lighthouse Point | New Haven | N7 |
| Ball Pond | New Fairfield | N4 | Gardner Lake | Salem | S1 | Little Pond | Thompson | T1 |
| Bantam Lake | Morris | M19 | Glasgo Pond | Griswold | G11 | Long Pond | North Stonington | N27 |
| Barn Island | Stonington | S17 | Gorton Pond | East Lyme | E9 | Mamanasco Lake | Ridgefield | R2 |
| Bashan Lake | East Haddam | E1 | Grand Street | East Lyme | E13 | Mansfield Hollow Lake | Mansfield | M3 |
| Batterson Park Pond | New Britain | N2 | Great Island | Old Lyme | 02 | Mashapaug Lake | Union | U3 |
| Bayberry Lane | Groton | G14 | Green Falls Reservoir | Voluntown | V5 | Messerschmidt Pond | Westbrook | W10 |
| Beach Pond | Voluntown | V3 | Guilford Town Marina | Guilford | G27 | Mohawk Pond | Cornwall | C21 |
| Beachdale Pond | Voluntown | V4 | Haddam Meadows | Haddam | H1 | Mono Pond | Columbia | C19 |
| Beaver Brook Pond (Bibbins P | Pond) Windham | W25 | Hadlyme Ferry | Lyme | L9 | Moodus Reservoir, Lower | East Haddam | E3 |
| Beseck Lake | Middlefield | M8 | Halls Pond | Eastford | E18 | Moodus Reservoir, Upper | East Haddam | E4 |
| Bigelow Pond | Union | U1 | Hammonasset Beach | Madison | M1 | Morey Pond | Union | U4 |
| Billings Lake | North Stonington | N24 | Hampton Reservoir | Hampton | H6 | Mount Tom Pond | Litchfield | L8 |
| Bissell Bridge | Windsor | W26 | Hatch Pond | Kent | K1 | Mudge Pond (Silver Lake) | Sharon | S6 |
| Black Pond | Middlefield | M9 | Higganum Reservoir | Haddam | H2 | Mystic River | Groton | G16 |
| Black Pond | Woodstock | W29 | Highland Lake | Winchester | W21 | Newfield Ave | Bridgeport | B14 |
| Bluff Point | Groton | G15 | Holebrook Pond | Hebron | H11 | Niantic River | Waterford | W5 |
| Bolton Lake, Lower | Bolton | B7 | Hop Brook Lake | Middlebury | M6 | North Farms Reservoir | Wallingford | W1 |
| Bolton Lake, Middle | Vernon | V1 | Hopeville Pond | Griswold | G12 | Norwich Pond | Lyme | L10 |
| Bolton Lake, Upper | Vernon | V2 | Horse Pond | Salem | S2 | Pachaug Pond | Griswold | G13 |
| Branford River | Branford | B8 | Housatonic River | Milford | M12 | Park Pond | Winchester | W22 |
| Brewster Street | Bridgeport | B13 | Howells Pond | Hartland | H10 | Pattaconk Lake | Chester | C3 |
| Burr Pond | Torrington | T5 | KE Streeter | Groton | G17 | Pattagansett Lake | East Lyme | E10 |
| Candlewood Lake (Lattins Cov | ve) Danbury | D1 | Kings Island | Enfield | E20 | Pickerel Lake | Colchester | C15 |
| Candlewood Lake (Squantz Co | ove) New Fairfield | N5 | Lake Hayward (Shaw Lake) | East Haddam | E2 | Pierrepont Lake | Ridgefield | R3 |
| Cedar Lake | Chester | C2 | Lake Housatonic | Shelton | S 7 | Pine Acres Lake | Hampton | H7 |
| Charter Oak Landing | Hartford | Н8 | Lake Kenosia | Danbury | D2 | Plymouth Reservoir | Plymouth | P5 |
| Cini Memorial Park | East Lyme | E12 | Lake Lillinonah (Pond Brook) | Newtown | N1 | Poquetanuck Cove | Ledyard | L3 |
| Colebrook River Lake | Colebrook | C16 | Lake Lillinonah (Steel Bridge) | Bridgewater | B20 | Powers Lake | East Lyme | E11 |
| Coventry Lake (Wangumbaug |) Coventry | C22 | Lake McDonough | Barkhamsted | B1 | Quaddick Reservoir | Thompson | T2 |
| Crystal Lake | Ellington | E19 | Lake of Isles | North Stonington | N26 | Quinebaug Pond (Wauregan R | eservoir) Killingly | K6 |
| Crystal Lake | Middletown | M10 | Lake Waramaug | Kent | K2 | Quonnipaug Lake | Guilford | G28 |
| Dock Road | Waterford | W4 | Lake Waramaug | Washington | W3 | Rainbow Reservoir | Windsor | W27 |
| Dodge Pond | East Lyme | E8 | Lake Wintergreen | Hamden | H5 | Riverside Park | Hartford | Н9 |
| | | | | | | | | |

LOCAL REGULATIONS, BOAT LAUNCHES & PUMPOUT INFORMATION North Canaan Hartland Norfolk Salisbury G5 Colebrook N21 Granby Canaan W24 East Winchester W2 Barkhamsted **S6** W23 C20 B2 Goshen Simsbury Sharon **T5** Canton Comwall New Hartford T6 Torrington Bloom 1 C21 Avon West Burlington Harwinton Litchfield Warren Kent Farmington W3 L8 K2 Bristol Morns P4 P2 Plainville New Britain Thomasto **Plymouth** Washington W7 , Bethlehem S10 Watertown Berlin New Milford Wolcott Southington W28 Pumpout W8 N20 Fixed Woodbury Waterbury Roxbury Facility Sherman M7 Menden Middlebury Bridgewater Cheshire M6 M5 N5 Trailered C1 Prospect N6 Launch W1 New Fairfield B21 Brookfield N1 Facilities for Wallingford Transient Beacon Falls **Boaters** Oxford Bethany W2 Danbury Hamden Pumpout D2 Bethel North Branford North Haven Boat Woodbridge Ansonia H5) Monroe. D7 Car Top / R2 R3 Derby New Haven N12 East Haven Carry-In R4 Redding Access Shelton Ridgefield **B9** West Haven Orange Laws, **B10** Easton Trumbull Regulations, B8 Ordinances Milford Weston M15M17 Wilton Bridgeport M16M18 S26 S25 Fairfield New/ Canaan B19 S27 Westport **B**18 N3 Stamford N30 N32 N31 W16 N33N34 N29 Greenwich S13 D4 G6 G10



| | | Reference | | | Reference | | | Reference |
|-----------------|-------------|-----------|-----------------------|---------------|-----------|----------------------|------------------|-----------|
| Name | Town | Number | Name | Town | Number | Name | Town | Number |
| Rogers Lake | Old Lyme | 04 | Squantz Pond | New Fairfield | N6 | West Hill Pond | Barkhamsted | B2 |
| Roseland Lake | Woodstock | W30 | Stillwater Pond | Torrington | T6 | West Side Pond | Goshen | G4 |
| Ross Pond | Killingly | K7 | Stoddard Hill | Ledyard | L4 | West Thompson Lake | Thompson | T3 |
| Salmon River | East Haddam | E5 | Thames River | New London | N13 | Winchester Lake | Winchester | W23 |
| Saugatuck River | Westport | W15 | Twin Lakes | Salisbury | S4 | Witek Park Reservoir | Derby | D7 |
| Seaside Park | Bridgeport | B15 | Tyler Pond | Goshen | G3 | Wononscopomuc Lake | Salisbury | S5 |
| Shetucket River | Lisbon | L6 | Uncas Pond (Hog Pond) | Lyme | L11 | Wood Creek Pond | Norfolk | N22 |
| Silver Lake | Berlin | В3 | West Branch Reservoir | Colebrook | C17 | Wyassup Lake | North Stonington | N28 |
| | | | | | | | | |

egulations are in force throughout the year, unless otherwise noted. Regulatory markers may be placed seasonally by the DEEP and private parties as a reminder, however the regulations are in effect regardless. The following pages contain state regulations, laws and local ordinances affecting boating.

Operate your vessel in a manner so as not to interfere with any other vessels, structures or people. Always have due regard for conditions and circumstances such as weather, current, visibility, water depth, width of channel, proximity to shore, water hazards, vessel traffic and water use.

Prohibited Activities at Boat Launches

Sec. 26-16-1 of the Regulations of Connecticut State Agencies:

At any boating access area which is under the control of the Department of Energy & Environmental Protection and is intended to provide public access, or parking related to such access to streams, lakes, ponds or tidal waters, including Long Island Sound, the following regulations shall apply:

- a. No person shall discard any fish or portion thereof.
- b. No person shall dispose of any litter, as defined in Section 22a-248 of the Connecticut General Statutes, except into a receptacle provided for such purpose, and no person shall dispose at such facility of any litter not generated at such access area.
- c. No person shall wash or clean any vehicle except a boat trailer. A vessel or boat trailer may be cleaned only with plain water. No person shall use any detergent or chemical agent to clean a vessel or boat trailer.
- d. No person shall park a vehicle except in an area designated by the Commissioner for parking.
 - e. No person shall kindle a fire.
 - f. No person shall engage in camping.
 - g. No person shall engage in disorderly conduct.
- h. No person shall damage any building, equipment, poster or vegetation.
- i. No person shall use any such facility for purposes other than:
 - 1. fishing, where permitted:
- 2. parking where permitted for the purpose of fishing, boating, hunting, or observing wildlife;
 - 3. launching of boats or:
- 4. the observation of wildlife from constructed observation decks.
- j. No person shall use any such facility for any purpose when it is posted closed by the Commissioner.
- k. No person shall tie up, moor or anchor a vessel in a manner that may obstruct or interfere with the launching of any other vessel except when actively launching or retrieving a vessel.
- I. No person shall leave any vessel unattended in the water or on land, or tied to any state dock or pier.

- m. No person shall moor or anchor a vessel or leave a vessel on land at any such facility.
- n. No person shall engage in any commercial activity at such facility unless so authorized by the DEEP.
- o. No person shall erect or post any notice or sign unless authorized in writing by the Commissioner.
- p. No person shall consume any alcoholic liquor. "Alcoholic liquor," as used in this subsection, shall have the same definition as in section 30-1 of the Connecticut General Statutes.
- q. No person shall engage in sport fishing from the courtesy docks or from the ramp surface when said sport fishing interferes with boating activities. "Courtesy docks" means, in this subsection, floating or non-floating platforms that are located adjacent to a launch ramp for use by boaters to facilitate the loading or unloading of boats.
- r. No person shall engage in bathing, swimming, snorkeling or SCUBA diving.
- s. Dogs must be on a leash no longer than seven feet and under the control of their owner or keeper. The person responsible for the dog must hold the leash at all times. The provisions of this subsection shall not apply to the proper use of dogs while in the act of hunting, however, all dogs may be prohibited on any area or during any time period when so posted by the Department.

Facilities for Transient Boaters

information.

Finding a place to dock for up to 15 days/nights in coastal Connecticut has gotten easier! The Department of Energy & Environmental Protection (DEEP), through US Fish and Wildlife Service's Boating Infrastructure Grant (BIG) Program, is providing grants to municipalities and private facility owners for transient tie-up opportunities for recreational boats 26 feet and larger. Congress created this program recognizing that infrastructure for large boats was not being addressed with funds generated by Federal excise tax on fishing equipment, trolling motors, import duties on boats and motorboat fuels. The tax from motorboat fuels is a significant portion of the funds collected under the Sport Fish Restoration and Boating Trust Fund and is now available to transient boaters under this user pay-user benefit program. Ten projects are complete and can be found on the map on pages 34 and 35 of this guide and in the list of facilities showing the icon for "Facilities for Transient Boaters" or FTB. More information on each facility can be viewed on DEEP's interactive BIG Facility Map at www.ct.gov/deep/transientboaterfacilities. Zoom in to each site location and open the pop-up screen by clicking on the red star. To obtain more information, enlarge the screen for photographs and amenities offered. One project is in the construction phase. Contact Kate Brown at 860-447-4340 or e-mail: kate.brown@ct.gov for program

Local Regulations and Public Boat Launches

- Floating docks, where provided, will be installed no later than April 15 and the removal process will begin no earlier than November 15, weather conditions and water levels permitting.
- Unless otherwise noted, the boat launches are open 24 hours a day, seven days a week. Boat launch photos and additional information is available at www.ct.gov/deep/boatlaunches
- When a state boat launch parking lot is full, the launch is closed and the additional launching/retrieval of vessels may not be

allowed.

- Respect local and state regulations and ordinances regarding vessel speeds and safety requirements.
 - Vehicle speed in boat launches is 10MPH.
- Unless posted; parking spaces are for car w/trailers, or cars but only if single car spaces are full. Groups should park multiple cars in trailered spaces.
- Operating powerboats on water bodies with horsepower restrictions: to comply with the requirements of any statute, regulation or ordinance restricting the horsepower or size of the engine on any vessel while being operated

on an inland body of water, a person may (1) in the case of an outboard motor, remove the propeller from the boat's engine and incline the engine out of the water so that the absence of the propeller is clearly visible, or (2) in the case of an inboard motor, remove the propeller from the boat's engine and incline or trim the engine to an upright position. This section shall not be construed to allow vessels with the gasoline-powered engines on bodies of water where such engines are not allowed. (Sec. 15-136a. Compliance with certain engine size requirements.)

• Most state boat launches are not plowed.



TRAILERED LAUNCH



CAR TOP/ CARRY-IN ACCESS



HC ACCESSIBLE - NOTE: CONDITIONS MAY LIMIT ACCESSIBILITY



SEASONAL WEEKEND AND HOLIDAY PARKING FEE MAY BE CHARGED





STATE PARK -NOTE: LAUNCH OPEN ONLY DURING PARK HOURS

Entries without launch symbols may not have public access.



PUMPOUT LAND BASED FACILITY



PUMPOUT BOAT



FACILITIES FOR TRANSIENT BOATERS



INDICATES CLEAN VESSEL ACT FUNDED

ANDOVER

A1- Bishops Swamp Regulations 53 acres

Use of internal combustion engines prohibited.

ANSONIA

A2- Colony Pond Regulations

City permit required; contact the town clerk. Open from dawn to dusk. Non-motorized vessels only, except for persons with qualifying disabilities. Life jackets must be worn at all times. Vessel must display town-issued permit stickers.

ASHFORD

A3- Ashford Lake - 50.8 acres Public Access: none Regulations: 10 mph limit, no water skiing, no motors 8:30 pm to 8:00 am

Halls Pond - 81.5 acres (Ashford, Eastford) See # E18- Eastford



A4- Lake Chaffee Regulations

33 acres

10 mph limit, no water skiing, no motors 8:30 pm to 8 am.

Morey Pond - 44.8 acres (Ashford, Union) See # U4- Union

BARKHAMSTED

B1- Lake McDonough (Compensating Reservoir) - 391 acres Launch is owned and operated by the Metropolitan District Commission and open the third Sat in Apr through Labor Day. Launching allowed only at the boathouse. Fee applies, for details see

www.themdc.org/recreation-areas Parking: 50 spaces





B2- West Hill Pond - 261 acres Perkins Road, Barkhamsted Launch: Lake drawn down after Labor Dav.

Regulations: 8 hp limit from Memorial Day through Sep 15; 6 mph between sunset and sunrise; 15 mph maximum during daytime. No water skiing.

Parking: 20 spaces



BERLIN

B3- Silver Lake - 146 acres 282 Norton Lane, Berlin Regulations: 8 mph limit, no water skiing except for period Jun 15 to first Sun, after Labor Dav, when speeds in excess of 8 mph and water skiing are permitted between 11 am and 6 pm Parking: 15 spaces



BETHEL

Huntington State Park Pond (Redding, Bethel)

See # R1 Redding

BETHLEHEM

B4- Long Meadow Lake Regulations - 120 acres 15 mph limit. Internal combustion engines prohibited.

BLOOMFIELD

B5- Barber Pond Regulations

9 acres

Manually propelled vessels permitted, May 16 to Oct 31. Use of all motors prohibited.

B6- Bloomfield Town Park Ponds Regulations -10 acres No boating during closed park hours.

BOLTON

B7- Bolton Lake, Lower -175 acres 1025 Boston Turnpike, Bolton Regulations: Motors limited to 6 hp. Parking: 30 spaces



BOZRAH

Gardner Lake

(Salem, Montville, Bozrah) See # S1- Salem

BRANFORD

B8- Branford River

38 Goodsell Point Road, Branford Launch: Crowded on weekends, steep ramp.

Regulations: Stony Creek, 6 mph in the established channel from the reef extension of Linden Point northward. Branford Harbor, Slow-No-Wake in all waters north of the line from Indian Neck Point to Lovers Island. All tidal marshes, marsh channels and estuaries, Slow-No-Wake. All shores, 6 mph within 100 yards of any shore. Parking: 50 spaces.



B9- Lake Saltonstall Regulations

422 acres, (Branford, East Haven) Use is available by permit from the South Central CT Regional Water Authority, 203-401-2654. Only Authority rental rowboats may be used. Renter-supplied electric motors may be used.

B10- Branford Yacht Club

(Branford River) 203-488-9798 Apr - Nov 15, Fri -Sun, 8 am - 7:30 pm; Mon - Thur, 8 am - 4:30 pm



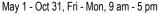
B11- SHM Bruce & Johnson's Marina

(Branford River) VHF 9 or 203-448-8329 May 15 - Oct 30, Daily, 7 am - 5 pm



B12- Branford Town Pumpout Boat

(West Haven, New Haven, East Haven, Branford, Thimble Islands and Sachem Head Harbor, Guilford) VHF 9 or 203-430-9305





BRIDGEPORT

B13- Brewster Street

Launch is located at the end of Brewster St. Launch is owned and operated by the City of Bridgeport. Parking: on Street only



B14- Newfield Avenue

Launch is at the end of Newfield

Launch is owned and operated by the City of Bridgeport. Parking: on Street only



B15- Seaside Park

1 Barnum Dyke, Bridgeport Launch: Located in Seaside Park. Owned and operated by the City of Bridgeport. Park is open 9:00 am to Sunset.

Regulations: Bridgeport Harbor Breakwater to point between Tongue Point and Pleasure Beach Pier: 12

mph. From that point to inner harbor including Johnson's Creek, Yellow Mill River and Poquonnock River: 5 mph and no wake. Entrance to Black Rock Harbor at "FL G 7" to head of Cedar Creek Channel and Burr Creek: 5 mph and no wake. Parking: 60 spaces.

Fees apply contact City of Bridgeport for details. 203-576-7233 or www.bridgeportct.gov/Parks sticker



B16- Captain's Cove Marina

(Black Rock Harbor) VHF 18 or 203-335-1433 May 1 - Nov 1, Daily, 8 am - 5 pm



B17- Cedar Marina

(Cedar Creek) 203-335-6262 Apr 15 - Oct 15, Mon - Sat, 8 am-4:30 pm



B18- Fayerweather Yacht Club

(Black Rock Harbor) VHF 14 or 203-576-8860 May 27 - Oct, Daily, 8 am - 10 pm



B19- Miamogue Yacht Club

(Bridgeport Harbor) VHF 9 or 203-334-9882 Apr - Nov 1, Daily, 24 hours



BRIDGEWATER

B20- Lake Lillinonah-1,547 acres (Steel Bridge)

199 Main Street South, Bridgewater Regulations: Vessels are prohibited from approaching within 300 feet on upstream side or 1,500 feet on downstream side of Shepaug Dam. Vessels are prohibited from approaching within 300 feet downstream of the Bleachery Dam. 45 mph limit daytime, 25 mph from 1/2 hour after sunset to 1/2 hour before sunrise.

Parking: 50 spaces



BROOKFIELD

B21- Candlewood Lake Pumpout Boat

(Services all of Candlewood Lake) 860-985-9474 Memorial Day weekend - Labor Day, Sat - Sun, 9 am - 5 pm



CHESHIRE

C1- Cheshire Town Park Ponds Regulations

Launching or use of vessels powered by engines or motors prohibited without permission of the Director of Parks and Recreation.

CHESTER

C2- Cedar Lake - 69.3 acres 1 Bishop Road, Chester Regulations: 6 mph limit Parking: 6 spaces



C3- Pattaconk Lake - 56.1 acres (Cockaponset State Forest) State Forest Road, Chester Launch: At Cockaponset State Forest

Regulations: 8 mph limit, no waterskiing. Use of internal combustion engines prohibited during Jul and Aug.

Parking 5 spaces



C4- Chester Regulations

Chester Creek: Steerage speed: no anchoring which obstructs channels or fairways. No water skiing in designated anchorages and mooring areas. Unattended rafting of more than two (2) additional vessels on the same mooring or anchor of the host vessel is prohibited. Interference with free navigation is subject to a 120 dollar fine.

C5- Hays Haven Marina

(Chester Creek) 860-526-9366 May 1 - Nov 1, Daily, 8 am - 5 pm



C6- Chrisholm Marina

(Connecticut River)

Pumpout Information

VHF 9 or 860-526-5147 May 5 - Nov 1. Daily. 24 hours

FTB information Power Avail.: 30 amps Max LOA: 50 ft

Hrs: May - Oct, Mon - Sat 8 am - 5 pm, Sun 9 am - 4 pm

Fees: \$2/ft Fuel Avail.: Gas





C7- Connecticut River Pumpout Boat (Haddam, Chester, Deep River, Essex, Lyme, Old Lyme, Old

Saybrook) See # E23- Essex



CLINTON

C8- Clinton Regulations

Slow-No-Wake/6 mph speed limit on the Hammock River, Hammonasset River to Can #11, Indian River from the Rte. 1 bridge to Can #11, and in Clinton Harbor from Can #11 to Can #3. Water skiing is permitted in the area bounded on the east by the water main to Cedar Island, on the south by the south bank of the Hammonasset River, on the west by the west bank of the Hammonasset River, and on the north by a line 100 feet south of the southerly border of the federal channel of Clinton Harbor until the channel ends, then by the north bank of the Hammonasset River.

C9- Cedar Island Marina Inc.

(Clinton Harbor) VHF 9 or 860-669-8681 Stationary: May 9 - Nov. 8, Daily, 24 hours



C10- Clinton Yacht Haven Dockominium Association

(Clinton Harbor) 860-669-7254 Apr 1 - Dec 1, 8 am - 5 pm



C11- Riverside Basin Marina

(Hammonasset River) VHF 09 or 860-669-1503 Apr 1 - Dec 15, Daily, 7:30 am - 4 pm





C12-Cedar Island Marina

(Clinton Harbor) VHF 68 or 860-391-1450 May 9 – Nov 8, Sat – Sun 8am – 6 pm and Jun 19 - Sep 11. Fri 12 pm - 6 pm (by appointment).



COLCHESTER

Observation Area

C13- Babcock Pond - 119 acres 669 Middletown Road, Colchester Regulations: 8 mph limit, no water skiing Parking: 5 spaces at Wildlife



C14- Day Pond Regulations

4 acres; All vessels prohibited

C15- Pickerel Lake - 82.2 acres 165 Pickerel Lake Road, Colchester Regulations: 8 mph limit, no water skiing except for period Jun 15 to first Sun. after Labor Day, when speeds in excess of 8 mph and water skiing are permitted between 11 am and 6 pm Parking: 10 spaces



COLEBROOK

C16- Colebrook River Lake

826 acres

Launch is owned and operated by US Army Corps of Engineers. Fee: \$5. Regulations: 20 mph limit, no water skiing

Parking: 50 spaces





C17- West Branch Reservoir (Hogsback Reservoir) - 201 acres Located at the end of Durst Rd, Colebrook

Launch is owned and operated by MDC. No water contact sports are not allowed. Swimming is prohibited. Parking: 30 spaces



COLUMBIA

C18- Columbia Lake - 281 acres Public Access: none

Regulations: Two water-skiers per boat maximum. No water-skiing after sunset. No racing, wake jumping or figure 8. Operation of internal combustion engines forbidden 10 pm to 7 am, Apr 1 to Sep 30; then 6 pm to 8 am, Oct 1 to Mar 31. Operation of outboard motors over 80 hp or inboard motor over 150 hp prohibited.

C19- Mono Pond - 113 acres (Mono Pond State Park Reserve) 120 Hunt Road, Columbia Regulations: 8 mph limit, no water skiing



CORNWALL

C20- Cream Hill Pond Regulations 72 acres

Use of all motors prohibited on all bodies of water in Cornwall

C21- Mohawk Pond - 16.2 acres Camp Road, Cornwall (end of road) Launch: Rte. 4, south on Great Hollow Rd. east on Great Hill Rd to

Regulations: Use of all motors prohibited Parking: 8 spaces



COVENTRY

C22- Coventry Lake (Wangumbaug) - 373 acres

30 Cross Street, Coventry Regulations: 6 mph limit from sunset to one hour after sunrise all days and on Sundays from noon to 4 pm from May 15 to Sep 15 and from noon to 2 pm on Jul 4. Forty mph limit at other times. Vessels towing water-skiers to proceed in a counterclockwise direction. Town permission required for towing of more than two skiers at one time, parasailing, or hosting marine event. No drinking of alcoholic beverages while operating vessel. Parking: 26 spaces





C23- Eagleville Lake - 76.9 acres 30 Pine Lake Drive, Coventry Regulations: 8 mph limit, no water skiing

Parking: 10 spaces



DANBURY

D1- Candlewood Lake

5,064 acres (Lattins Cove) 8 Forty Acres Mountain Road, Danbury

Regulations: No registered vessels 26-ft or larger permitted unless authorized in advance by the Commissioner (www.ct.gov/deep). Slow-No-Wake in Lattins Cove from the south end north 2,500 ft. and in Squantz Cove from the causeway south 2,500 feet. 45 mph daytime limit, 25 mph limit 1/2 hour after sunset to 1/2 hour before sunrise. M.S.D. (toilet) on vessels shall not be capable of overboard discharge. Parking: 100 spaces





D2- Lake Kenosia - 59.5 acres 11 Kenosia Avenue, Danbury Launch: Dirt ramp, shallow pond Regulations: Operating a boat propelled by an internal combustion engine is prohibited Parking: 6 spaces



Candlewood Lake Pumpout Boat See # B21- Brookfield



DARIEN

D3- Darien Regulations

Slow-no-wake in the following waters: Noroton Bay, Noroton Harbor, Ziegler's Cove, Scott Cove, Tokeneke Beach Cove, Five Mile River and near the Fish Islands. Rafting of more than three (3) vessels prohibited.

D4- Darien Boat Club

(Darien Harbor) VHF 9 or 203-655-1927 Apr 15 - Nov 30, Daily, 8 am - 10 pm



East Norwalk Blue, Inc. Pumpout Boat

See #N34 - Norwalk



DEEP RIVER

D5- SHM Deep River Marina

(Connecticut River) VHF 9 or 860-526-5560 May 1 - Oct 31, Mon - Fri, 8 am - 4:30 pm; Sat -Sun, 8 am - 5 pm



D6- Connecticut River Pumpout

(Haddam, Chester, Deep River, Essex, Lyme, Old Lyme, Old Saybrook) See # E23- Essex



DERBY

Lake Housatonic State Park

(Seymour, Oxford, Derby, Shelton) See # S7- Shelton

D7- Witek Park Reservoir

34.22 acres upper & 10.3 acres lower, Hill Road, Derby Regulations: Open dawn to dusk. Boating by City permit only. No internal combustion engines. No electric motors except for persons with qualifying disabilities. PFDs must be worn at all times. Launch from designated area only. On upper reservoir boaters must remain at least 50 feet from residential shoreline.

Parking: 150 upper & 20 lower



DURHAM

D8- Millers Pond Regulations

32.6 acres

The use of internal combustion engines prohibited.

EAST HADDAM

E1- Bashan Lake - 273 acres End of Ballahack Road No. 1. East Haddam

Launch: Narrow, rocky channel Regulations: 35 mph limit. 6 mph limit from ½ hour after sunset to 8 am No sitting on deck, bow or gunwale. No person shall tow more than two

water skiers simultaneously. Vessels towing water skiers shall proceed in a counterclockwise direction. Parking: 15 spaces



E2- Lake Hayward (Shaw Lake)

172 acres 342 East Shore Drive, East Haddam Regulations: Use of internal combustion engines prohibited. Parking: 5 spaces



E3- Moodus Reservoir (Lower)

486 acres 100 Mott Lane, East Haddam Regulations: 35 mph limit. 6 mph limit from 1/2 hour after sunset to 8 am No sitting on deck, bow or gunwale. No person shall tow more than two water-skiers simultaneously. Vessels towing water-skiers shall proceed in a counterclockwise direction.

Parking: 10 spaces



E4- Moodus Reservoir (Upper)

486 acres; 3 Launching Area Road, East Haddam Regulations: Same as Lower Moodus Reservoir (above).

Parking: 10 spaces





Pickerel Lake

(Colchester, East Haddam) See # C15- Colchester

E5- Salmon River

(Connecticut River) 117E Haddam Moodus Road, East Haddam. Access is flooded at times during the spring months. Regulations: See # O7- Connecticut River



E6- Town of East Haddam-FTB

(Connecticut River) 860-873-5021 Power Avail.: None Max LOA: 30+ ft Hrs: May - Oct, 24/7

Fees: Daily: 0-2 hrs, N/C; Nightly fee: \$2/ft (2-4 hrs); \$4/ft Overnight

Fuel Avail.: None



EAST HAMPTON

E7- Lake Pocotopaug Regulations 511.7 acres

40 mph speed limit and motorboats not to exceed Slow-No-Wake (SNW) between 1/2 hour after sunset and 7 am SNW within 200 feet of shore, dock, pier, float, or anchored or moored vessel unless taking off with a water-skier or within 50 feet of other vessels. Beaching of vessels on community/ public beaches prohibited. All motors must be complete with proper cover. Towing or launching into the air of persons prohibited. Ski jumps prohibited without permission. A vessel may tow no more than two persons at any one time. Vessels with built-in toilets capable of overboard discharge prohibited. Portable toilets discharge prohibited.

EAST HAVEN

Lake Saltonstall

(Branford, East Haven) See # B9- Branford

Branford Town Pumpout Boat

See #B12- Branford



EAST LYME

E8- Dodge Pond - 34.3 acres 15 Lake Avenue Ext, East Lyme Launch: Shallow pond Regulations: Use of all motors prohibited Parking: 30 spaces



E9- Gorton Pond - 52.4 acres 95 Kevin Road, East Lyme Regulations: 8 mph. no water-skiing. Use of personal watercraft prohibited.

Parking: 15 spaces



E10- Pattagansett Lake - 128 acres 290 Boston Post Road, East Lyme Regulations: 8 mph limit, no water skiing except for the period of Jun 15 to first Sun after Labor Day, when speeds in excess of 8 mph and water skiing are permitted between 11 am and 6 pm Parking: 15 spaces



E11- Powers Lake - 144 acres 179 Whistletown Road, East Lyme Regulations: 8 mph limit, no water skiing

Parking: 20 spaces



E12- Cini Memorial Park

(Niantic River) 22 Main St. Under the west end of the Niantic River Bridge. Regulations: See # E14-Niantic River

Launch is owned and operated by the Town of East Lyme. Parking: 80 spaces





E13- Grand Street

(Niantic River) Located at the end of Grand St. Regulations: See # E14-Niantic River

Launch is owned and operated by the Town of East Lyme.



E14- Niantic River Regulations

6 mph speed limit within: (a) federal navigation channel, (b)200 ft. of shore-upper Niantic River, (c) Pattagansett River Estuary area (see signs), (d) 100 ft. of shore, dock, pier, float or anchored or moored vessel. No obstruction of channels or fairways. Swimming prohibited in channels, water skiing prohibited in channels/ anchorages. within 200 ft. of shore in upper Niantic River, in Pattagansett River restricted speed area, and within 100 ft. of any dock, pier, float or anchored or moored vessel.

E15- Port Niantic Marina

(Niantic River) 860-739-2155 May 1 - Oct 15, Daily, 8 am - 4 pm





E16- Niantic Dockominium Association

(Niantic River) 860-739-8585 Mar 15 - Nov 15, Daily, 8 am - 5 pm;





E17- Niantic River Pumpout Boat

(Niantic River) VHF 68 or 860-287-2774 May 24 - Sep 2, Fri - Mon, 9 am - 5 pm; Sep 7 - Oct. 27, Sat - Sun, 9





EASTFORD

E18- Halls Pond - 81.5 acres 80 Kennerson Road, Eastford Regulations: 8 mph limit, no waterskiing Parking: 5 spaces



ELLINGTON

E19- Crystal Lake - 183 acres 100 West Shore Road, Ellington Regulations: 6 mph limit sunset to 9 am and on Sun. from noon to 3 pm, 45 mph limit at other times. No person shall operate a personal watercraft, jet-ski type vessel. No person shall tow anyone or anything, except a disabled vessel, with a motorboat on Sun, from noon until 3:00 pm. No kite-skiing or parasailing. No towing of more than two water-skiers. No water-skiing from 4 pm to 10 am from the third Sat. in Apr to third Sat. in May. An operator of a vessel towing a water-skier shall proceed in a counterclockwise direction around the lake. No mooring over 75 feet from shore. No discharge of sewage or boat camping overnight without a no-discharge toilet aboard. Parking: 7 spaces



Shenipsit Lake- 532 acres See # T4- Tolland

ENFIELD

E20- Kings Island

(Connecticut River) 50 Parsons Road, Enfield Launch jointly owned and operated by the DEEP and Northeast Utilities. Parking: 20 spaces



ESSEX

E21- Essex Regulations

Middle Cove and all fairways, mooring areas and anchorages in Essex - water skiing and obstruction of free use prohibited; no swimming in designated channels and fairways and no discharging of any untreated sewage into the waters of Essex Harbor.

E22- SHM Dauntless Marina

(Connecticut River) VHF 68 or 860-767-8267 Apr 15 - Nov 15, Daily, 8 am - 5 pm





E23- Connecticut River Pumpout Boat

(Haddam, Chester, Deep River, Essex, Lyme, Old Lyme, Old Saybrook)

VHF 72 or 860-463-9753 May 15 - Jun 30, weekends and holidays 9 am - 5 pm; Jul 1 - Aug 31, Sat - Thu (with Fri as a makeup day) 9 am - 5 pm; Sep 1 - Oct 27, weekends and holidays 9 am - 5 pm and additional service as needed based on boater demand and special events.





F1- Fairfield Regulations

All Fairfield waters -no mooring or abandoning of vessels without Park Commission approval.

F2- Pequot Yacht Club

(Southport Harbor) VHF 69 or 203-255-5740 May - Sep 2, 8am - midnight; Sep 3 - Oct, 8 am - sunset (call for appointment)



F3- South Benson Marina

(Ash Creek) 203-400-2838 Apr 15 - Nov, Daily, 10 am - 6 pm





East Norwalk Blue, Inc. Pumpout **Boat**

See # N34 - Norwalk





FARMINGTON

Batterson Park Pond

(New Britain, Farmington) See # N2- New Britain

GLASTONBURY

G1- Diamond Lake Regulations

30 acres

Vessels with motors attached prohibited.

GOSHEN

G2- Dog Pond - 65.8 acres 160 Town Hill Road, Goshen Parking: 4 spaces



Mohawk Pond - 16.2 acres (Cornwall, Goshen) See # C21- Cornwall

G3- Tyler Lake - 187 acres 12 Park Road, Goshen Parking: 5 spaces



G4- West Side Pond - 41.9 acres 330 West Side Road, Goshen Parking: 3 spaces



GRANBY

G5- Manitook Lake Regulations

54 acres

5 mph limit in restricted areas. Use of motors in excess of 71/2 hp prohibited on Sat.

GREENWICH

G6- Greenwich Regulations

Inner Harbor, including Byram Harbor, Greenwich Harbor, Cos Cob Harbor, Greenwich Cove, Tomac Creek, Port Chester Harbor- 5 mph limit and no water skiing. Outer Harbor, bounded by Byram Point, Great Captain Island, Little Captain Island. Greenwich Point - vessels to proceed at Slow-No-Wake speed when passing other vessels. Island Beach — vessel operation prohibited within 400 feet except for discharge of passengers at float and use of boat access area. Main Beach (E. Greenwich Point) - vessel operation prohibited within 500 feet except at south end of beach near rocky area.

G7- Beacon Point Marine

(Mianus River) 203-661-4033

May 1 - May 24 and Sep 3 - Nov 15, Daily, 8 am - 4:30 pm; May 25 - Sep 2, Daily, 8 am - 8 pm





G8- Grass Island Municipal Marina

(Greenwich Harbor) 203-618-9695

May - Oct 15, Daily, 24 hours





G9- Mianus River Boat & Yacht Club

(Mianus River) 203-869-4689

Apr - Nov, Daily, 24 hours





G10- SHM Yacht Haven Marina **Pumpout Boat**

(Mianus River, Greenwich Harbor, Stamford Harbor) See #S15 - Stamford





GRISWOLD

G11- Glasgo Pond - 168 acres (Pachaug State Forest) 45 Hillview Heights, Griswold Parking: 20 spaces



G12- Hopeville Pond - 137 acres (Hopeville Pond State Park)

844 Hopeville Road, Griswold Launch: Open from the Fri before the third Sat in Apr through Nov 8 am to sunset.

Regulations: 8 mph limit, no water skiing. Parking: 20 spaces







G13- Pachaug Pond - 841 acres (Pachaug State Forest) 945 Voluntown Road, Griswold Regulations: No water-skiing within 1,000 feet of the dam. Parking: 40 spaces



GROTON

G14- Bayberry Lane

150 Bayberry Lane, Groton Launch: Very crowded, may flood at high water levels above 3.5 ft

Regulations: See #G19 Pine Island Bay and Baker's Cove Parking: 30 spaces



G15- Bluff Point

(Bluff Point State Park) 44 Depot Road, Groton Launch is at the end of the road to the west of the park entrance. Regulations: See #G19 Pine Island Bay and Baker's Cove Parking: 40 spaces



G16- Mystic River

600 River Road, Groton Regulations: See #G18 Mystic River Parking: 8 spaces



G17- K.E. Streeter

(Thames River) 58 Fairview Avenue, Groton Regulations: See # N13- Thames River

Parking: 25 spaces



G18- Mystic River Regulations

(Groton -Stonington) Slow-No-Wake: (Area 1) Between the entrance to the Mystic Harbor and Red Navigation Marker #22, excluding Beebe Cove. Entrance to Mystic Harbor is a line beginning at the southernmost tip of Mouse Island, east to Red Navigation Buoy "4" (Whale Rock), to Green Navigation Buoy "9", to the northern tip of Ram Island and the southernmost tip of Mason Point, and (Area 2) from Red Navigation Buoy "26" northward to Green Navigation Buoy "53".



G19- Pine Island Bay and Baker's **Cove Regulations**

For the period of May 15 - Sep 15, in the area bounded on the west by a line extending from the southernmost point of Avery Point to the westernmost point of Pine Island and bounded on the east by a line extending from the southernmost point of the east bank of Baker Cove to the westernmost point of Bushy Point, all motorboats must operate at Slow-No-Wake and no water skiing is permitted.

G20- Mystic Shipyard

(Mystic River) VHF 9, 68 or 860-536-6588 Apr 1 - Dec 1, Daily, 8 am - 8 pm



G21- Noank Shipyard

(Mystic River) VHF 9 or 860-536-9651 Memorial Day Weekend - Labor Day, 9 am - 5 pm; after summer hours as needed.



G22- Noank Village Boatyard

(Mystic River) VHF 72 or 860-536-1770 Mem. Day Weekend - Columbus Day, Daily, 24 hours (weather permitting through Dec 1.)



G23- Shennecossett Yacht Club

(Pine Island Bay) VHF 68 or 860-449-8279 May 11 - Oct 21, Daily, 8 am - 7 pm



G24- Spicer's Noank Marina

(West Cove) VHF 68 or 860-536-4978 May 1 - Columbus Day: call for availability





G25- Shrink the Boat L.L.C. Pumpout Boat

(Mystic River, Noank, Groton Long Point)

VHF 68 or 860-245-6002 or petesmarineservices.com

Memorial Day weekend - Columbus Day. Daily, 8 am - 4 pm. After Columbus Day - Nov 1, all service areas by appointment only on-line.



GUILFORD

G26- East River

168 Circle Beach Road, Guilford Regulations: No person shall operate any vessel in the East River, within Sluice Creek, within Sluice Basin, in the Guilford Channel, to a line of intersection from the Jacobs Beach breakwater southwest of Buoy C-13 or in the West River and south thereof to the southernmost point of Chaffinch Island at a speed greater than four miles per hour. Parking: 25 spaces



G27- Town Marina

505 Whitfield St, Guilford Launch is owned and operated by the Town of Guilford. Fee: \$70 season pass or \$6/day Regulations: See# G26- Guilford Parking: 20 spaces







G28- Quonnipaug Lake - 98.7 acres; 4240 Durham Road, Guilford Regulations: 6 hp limit. Motorboat operation prohibited between 9 pm and 6 am

Parking: 8 spaces



G29- Lake Menunkatuck Regulations

6 hp limit.

G30- West Lake Regulations

6 hp limit. Motorboat operation prohibited between 9 pm and 6 am

G31- Guilford Yacht Club

(West River) VHF 71 or 203-415-3427 May 1 - Oct 31, Daily, 9 am - 6 pm



Branford Town Pumpout Boat See # B12- Branford



HADDAM

H1- Haddam Meadows

(Haddam Meadows State Park-Connecticut River) 2 Island Dock Road, Haddam Launch: In State Park, at the end of the road.

Regulations: See # 07- Connecticut River





H2- Higganum Reservoir

30.8 acres (Higganum Reservoir State Park) 155 North Dish Mill Road, Haddam Launch: No ramp

Regulations: 8 mph limit, no water skiing

Parking: 4 spaces



H3- DAMAR Ltd./Midway Marina

(Connecticut River) 860-345-4330 Jun 1 - Oct 31, Daily, 24 hours



H4- Connecticut River Pumpout Boat

(Haddam, Chester, Deep River, Essex, Lyme, Old Lyme, Old Saybrook) See # E23- Essex





HAMDEN

H5- Lake Wintergreen - 45 acres (West Rock Ridge State Park) 29 Main Street, Hamden Launch: Water is 200 feet from parking area. Regulations: Use of internal combustion engines prohibited. Parking: 30 spaces





HAMPTON

H6- Hampton Reservoir

88.3 acres (Nachaug State Forest) 400 Kenyon Road, Hampton Regulations: Use of internal combustion engines prohibited. Parking: 3 spaces



H7- Pine Acres Lake - 190 acres (James L. Goodwin State Forest) 37 Potter Road, Hampton Launch: In Goodwin State Forest. Launch is on the right. Dirt ramp. Regulations: Use of internal combustion engines prohibited. Parking: 15 spaces



HARTFORD

H8- Charter Oak Landing

(Connecticut River) I-91. Exit 27. Go east off the exit and take the first left onto Brainard Rd., then left onto Reserve Rd. Charter Oak Landing is on the right. Launch is owned by the City of Hartford and operated by Riverfront Recapture.

Regulations: See # O7- Connecticut River

Parking: 26 spaces





H9- Riverside Park

(Connecticut River) I-91, Exit 33, east on Jennings Road. Take first right, then next left to Riverside Park and launch area. Launch is owned by the City of Hartford and operated by Riverfront Recapture.

Regulations: See # O7- Connecticut River

Parking: 30 spaces





HARTLAND

H10- Howells Pond - 14.3 acres Dish Mill Road, Hartland Regulations: Use of internal combustion engines prohibited. Parking: 10 spaces



HEBRON

H11- Holbrook Pond - 83.3 acres 142 Gilead Street, Hebron Launch: Shallow launch conditions. Regulations: 8 mph limit, no water skiina.

Parking: 50 spaces



H12- Gay City Pond Regulations 2 acres

All vessels prohibited.

KENT

K1- Hatch Pond - 71.5 acres 2 Bulls Bridge Road, Kent Launch: Shallow pond, weed problems.

Regulations: 8 mph limit, no water skiina.

Parking: 10 spaces



K2- Lake Waramaug - 656 acres (Lake Waramaug State Park) 30 Lake Waramaug Road, Kent Launch: Approximately 150 ft. carry to water.

Regulations: From May 15 through Sep 15. inclusive. Slow-No-Wake in the cove adjacent to the State Park in northernmost 1,300 feet of the cove. 12 HP limit. Seaplanes prohibited. Call 860-868-6427 for vessel inspection prior to launching. A total of only 20 non-residents are allowed on the water through the town and state park launches. Also See # W3- Washington regulations

Parking: 15 spaces (13 non-town resident parking).





K3- Leonard Pond - 20 acres 74 South Kent Road, Kent Launch: Approximate 100 ft carry to water.

Parking: 3 spaces



KILLINGLY

K4- Alexander's Lake Regulations

215 acres Motors limited to 12 cubic inches (approx. 10 hp).

K5- Killingly Pond Regulations

(Killingly Pond State Park) 122 acres Motors are limited to 12 cubic

inches (approx. 10 hp).

K6- Quinebaug Pond (Wauregan Reservoir) - 87.6 acres

(Quinebaug Lake State Park) 75 Shepard Hill Road, Killingly. Launch: dirt ramp.

Regulations: Use of internal combustion engines prohibited. Parking: 12 spaces



K7- Ross Pond - 31 acres

(Old Furnace State Park) 223 Ross Road, Killingly Regulations: Use of internal combustion engines prohibited. Parking: 30 spaces



K8- Tetreault Pond Regulations

8 mph limit, no water skiing.

KILLINGWORTH

K9- Schreeder Pond (Chatfield **Hollow Pond) Regulations**

3 acres

All vessels prohibited.

LEBANON

L0-Savin Lake Regulations

Use of internal combustion engines prohibited.

LEDYARD

L1- Bush Pond Regulations

(Ledyard, North Stonington) Regulations: 5 mph limit, no water skiina.

L2- Lantern Hill Pond - 23.1 acres 734 Lantern Hill Road, Ledvard Launch: Approach to ramp is difficult.

Parking: 6 spaces




L3- Poquetanuck Cove

Launch: Rte. 12, take first road southwest of Poquetanuck Cove Bridge to launch site. Launch is owned and operated by the Town of Ledyard. Parking: 4 spaces



EMPTY/DRIFTING CRAFT = EMERGENCY RESPONSE



Cost of response helicopter: \$11,408 PER HOUR

Cost of response boat: \$3,735 PER HOUR

Your cost to *prevent* unnecessary response:

Use an "If Found" sticker to identify your paddle craft. Doing so helps Search and Rescue responders determine if a true emergency exists, prevents unnecessary searches saving tax pavers thousands of dollars in associated search cost, and enables the paddle craft to be returned to its rightful owner.

To get your FREE sticker, contact the State of Connecticut Department of Energy and Environmental Protection at: Phone: 860-434-8638 Email: deep.boating@ct.gov



Vessel Identification Sticker IF FOUND - CONTACT

Name:

Phone:

To report a boating emergency in Connecticut's navigable marine waters, use VHF Ch.16 or call US Coast Guard (203) 468-4401. On inland waters call 911.

Use waterproof marker. Place in a visible, weather protected area.

L4- Stoddard Hill

(Stoddard Hill State Park Scenic Reserve-Thames River) 1942 Route 12, Ledyard Regulations: See # N13- Thames River Parking: 20 spaces



LISBON

L5- Blissville Pond Regulations 50 acres:

Use of all motors prohibited.

L6- Shetucket River

Rte. 169, turn north onto Wheelabrator Corp. access road. Launch is on the left. Boat launch is owned and operated by town of Lisbon. Closed Dec 1 to Mar 1. Parking: 6 spaces



LITCHFIELD

L7- Bantam River Regulations

Use of internal combustion engines prohibited

L8- Mount Tom Pond -56.3 acres (Mount Tom State Park) 20 Mt. Tom Road, Litchfield. Launch: In State Park Regulations: Use of internal combustion engines prohibited. Parking: 9 spaces







LYME

L9- Hadlyme Ferry

(Connecticut River) 154 Ferry Road, Lyme. Adjacent to the Hadlyme Ferry. Regulations: See # 07- Connecticut River

Parking: 10 spaces



L10- Norwich Pond - 29 acres (Nehantic State Forest) Keeny Road, Lyme Launch: In Nehantic State Forest Regulations: Operation of motorboats prohibited.

Parking: 9 spaces



L11- Uncas Pond (Hog Pond)

516 Keeny Road, Lyme On access road in Nehantic State Forest. Travel over same road that provides access to Norwich Pond. Regulations: Operation of motorboats prohibited Parking: 15 spaces



L12- Hamburg Cove Regulations

(Connecticut River) 6 mph limit (enforced by Harbor-

L13- Reynolds' Garage & Marine

(Hamburg Cove) 860-434-0028

Pumpout Information

May - Nov, Mon - Fri, 8 am - 5 pm; Sat. 9 am - 4 pm

FTB information

Power Avail.: 30 amps

Max LOA: 40 ft

Hrs: Memorial Day - Labor Day, Mon - Fri 8 am - 5 pm, Sat 9 am - 4 pm Fees: Call for pricing and availability

Fuel Avail.: None





Connecticut River Pumpout Boat (Haddam, Chester, Deep River,

Essex, Lyme, Old Lyme, Old Saybrook) See # E23- Essex





MADISON

M1- Hammonasset Beach

(Hammonasset Beach State Park) 1288 Boston Post Rd. (Rte. 1) Madison

Launch: Located in park at Meigs Point. Launching over wide sandy

Regulations: See # M2- Madison Parking: 35 spaces







M2- Madison Regulations

All shores - 6 mph limit and no water-skiing within 100 yards of shore.

MANSFIELD

M3- Mansfield Hollow Lake (Naubesatuck) - 460 acres (Mansfield Hollow State Park) Bassett Bridge Rd, Mansfield. Launch is owned by US Army Corps of Engineers.

Regulations: 8 mph limit, no water skiina

Parking: 50 spaces







MARLBOROUGH

M4- Lake Teramuggus Regulations - 83 acres

Motors are limited to 3.3 hp.

MERIDEN

Black Pond

See # M9- Middlefield

M5- Hanover Pond Regulations

The operation of any remote-controlled craft prohibited. Steerage speed only for all vessels.

MIDDLEBURY

M6- Hop Brook Lake - 26 acres Launch is owned and operated by US Army Corps of Engineers. Fee: \$5 Regulations: Non-motorized vessels and boats with electric motors only. Park is open third Sat in Apr until Columbus Day, 8 am to sunset. Parking: 50 spaces





M7- Lake Quassapaug

Regulations - 271 acres (Middlebury, Woodbury) Motorboats shall not be operated at night between 11 pm and 6 am Daytime speed limit is 25 mph except from third Sat in Apr to the first Tue after Labor Day, daytime limit is 6 mph.

MIDDLEFIELD

M8- Beseck Lake - 116 acres 212 Bailevville Road, Middlefield Launch: Crowded on weekends: shallow waters in northern end of lake. Regulations: 8 mph limit, no water skiing except for the period Jun 15 to first Sun. after Labor Day when speeds in excess of 8 mph and water skiing are permitted between 11 am and 6 pm

Parking: 20 spaces



M9- Black Pond - 76 acres 1690 East Main Street, Middlefield Regulations: Use of internal combustion engines prohibited. Parking: 10 spaces



MIDDLETOWN

M10- Crystal Lake - 32.4 acres 244 Livingston Road, Middletown Launch: Same entrance as Middletown Park. Launch is operated by the City of Middletown. Regulations: Use of electric motors is permitted. Closed Dec 1 to Mar 1.



M11- Dooley Pond - 18.5 acres 61 Brush Hill Road, Middletown Regulations: 8 mph limit, no water skiing

Parking: 20 spaces



MILFORD

M12- Housatonic River

686 Naugatuck Avenue, Milford Regulations: See # M14- Housatonic River

Parking: 53 spaces





M13- Milford Harbor Regulations

Wepawaug River, Indian River, Beard's Creek seaward to a line from Welches Point to Charles Island to Silver Beach, also within 100 feet of channel from harbor entrance south to red buoy #4 and green can 5 - 6 mph when passing boats and anchorages. No water skiing in Gulf Pond or within 200 feet of a designated channel or anchorage.

M14- Housatonic River Regulations

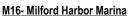
(Milford, Shelton, Stratford) No person shall operate a motor-boat in excess of Slow-No-Wake: (A) when passing marinas, yacht clubs, fuel docks, anchorages and docks, boat launches and congested areas. (B) Within the following specific areas:(1) the area bounded northerly by a point five hundred feet upstream from navigation aid #4 and bounded southerly by a point five hundred feet downstream from navigation aid #3; (2)

the channel east of Nells Island and all channels, creeks or water- ways within the Charles E. Wheeler Wildlife Management Area, including Nells Island; 3) the area bounded northerly by the Devon railroad bridge between Milford and Stratford and bounded southerly by navigation aid #14; and (4) the area bounded northerly by the northernmost tip of Wooster Island and bounded southerly by the southermost tip of Wooster Island.

M15- Milford Boat Works

(Milford Harbor) VHF 68 or 203-877-1475 Memorial Day weekend-Columbus Day, Mon - Fri, 8 am - 4:30 pm





(Milford Harbor) VHF 68 or 203-877-1475 Memorial Day weekend-Columbus Day, Daily, 9 am - 7 pm



M17- Milford Lisman Landing

(Milford Harbor) VHF 9 or 203-874-1610 May - Oct, Daily, 7 am - 8 pm



M18- Port Milford Marina

(Milford Harbor) 203-301-2223 May - Oct, Daily, 8 am - 4 pm



Town of Stratford Pumpout Boat See # S27- Stratford



MONROE

Lake Zoar See # S9- Southbury

MONTVILLE

Gardner Lake

See # S1- Salem

MORRIS

M19- Bantam Lake - 947 acres 16 Palmer Road, Morris Regulations: 6 mph limit in Nick's Cove. Boats towing waterskiiers not

permitted within 150 feet of shore, except taking off or landing, no riding on deck, no motors 11 pm to 5 am, no kite skiing or parasailing without permission.

Parking: 20 spaces



NEWTOWN

N1- Lake Lillinonah - 1,547 acres (Pond Brook) 162 Hanover Road Newtown Regulations: See # B20- Bridgewater Parking: 60 spaces



NEW BRITAIN

N2- Batterson Park Pond

140 acres 456 Alexander Rd, New Britain Regulations: Use of internal combustion engines prohibited. Watercraft launched and recovered only at the state boat ramp. Parking: 25 spaces



NEW CANAAN

N3- New Canaan Town Park **Ponds Regulations**

Use of vessels prohibited without permission of Director of Recreation.

NEW FAIRFIELD

N4- Ball Pond - 82.5 acres 9 Ball Pond Rd, New Fairfield Regulations: Vessels with motors attached prohibited. Parking: 8 spaces



N5- Candlewood Lake

(Squantz Cove) - 5,064 acres (Squantz Pond State Park) Old Bogus Road, New Fairfield Regulations: See # D1- Danbury Parking 75 spaces



N6- Squantz Pond - 270 acres (Squantz Pond State Park) Short Woods Road, New Fairfield Regulations: Vessels launching from State boat launch are prohibited from using a motor or combination of motors in excess of 25 HP. Larger

motors may be attached but the propeller must be removed and the motor inclined out of the water or as high as possible. No motorized vessels may land or unload passengers or equipment on DEEP-owned property outside of the launch area. 45 mph daytime limit, 25 mph limit from 1/2 hour after sunset to 1/2 hour before sunrise. M.S.D. (toilet) on vessels shall not be capable of overboard discharge. Parking: 25 spaces









NEW HARTFORD

West Hill Pond

See # B2- Barkhamsted

NEW HAVEN

N7- Lighthouse Point

(Lighthouse Point Park) 2 Lighthouse Road, New Haven Launch is located within the park. It is owned and operated by the City of New Haven. Parking: 60 spaces





N8- City of New Haven - FTB

(New Haven Harbor) 203-410-7065

Power Avail.: 30/50 amps Max LOA: 100+ ft

Hrs: May 1-Oct 31, Daily 8 am-5 pm Fees: \$5/ft Fuel Avail.: None



N9- Long Wharf Pier

(New Haven Harbor) Memorial Day Weekend - Columbus Day, Daily, 24hrs (self-serve).



N10- Pequonnock Yacht Club

(New Haven Harbor) VHF9 or 203-773-9469. Apr 1 - Oct 31, Daily, 8 am - 5:30 pm, and upon request at other times





N11- Quinnipiac River Marina

(Quinnipiac River) 203-376-3116 Apr 1 - Nov 1, Daily, 9 am - 5 pm



N12- Waucoma Yacht Club

(Quinnipiac River) 203-789-9530

Apr - Nov, Mon - Fri, 12 pm - 6 pm



Branford Town Pumpout Boat

See # B12- Branford



NEW LONDON

N13- Thames River

1 State Pier Road, New London Regulations: On the Thames River (New London) 6 mph limit within 200 feet of any dock, pier or wharf. Use of a vessel under power prohibited within 200 feet of a bathing beach or area or bathing raft or float in New London. Dead slow speed permitted through entrance to Alewife Cove and to moorings in New London. No boats within 350 feet of bathing beach. Parking: 50 spaces



N14- City of New London - FTB

(Thames River) 860-443-3786 Call or email harbormaster at bjneff1369@sbcqlobal for

availability. Power Avail.: 30/50 amps Max LOA: 100+ ft

Hrs: Memorial Day - Labor Day Fees: \$35/day for moorings. Call for slip pricing Fuel Avail.: None



N15- Crocker's Boatyard, Inc.

(Shaw's Cove) VHF 9 or 860-443-6304 Mar 1 - Nov 30, Daily, 8 am - 4:30





N16- Ferry Slip Dockominium Association

(Thames River) 860-460-8957 Memorial Day weekend - Labor Day, Daily, 9 am - 5 pm



N17- New London City Pier

(Thames River) VHF 9 or 860-443-3786 Memorial Day weekend - Labor Day, Daily, 24hrs





N18- Thamesport Marina

(Thames River) **Pumpout information**

VHF 9 or 860-442-1151 May 1 - Oct 31, Daily, 9 am - 5 pm

FTB information Power Avail.: 30/50 amps Max LOA: 100+ ft

Hrs: May 1 - Oct 31, Daily 9 am - 5 pm

Fees: \$3/ft Fuel Avail.: Gas/Diesel



N19- Shrink the Boat, L.L.C. **Pumpout Boat**

(Lower Thames River, Pine Island Bay) See #G25 - Groton



NEW MILFORD

N20- Housatonic River Regulations Vessels are prohibited from

approaching within 300 feet on upstream side and downstream side of Bleachery Dam.

Lake Zoar

See # S9- Southbury

Lake Lillinonah

See # B20- Bridgewater

NORFOLK

N21- Tobey Pond Regulations

Vessels with motors prohibited.

N22- Wood Creek Pond

145 acres 428 Ashpohtag Road, Norfolk Launch: Shallow pond. Parking: 12 spaces



NORTH STONINGTON

N23- Anderson Pond (Blue Lake)

56.6 acres 441 Cossaduck Hill Road, North Stonington Parking: 8 spaces



N24- Billings Lake - 97.4 acres 100 Billings Lake Road, North Stonington Parking: 6 spaces



Bush Pond

See # L1- Ledyard

N25- Hewitt Pond Regulations

3 acres

Use of internal combustion engines prohibited.

N26- Lake of Isles - 88.7 acres Lake Isles Road, North Stonington Launch: Gravel launch Regulations: 8 mph limit Parking: 10 spaces



N27- Long Pond - 109 acres 690 Lantern Hill Road. North Ston-

Regulations: 5 mph limit, no water skiina

Parking: 35 spaces



N28- Wyassup Lake - 101 acres 145 Wyassup Lake Road, North Stonington

Regulations: 8 mph limit, no waterskiing except for period Jun 15 to first Sun. after Labor Day, when speeds in excess of 8 mph and water-skiing are permitted between 11 am and 6 pm. No towing of surf boards or water-skiers at any time between the islands and the east shore. Parking: 8 spaces



NORWALK

N29- Norwalk Regulations

6 mph, minimal wake: Five Mile River: within 300 feet of shore between Five Mile River and Noroton Point: Wilson Cove (Noroton Point to Tayern Island to the knob of Wilson Point); portions of Village Creek; the entire inner harbor (Keyser Point to light #10 to Round Beach to Calf Pasture Beach); and within 300 feet of Calf Pasture Beach.

N30- City of Norwalk-FTB

(Veterans Park) 203-829-8892

Power Avail.: 30/50 amps Max LOA: 100+ ft

Hrs: May - Oct, 7 am - 9 pm Fees: 8 am - 4pm \$1/ft, 4 pm - 12 am \$1/ft, 12 am - 8 am \$1/ft Fuel Avail.: None



N31- Norwalk Cove Marina

(Charles Creek) VHF 9, 72 or 203-838-7600 May - Oct, Mon - Fri, 8 am - 7 pm; Sat - Sun, 8 am - 6 pm



N32- Norwalk Visitor's Dock

(Norwalk Harbor) VHF 9 or 203-829-8892 Apr 1 - Oct 31, Daily, 24 hours





N33- Rex Marine Center

(Norwalk River) 203-866-5555 May 1 - Nov 30. Daily. 8:30 am -4:30 pm



N34- East Norwalk Blue, Inc. **Pumpout Boat**

(Darien, Norwalk, Westport and Fairfield) VHF 77 or 203-857-1077 May 15 - Oct 30, Wed - Sun, 10 am - 4 pm





NORWICH

N35- Bog Meadow Pond Regu-

Use of boats and canoes prohibited.

N36- The Marina at American Wharf (Thames River)

VHF CH 68 or 860-886-6363 Apr 15 - Oct 15 Daily, 8 am - 6 pm



N37- American Wharf Pumpout Boat

(Thames River) VHF 68 or 860-886-6363 Apr 15 - Oct 15, Daily, 8 am - 6 pm



OLD LYME

O1- Four Mile River

99 Old Cart Path, Old Lyme Launch: Shallow launch conditions at low tide; clearance problem at high tide. Parking: 55 spaces



02- Great Island

99 Smith Neck Road, Old Lyme Launch: Shallow at low tide Regulations: See # O7- Connecticut River

Parking: 35 spaces



O3- Lieutenant River

17 Shore Road, Old Lyme Parking: 3 spaces



O4- Rogers Lake - 260 acres 102 Grassy Hill Road, Old Lyme Regulations: Marine heads are prohibited. Boats propelled by airplane propeller, fan or ducted fan are prohibited. Parasails are prohibited. Maximum of two water-skiers per boat. Personal watercraft operation permitted from 10 am to 6 pm Mon through Fri and 10 am to 7 pm Sat and Sun. No person shall operate any boat on Rogers Lake which is propelled by an engine having a horsepower exceeding 135. Motor-powered craft prohibited beyond sign in cove at northwest end of lake. Boat traffic to proceed in southerly direction only on west side of Picnic Island, south- westerly direction only in excess of steerage way between Picnic Island and Whale Island, counterclockwise pattern throughout lake when in excess of steerage way speed. Speed limits: year-round, sunset to 10 am. 6 mph; steerage way with no wake in cove by Hains Park and in boat launch channel. Parking: 20 spaces



O5- CT DEEP Marine Headquar-

ters (Connecticut River) VHF 9 or 860-434-6148 Memorial Day weekend - Oct 31, Mon - Fri, 9 am - 4 pm; Sat - Sun and holidays, 10 am - 5 pm





Connecticut River Pumpout Boat

(Haddam, Chester, Deep River, Essex, Lyme, Old Lyme, Old Savbrook)





OLD SAYBROOK

O6- Baldwin Bridge

(Connecticut River) 220 Ferry Road, Old Saybrook Regulations: See # 07- Connecticut River

Parking: 75 spaces







07- Connecticut River Regulations

(Old Saybrook- Hartford) Shad fishing occurs on the Connecticut River, south of the Putnam Bridge to Long Island Sound. Boaters should use caution, during sundown on Sunday to sundown on Fri, Apr through Jun, to avoid gill nets being used by Shad fisherman. Please be alert for the 1,000 feet nets equipped with small floating lights at each end.

The following overall speed limits shall apply:

(A) A 25 mph nighttime speed limit from 1/2 hour after sunset until 1/2 hour before sunrise on all days of the year.

(B) A 30 mph limit from 1/2 hour before sunrise to 1/2 hour after sunset on Sats and Suns from the Sat preceding Memorial Day to the Sun preceding Labor Day inclusive and on Memorial Day, Independence Day and Labor

(C) 45 mph limit from 1/2 hour before sunrise to 1/2 hour after sunset. Mon through Fri, inclusive, during all seasons, and on Sats. and Suns from the Sat following Labor Day to thee Fri preceding Memorial Day, inclusive. No person shall operate a motor-boat in excess of Slow-No-Wake: (A) When passing marinas, yacht clubs, anchorages and docks, boat launches and congested areas.

(B) Within the following specific areas: (1) The area between the Saybrook breakwaters bounded northerly by the Saybrook inner light and bounded southerly by the Saybrook outer light in Old Saybrook;

(2) The area bounded northerly by

navigation aid Connecticut River light #15 and bounded southerly by the southern most point of Saybrook Point in Old Saybrook;

(3) The area bounded northerly by navigation aid Connecticut River Red Nun #20 and bounded southerly by the railroad bascule bridge in Old

(4) The area bounded northerly by a point 800 feet upstream from the East Haddam Bridge and bounded southerly by a point 1,500 feet downstream from the East Haddam Bridge;

(5) The area bounded northerly by a point 500 feet downstream from the highway bridge in Middletown and bounded southerly by navigation aid Connecticut River light #87;

(6) The area bounded northerly by the navigation aid Connecticut River light #113 and bounded southerly by the water tower on property now or formerly known as the Connecticut Foundry in Rocky Hill;

(7)The area bounded northerly by the railroad bridge (north of the Bulkeley Bridge) and bounded southerly by navigation aid #143 (south of the Charter Oak Bridge).

O8- Oak Leaf Marina - FTB

(Connecticut River) VHF Channel 9 or 860-388-9817 **Power Avail.:** 30/50/100 amp

Max LOA: 100 ft

Hrs: Apr 1 - Oct 31, Mon - Fri 8 am - 5:30 pm, Sat 8 am - 4 pm, Sun 11 am - 3 pm; Nov 1 - Apr 1 closed Sun Fees: call for prices & availability Fuel Avail.: None



O9- Ragged Rock Marina

(Connecticut River) VHF 9 or 860-388-1049 Apr 1 - Nov 30, Mon - Fri, 9 am - 4





O10- Saybrook Point Marina

(Connecticut River)

Pumpout Information VHF 9 or 860-395-3080

May 1 - Oct.31, Daily; May & Oct 9 am - 5 pm, Jun & Sep, 9 am - 6 pm, Jul & Aug 7:30 am - 7:30 pm

FTB information

Power Avail.: 30/50/100 amps

Max LOA: 240 ft

Hrs: May 1 - Oct 31, Daily 7:30 am - 7:30 pm

Fees: Daily:\$1/ft; Nightly: \$3.95-\$4.50/ft

Fuel Avail.: Gas/Diesel





O11-SHM Ferry Point Marina

(Connecticut River) VHF 9 or 860-388-3260 May 1 - Nov 15, Daily, 24 hours





O12- S&S Marine, LLC

(Connecticut River) **Pumpout information**

860-388-9112

Apr 1 - Dec 31, Mon - Fri, 9 am - 5 pm; Sat. 9 am - 12 pm

FTB information 860-388-9112

Power Avail.: 30/50 amps

Max LOA: 65 ft

Hrs: Apr 1 - Dec 1, Mon - Fri 9 am -

5 pm, Sat 9 am - 12 pm

Fees: Daily: \$1/ft; Nightly \$3.50/ft Fuel Avail.: None







O13- Connecticut River Pumpout Boat

(Haddam, Chester, Deep River, Essex, Lyme, Old Lyme, Old Saybrook)

See # E23- Essex



OXFORD

Lake Housatonic

See # S7- Shelton

Lake Zoar

See # S9- Southbury

PLAINFIELD

P1- Moosup Pond Regulations

95.8 acres

Vessels greater than 18 feet in length or motors greater than 10 hp prohibited.

PLAINVILLE

P2- Hamlin's Pond Regulations

12 acres

Use of internal combustion engines prohibited. Sailboats prohibited. Maximum 3 persons per boat, each person must wear a PFD. Persons under 16 in boat must be accompanied by an adult. Boats prohibited within 50 feet of swimming areas. Rowboats may not exceed14 feet. canoes 16 feet.

P3- Paderewski Pond Regulations

Use of all motors prohibited. Maximum 3 persons per boat and each must wear a PFD. Persons under age 16 in boats must be accompanied by an adult. Boats prohibited within 50 feet of swimming areas. Rowboats and sailboats may not exceed 14 feet, canoes 16 feet.

PLYMOUTH

P4- Lake Winfield Regulations

16 acres

Use of all motors prohibited. Maximum 3 persons per boat, each must wear a PFD. Persons under age 16 in boats must be accompanied by an adult. Vessels prohibited within 75 feet of swimming areas. Rowboats and sailboats may not exceed 14 feet, canoes 16 feet.

P5- Plymouth Reservoir -39 acres 180 North Street, Plymouth Launch is owned and operated by

the Town of Plymouth. Parking: 13 spaces



PORTLAND

P6- Great Hill Pond Regulations

76.1 acres

Use of motors over 6 hp prohibited, 12 mph limit.

P7- Jobs Pond Regulations

36 acres

Use of all motors prohibited.

P8- Petzold's Marine Center

(Connecticut River) 860-342-1196

Apr - Nov, Mon - Fri, 8 am - 5 pm; Sat, 8 am - 1 pm





P9- Portland Boatworks

(Connecticut River) 860-342-1085

May 1 - Nov 1, Daily, 8 am - 4:30 pm



P10- Portland Riverside Marina

(Connecticut River) 860-342-1911

May 1 - Oct 15, Daily, 8 am - 5 pm





P11- Yankee Boat Yard & Marina

(Connecticut River) VHF 68 or 860-342-4735 May 15 - Dec 30, Daily, 7am - 7 pm





PRESTON

P12- Amos Lake - 113 acres 158 Preston Plains Rd., Preston Regulations: 8 mph limit, no waterskiing except for period Jun 15 to first Sun after Labor Day, when speeds in excess of 8 mph and water skiing are permitted between 11 am and 6 pm. Parking: 25 spaces



P13- Avery Pond - 50.6 acres 45 Lynn Drive, Preston Regulations: 8 mph limit, no water skiing

Parking: 10 spaces



REDDING

R1- Huntington State Park Ponds Regulations - 20 acres

Use of internal combustion engines prohibited

RIDGEFIELD

R2- Mamanasco Lake - 89.2 acres 48 Mamanasco Road, Ridgefield Regulations: Use of internal combustion engines prohibited. Parking: 10 spaces



R3- Pierrepont Lake- 45 acres (Seth Low Pierrepont State Park Scenic Reserve)

60 Barlow Mountain Road, Ridge-

Launch: Access immediately on the right in State Park.

Regulations: Use of internal combustion engines prohibited. Parking: 3 spaces





R4- Great Pond Regulations

Use of internal combustion engines prohibited

SALEM

S1- Gardner Lake - 529 acres (Gardner Lake State Park) 147 Old Colchester Road, Salem Regulations: 6 mph limit from sunset to 8 am Slow-No-Wake between Minnie Island and the eastern shore. Parking: 54 spaces

S2- Horse Pond - 13.2 acres 295 New London Road, Salem Regulations: Use of internal combustion engines prohibited. Parking: 10 spaces



S3- Mitchell Pond Regulations

Vessels with motors attached prohibited.

SALISBURY

S4- Twin Lakes - 843 acres State Boat Ramp Access Road, Salisbury

Launch is located on East Twin

Regulations: Seaplanes prohibited. 3 water-skiers limit per boat, 35 mph limit except 6 mph limit within 200 feet of vessel or dock except taking off or landing water-skier, also 6 mph limit from ½ hour after sunset to ½ hour after sunrise. Water skiing activity to go counterclockwise on east and west halves of East Twin Lake.

S5- Wononscopomuc Lake

348 acres

Ethan Allen St, Salisbury Launch is owned and operated by the Town of Salisbury.

Open 7 am to 8 pm from third Sat in Apr to Labor Day; from Labor Day to Oct 31, Mon - Fri, 7 am to 8 pm, weekends, 7 am to noon. \$10 fee for nonresidents.

Regulations: Motors are limited to 12 cubic inches (approximately 10 hp). No water skiing. Parking: 20 spaces





SEYMOUR

Lake Housatonic

See # S7- Shelton

SHARON

S6- Mudge Pond (Silver Lake)

207 acres

90 Silver Lake Shore Road, Sharon Launch: Weed-choked in summer. Regulations: 71/2 hp limit, 6 mph limit. Motorboat operation prohibited 1/2 hour after sunset to sunrise and anytime within 200 feet of town beach. Parking: 14 spaces



SHELTON

S7- Lake Housatonic- 328 acres (Indian Well State Park) 400 Indian Well Road, Shelton Launch: Launch is located in Indian Well State Park, open Apr - Sep, call 203-735-4311.

Regulations: Vessels are prohibited from approaching within 300 ft. on upstream side or 1500 ft. on downstream side of Lake Housatonic Dam. Vessels proceeding upstream or downstream bear to their right. Minimum steerage speed within 25 ft. of shore or dock. 45 mph limit daytime, 25 mph from 1/2 hour after sunset to 1/2 hour before sun-rise. No kite skiing or parasailing without permission.









SOMERS

S8- Somersville Mill Pond Regulations-25 acres 6 mph limit, no water skiing.

SOUTHBURY

Lake Lillinonah

See # B20 - Bridgewater

S9- Lake Zoar - 975 acres 210 Scout Road Southbury Regulations: 45 mph limit daytime, 25 mph from ½ hour after sunset to ½ hour before sunrise; vessels are prohibited from approaching within 300 feet on upstream side or 700 feet on downstream side of Stevenson Dam. Parking: 60 spaces.





SOUTHINGTON

\$10- Crescent Lake Regulations

45 acres

Use of internal combustion engines prohibited.

STAFFORD

Crystal Lake

See # E19- Ellington

S11- Staffordville Lake Regula-

tions-125 acres

40 mph limit except 5mph limit after 8 pm during Jul and Aug and after 7:30 pm at other times, also before 10 am on Sats and holidays and before noon on Suns.

STAMFORD

S12- Stamford Regulations

No vessels permitted within 100 feet of Cummings Park fishing pier. Slow-No-Wake (1) in Cove Island Channel, (2) in Westcott Cove west of a line extending from the jetty separating the two beaches at Cummings Park to the easternmost point of Shippan Point Peninsula, and (3) in Stamford Harbor, north of a line beginning at the southern tip of Shippan Point, then along the east breakwall to its western end, then south two hundred (200) feet, then west to a point south of the eastern end of the west breakwall, then north to the southwestern corner of the federal anchorage, then west to Highwater Rock and on to the unnamed charted rocks located approximately eight hundred (800) feet northwest of the end of the west breakwall, then north to the southern end of the stone jetty located southwest of the Dolphin Cove inlet.

S13- Czescik Municipal Marina

(Stamford Harbor) 203-977-5008

Apr - Nov, Daily, 24 hours



S14- Stamford Landing Marina

(Stamford Harbor) VHF 9 or 203-965-0065 Apr - Nov, Daily (except closed Wed), 9 am - 5 pm





S15- SHM Yacht Haven Marina **Pumpout Boat**

(Stamford Harbor) VHF 9 or 203-359-4500 May 1 - Oct 13, Daily, 8 am - 5 pm



S16- SHM Yacht Haven Marina (North Yard)

(Stamford Harbor) 203-359-4500 May - Oct; Mon - Fri, 8 am - 4 pm; Sat - Sun, 8 am - 6 pm



STONINGTON

S17- Barn Island

(Barn Island Wildlife Area) 249 Palmer Neck Road, Stonington Launch: very crowded on weekends.

Parking: 60 spaces



S18- Stonington Regulations

(Stonington Harbor) Slow-No-Wake for mechanically propelled vessels within the area bounded by the railroad causeway to the north, and within the area bounded to the south by the breakwater, and generally within a line from fixed navigation aid #5 (the end of the breakwater) to fixed Red navigation aid #8. No water skiing within Stonington Harbor and within the waters north of a line running from red and green buoy "SP" to buov "2" to the northwest tip of Sandy Point to Edwards Point. Also See # G18- Mystic River Regulations)

S19- Dodson Boatyard

(Stonington Harbor) VHF 78 May 15 - Sep 15, 8 am - 9 pm; Sep 16 - Nov 15, 8 am - 7 pm





S20- Greenhaven Marina, LLC - FTB

(Pawcatuck River) 860-599-1049

Power Avail.: 30 amps Max LOA: 40 ft Hrs: May - Oct, 24/7 Fees: \$1/ft for moorings Fuel Avail.: None



S21- Mystic River Marina

(Mystic River) VHF 9 or 860-536-3123 Apr 1 - Nov 30, Mon - Fri, 8 am - 5 pm; Sat - Sun, 8 am - 7 pm



S22- Mystic Shipyard East

(Mystic River) 860-536-6588

Apr 1 - Dec 1, Daily, 24 hours



S23- Norwest Marine Inc.

(Pawcatuck River) VHF 68 or 860-599-2442 May 1 - Oct 31, Daily, 24 hours



S24- SHM Yacht Yard at Mystic

(Mystic River)

VHF 9 or 860-536-2293 May 1 - Oct 31, Fri - Sat, 8 am - 6 pm, Sun - Thu 8 am - 5 pm



Westerly Pumpout Boat

See # X4 - Rhode Island, Westerly



STRATFORD

S25- Housatonic River and Greater Stratford Harbor Regulations

4 mph limit when passing boats and anchorages.

Also See # M14 -Housatonic River

S26- SHM Stratford Marina

(Housatonic River) VHF 9 or 203-377-4477 Apr 1 to Memorial Day weekend, Mon - Fri, 8 am - 3pm; Memorial Day weekend - Labor Day, Sun - Thur, 8 am - 6 pm; Fri - Sat, 8 am - 8 pm; avail, after Labor Day to first freeze by appointment.



S27- Town of Stratford Pumpout Boat

(Housatonic River - Milford & Stratford) VHF 68; Memorial Day weekend - Labor Dav. Thu - Mon. 10 am - 6 pm; after Labor Day - Oct 31, Fri - Sun, 10 am - 6 pm



SUFFIELD

S28- Suffield Town Park Ponds **Regulations**

Vessels with motors attached prohibited.

THOMPSON

T1- Little Pond - 64.8 acres 23 Lakeview Street, Thompson Launch: Gravel launch, shallow pond.



T2- Quaddick Reservoir - 407.7 acres

(Quaddick State Park) 678 Quaddick Town Farm Road, Thompson

Launch: Open Apr 15 through Nov 27, 8 am to sunset. Parking: 6 spaces





T3- West Thompson Lake -239 acres

Launch: Rte. 193, go straight across Rte. 12 at traffic light. Take first right, then first left after park headquarters to launch. Launch is owned and operated by the US Army Corps of Engineers.

Regulations: 5 mph limit, no swimming or water contact activities. Parking: 15 spaces



TOLLAND

T4- Shenipsit Lake - 532 acres (Tolland, Ellington, Vernon) Note: Use of boats restricted to those stored on site. Contact the Shenipsit Lake Boat Storage Facility (860-875-1850) for additional information concerning boat storage space availability.

TORRINGTON

T5- Burr Pond - 85.1 acres (Burr Pond State Park) 699 Burr Mountain Road, Torrington Launch: Heavily used, good sailing, shallow at ramp.

Regulations: 8 mph limit, no water skiing.

Parking: 25 spaces



T6- Stillwater Pond - 100 acres 985 Norfold Road, Torrington Regulations: The use of internal combustion engines prohibited. Parking: 6 spaces



UNION

U1- Bigelow Pond - 24.5 acres (Bigelow Hollow State Park) South End of Bigelow Brook Road,

Regulations: Use of internal combustion engines prohibited. Parking: 15 spaces









91.7 acres

Use of internal combustion engines prohibited.

U3- Mashapaug Lake- 287 acres (Bigelow Hollow State Park) Bigelow Brook Road, Union Launch: In State Park Regulations: 10 mph limit, no water skiina.

Parking: 15 spaces









U4- Morey Pond - 44.8 acres (Nipmuck State Forest) 731 Buckley Highway, Union Launch: Shallow launch conditions, shallow pond. Regulations: 8 mph limit, no water

skiing. Parking: 10 spaces



VERNON

V1- Bolton Lake, Middle

121 acres 251 Hatch Hill Road, Vernon Regulations: Motors limited to 6 hp. Parking: 5 spaces



V2- Bolton Lake, Upper

50.3 acres 250 Hatch Hill Road, Vernon Regulations: Motors limited to 6 hp. Parking: 2 spaces



Shenipsit Lake - 532 acres See # T4- Tolland

VOLUNTOWN

V3- Beach Pond - 372 acres 205 North Shore Road, Voluntown Regulations: All motorboats - 6 MPH limit within 75 feet of shore, dock. raft, launching area, swimming area, except while taking off or landing a water skier, and 6 MPH limit from Tripps Cove to the dam at the westerly end of the pond. No water-skiing within 800 ft. of the dam. Parking: 25 spaces





V4- Beachdale Pond - 45.9 acres 115 Ekonk Hill Road, Voluntown Regulations: 8 mph limit, no water skiing

Parking: 20 spaces



V5- Green Falls Reservoir

48.2 acres

Green Falls Road, Voluntown Launch: Open 24 hours/day during season. Open from the Fri before the third Sat in Apr through Dec

Regulations: Use of internal combustion engines prohibited. Parking: 6 spaces



WALLINGFORD

W1- North Farms Reservoir

64.4 acres Leigus Rd., Wallingford Launch: Shallow pond, weed problems.

Regulations: 8 mph limit, no water skiing Parking: 20 spaces



W2- Wharton Pond Regulations

All vessels prohibited

WARREN

Lake Waramaug

(Washington, Warren, Kent) See # W3- Washington

WASHINGTON

W3- Lake Waramaug- 656 acres (Washington, Warren, Kent) 30 Lake Waramaug Rd, Washington Regulations: From May 15 through Sep 15, inclusive, Slow-No- Wake in the cove adjacent to the State Park in northernmost 1.300 feet of the cove. 12 HP limit. Seaplanes prohibited. Call 860-868-6427 for vessel inspection prior to launching. A total of only 20 non-residents are allowed on the water through the the town and state park launches. Launch: Launch is owned and operated by the Town of Washington. Open 3rd Sat in Apr until last week in Jun on Sat, Sun and Wed 6 to 11 am & 4 pm to Sunset; last week in Jun until Labor Day from Fri thru Mon 6 am to Sunset and Tue thru Thu 10 am to 5 pm; and after Labor Day to last Sun in Oct on Sat, Sun and Wed 6 to 11 am & 4 pm to Sunset. All vessels must be inspected for aquatic vegetation.

Parking: 9 spaces (limited to 7 non-residents).





WATERFORD

W4- Dock Road

(Long Island Sound) 1 Dock Road, Waterford Launch: Very crowded on weekends.

Parking: 45 spaces



W5- Niantic River

2nd Street, Waterford Launch: Located approximately .25 mile north of Rte.156 Bridge Regulations: See # E14 -Niantic River

Parking: 100 spaces





W6- Waterford Regulations

In Alewife Cove, 6 mph. Water skiing permitted only in certain designated open water areas as delineated on the water use plan.

Niantic River Pumpout Boat

See # E17- East Lyme



WATERTOWN

W7- Black Rock Pond Regula-

tions - 5 acres All vessels prohibited.

W8- Winnemaug Lake Regula-

tions-155 acres

Effective on all lakes and ponds in Watertown- 7 mph limit. Vessels with internal combustion engines attached prohibited. Vessels prohibited within 50 feet of swimming areas.

WEST HAVEN

W9- City Point Yacht Club Inc.

(West River)

VHF 9 or 203-789-9301, Apr 15 -Oct 30, Mon - Fri, 9 am - 7 pm, Sat - Sun, 8 am - 7 pm





Branford Town Pumpout Boat

See # B12- Branford





WESTBROOK

W10- Messerschmidt Pond

73 acres

390 Stevenstown Road, Westbrook Regulations: Use of electric motors permitted.

Parking: 10 spaces



W11- Westbrook Regulations

Patchogue River, Menunketesuck River and within 500 feet of shoreline - 5 mph limit and no water skiing except in special areas.

W12- SHM Pilots Point Marina

(Westbrook Harbor) VHF 9 or 860-399-7906 or 860-339-

1800; May 1 - Oct 31, Daily, 7:30 am - 5 pm





W13- Harry's Marine Repair

(Patchogue River) 860-399-6165

Apr - Oct, Daily, 9 am - 4 pm



W14- SHM Pilots Point Pumpout **Boats**

(Westbrook Harbor) VHF 9 or 860-399-7906 May 1-Oct 31: 7 am-5 pm





WESTPORT

W15- Saugatuck River

Elaine Road, Westport Regulations: See # W16 - Westport Launch: Under I-95 on the east side of river. Rte. 136 to Compo Road, take first right to launch. Parking: 25 spaces



W16- Westport Regulations

Saugatuck River, Bermuda Lagoon, Shorehaven Marsh, harbors and congested areas - 5 mph limit. No water skiing or surf-boarding in any channel.

W17- Ned Dimes Marina

(Compo Cove, Saugatuck River) VHF 11 or 203- 341-1063 May - Oct, Daily, 8 am - 8 pm





W18- East Norwalk Blue, Inc. **Pumpout Boat**

(Darien, Norwalk, Westport and Fairfield)

See # N34 - Norwalk



WETHERSFIELD

W19-Wethersfield Cove Regulations 6 mph limit.

W20- Wethersfield Cove

(Wethersfield Cove)

Pumpout information

May - Oct, Fri - Sun, 10 am - 6 pm **FTB** Information

860-883-9424 Power Avail.: None MAX LOA: 35ft

Hrs: May 1 - Oct 31, daily 8 am-

7pm

Fees: Mooring:\$25 per day/night;

Slip: \$40 per day/night Fuel Avail.: None



WINCHESTER

W21- Highland Lake - 445 acres 297 West Lake Street, Winchester Regulations: 6 mph limit from 1/2 hour after sunset to 1/2 hour before sunrise, and 6 mph limit from 5 pm Sun to 1/2 hour before sunrise on Mon (Sun before Memorial Day to Sun preceding Labor Day). 45 mph limit on Sats, Suns, and holidays. Boats greater than 22 feet in length and pontoon boats greater than 30 feet in length are prohibited. No staging of personal watercraft, motorboat or water-skiing activities from town-owned beaches or park. Overnight mooring prohibited.

Parking: 28 spaces





W22- Park Pond - 82 acres 29 Blue Street, Winchester Regulations: 8 mph, no water skiing Parking: 12 spaces



W23- Winchester Lake - 246 acres West Road, Winchester Regulations: 8 mph limit, no water skiing.

Parking: 25 spaces



W24- Mad River Impoundment Regulations - 3 acres

All vessels prohibited.

WINDHAM

W25- Beaver Brook Pond (Bib-

bins Pond) - 8.5 acres 483 Back Road, Windham Regulations: Manually propelled vessels permitted, May 16 to Oct 31. Use of all motors prohibited. Parking: 15 spaces



WINDSOR

W26- Bissell Bridge

(Windsor Meadows State Park-Connecticut River)

265 East Barber Street, Windsor Regulations: See # O7 -Connecticut River

Parking: 18 spaces



W27- Rainbow Reservoir (Farm-

ington River) - 240 acres 118 Merriman Road, Windsor Regulations: 35 mph limit Parking: 15 spaces



WOLCOTT

W28- Scoville Reservoir

121 acres

Launch: Rte. 69, east on Nichols Road. Bear left onto Woodtick Rd.. then turn left onto Scoville Road. Launch is at the end. Launch is owned and operated by the Town of Wolcott.

Regulations: Vessel operation prohibited between sunset and sunrise. No water skiing, windsurfing or parasailing. Use or possession of internal combustion engines prohibited. Sailboats prohibited. No launching from a roadway. Parking: 10 spaces



WOODBURY

Lake Quassapaug See # M7- Middlebury

WOODSTOCK

W29- Black Pond - 73.4 acres 100 Camp Road, Woodstock Regulations: 5 hp limit. Parking: 10 spaces



W30- Roseland Lake - 96.1 acres Launch: Courtesy of Roseland Park on west side of lake. Rte. 171, north on Roseland Park Rd. Park is on the right. Launch is privately owned and Operated for the Town of Woodstock. Open sunrise - sunset.

W31- Griggs Pond Regulations Use of internal combustion engines

W32- Muddy Pond (Pond Factory)

Regulations - 130 acres 5 hp limit.

NEW YORK -FISHERS ISLAND

X1- Shrink the Boat, L.L.C. Pumpout Boat

(Fishers Island, NY) See # G25 - Groton



prohibited.

RHODE ISLAND -WESTERLY

X2- Avondale Boat Yard Inc.

(Pawcatuck River) VHF CH 9 or 401-348-8187 Apr- Oct, 8 am-5 pm; \$9.00



X3- Westerly Yacht Club

(Pawcatuck River) VHF CH 10, 401-596-7556, or 401-596-5792 check for hours of operation



X4- Westerly Pumpout Boat

(Stonington Harbor, Little Narragansett Bay, Pawcatuck River, Watch Hill Harbor) VHF 8 or 401-348-2572 May 25 - Oct 14, Mon - Thu, 9 am - 3 pm; Fri - Sun & holidays 9



