

2020 CONNECTICUT

BOATER'S GUIDE

Rules and Resources









Connecticut Department of Energy & Environmental Protection

www.ct.gov/deep/boating



FULL SERVICE MARINA

YAMAHA TOHATSU
Outboards

YAMAHA CERTIFIED TECHNICIANS



50' SLIPS AVAILABLE FOR 2020!

WINTER STORAGE • NEWLY DREDGED • FLOATING DOCKS

(860) 445-9729 www.PinelslandMarina.com



TRANSIENTS WELCOME! SEASONAL DOCKAGE AVAILABLE FOR 2020 (860) 536-6647 www.FortRachel.com



HEATED INDOOR BOAT STORAGE

(860) 526-1661 www.ChesterPointMarina.com





Relax...We've Got Your Back



DOWNLOAD THE BOATU.S. APP FOR THE FASTEST WAY TO GET A TOW! Have no worries on the water with TowBoatU.S. by your side. With 300+ ports and 600+ boats, just tap the red button in the BoatU.S. App and we'll be on our way.

JOIN TODAY for Worry-Free Boating!



BoatUS.com/Towing | 800-395-2628

020 CONNECTICU **BOATER'S GUIDE**



A digest of boating laws and regulations Department of Energy & Environmental Protection

State of Connecticut

Ned Lamont, Governor

Department of Energy & **Environmental Protection**

Katie Dykes, Commissioner Michael Lambert, Bureau Chief

Boating Division

Peter Francis **Boating Director**



Editor

Gwendolynn Flynn **Environmental Analyst**

The Department of Energy & Environmental Protection (DEEP) is an affirmative action/equal opportunity employer, providing programs and services in a fair and impartial manner. In conformance with the Americans with Disabilities Act, DEEP makes every effort to provide equally effective services for persons with disabilities. Individuals with disabilities needing auxiliary aidsor services, or information by voice or TTY/TDD, should call 860-424-3000.

This guide is intended to provide a summary of the most pertinent laws and regulations concerning boating, and to provide information on these opportunities in Connecticut. No attempt has been made to employ the exact wording of laws and regulations, nor to provide their complete listing. For legal purposes the Regulations of Connecticut State Agencies and the General Statues of Connecticut must be consulted. A listing of the General Statutes of Connecticut can be found on the Connecticut General Assembly webiste at www.cga.ct.gov and information on state regulations is at https://eregulations.ct.gov.

DIRECTORY OF BOATING SERVICES

DEPARTMENT OF ENERGY & ENVIRONMENTAL PROTECTION BUREAU OF OUTDOOR RECREATION **BOATING DIVISION**

333 Ferry Road, P.O. Box 280, Old Lyme 06371-0280 • 860-434-8638

DEEP Website: www.ct.gov/deep • FAX: 860-434-3501 • DEEP Boating Website: www.ct.gov/deep/boating E-mail: deep.boating@ct.gov

LAW ENFORCEMENT DIVISION

EMERGENCY COMMUNICATIONS (24 HOURS) 860-424-3333

You can report violations of boating laws and regulations to Emergency Communications. Include the following information when you call: (1) the registration number of the violator, (2) the violation, (3) the date, time, location, and (4) your name and address.

Administration (Hartford) 860-424-3012

Eastern District (Marlborough)

East of CT River & Middlesex County 860-295-9523

Marine District (Old Lyme)

Connecticut shoreline towns 860-434-0316

Western District (Harwinton)

West of Connecticut River 860-485-0226

DEEP PROCESSING OFFICES

DEEP Eastern District Headquarters.

209 Hebron Rd., Marlborough, CT 06447 (Boating certificates processed Tuesday, Wednesday and Thursday) 860-295-9523, 8:30-4 pm DEEP Licensing & Revenue, 79 Elm St., Hartford, CT 06106-5127 860-424-3105, M-F, 9-4 pm

DEEP Marine Headquarters,

333 Ferry Rd., Old Lyme, CT 06371 860-434-8638 M-F, 8-4 pm

DEEP Western District Headquarters.

230 Plymouth Rd., Harwinton, CT 06791

860-485-0226 M-F, 8:30-4pm

OTHER DEEP SERVICES

DEEP SPILL INFORMATION 866-337-7745

DEEP Land and Water Resources Division

(Harbor/Harbormaster Information, Mooring and Dock Permits), 860-424-3034

DEEP Fisheries Division (Inland) 860-424-3474

(Marine) 860-434-6043 DEEP Store (Maps and Publications) 860-424-3555

DEEP State Parks Division 860-424-3200

DEEP Wildlife Division 860-424-3011

National Response Center Sewage Spills 800-424-8802

OTHER AGENCIES

United States Coast Guard (USCG)

(Marine Radio VHF Channel 16)

USCG Station Rew Haven (CT) 203-468-4498

USCG Station New London (CT) 860-442-4471


Department of Motor Vehicles

(Vessel Registration Information) 860-263-5718 Department of Revenue Services

(Boat Sales & Use Tax Information) 860-297-5962

Office of Secretary of the State

(Vessel Lien Information) 860-509-6004



Top cover photo by David Ossias in Long Island Sound. Lower photo by Jeff Martin at Great Island, Old Lyme, CT

About this Guide

Welcome to the 2020 Connecticut Boater's Guide. This joint venture between the Connecticut Department of Energy & Environmental Protection and Turley Custom Media opens many

Turley Custom Media, a division of Turley Publications, Inc., a multi-faceted printing company, works to bring creative solutions to expand your audience. Turley Custom Media supports CTDEEP with the design, layout and editing of the Connecticut Boater's Guide, while managing the marketing and advertising sales to companies and organizations relevant to you, the reader.

Advertising revenue not only generates savings, it also lowers production costs, allowing CTDEEP to focus funding on what really matters - keeping Connecticut's waterways safe, clean and fun for all boaters!

We welcome your feedback or advertising interests. Please contact us at 800-824-6548 or ctboaters@turley.com.



PRESIDENT Keith P. Turley

GROUP PUBLISHER Natalee S. Roberts

ART DIRECTOR Deanna B. Sloat



24 Water Street, Palmer, MA 01069 800.824.6548 turley.com



79 Elm Street • Hartford, CT 06106-5127

www.ct.gov/deep

Affirmative Action/Equal Opportunity Employer

Katie S. Dykes, Commissioner

Dear Connecticut Boaters,

It is my pleasure to share with you the 2020 edition of the *Connecticut Boater's Guide*. This publication is packed with tips and tools for every type of recreational boater in our state – from paddling to yachting and everything in between. Whether you enjoy sailing, stand-up paddle boarding, jet skiing or cruising – there's something in here for you!

As you spend some time with this guide, you will find important information about Connecticut's boating laws and regulations, education requirements, and required safety equipment to ensure safe and enjoyable on-water excursions. The guide also highlights access points allowing boaters to easily locate public launches throughout the state so you can explore the many beautiful inland and coastal waterways of Connecticut.

This Boater's Guide also contains information on how to locate pumpout services. Be sure to follow the link to the mobile device-friendly pumpout map making it easier than ever to find and schedule a pumpout. I am excited to announce that four of the 24 pumpout boats operating in Connecticut are now zero-emission vessels powered by solar-electric energy. By using these innovative pumpout vessels, Connecticut boaters are supporting clean water AND clean air.

New this year for Connecticut boaters is the Aquatic Invasive Species Stamp program – the funds from which help combat aquatic invasive species in our waterways. On the following pages we have provided information about the stamp program and what boaters can do to prevent the spread of aquatic invasive species. Youth can also promote clean and safe boating to their peers through our popular Student Ambassador Program for middle- and high-school students. Details of the program can be found in this guide and if your school isn't already involved, please consider joining.

I hope you get out and enjoy Connecticut's waterways during the upcoming boating season. Remember to boat sober and always wear your life jacket. We'll see you on the water.

Sincerely,

Katie S. Dykes Commissioner

Table of Contents

CERTIFICATE & EDUCATION

Boats other than Personal Watercraft8
Exceptions8
Non-Resident Certificate Requirement
Reciprocity
Safe Boating Certificate or Certificate of Personal Watercraft Operation 10
Personal Watercraft (SBC or CPWO)10
Obtaining A Safe Water skiing Endorsement
Equivalency Examination
Purchasing or Printing Duplicate a Boating
Certificate (SBC or CPWO)
Temporary Certificate
Approved Boating Courses
Student Ambassador Program
Boating Education Assistant Program

REGISTRATION AND TITLING

Registration/Titling	18
Vessel Registration	18
Position of Registration Number and Validation Decals	19
Vessels Numbered by Other States and Reciprocity	19
Connecticut Now Titles Boats	19
Certificate to Be On Board	20
Taxability of Vessels and Trailers	20
Change of Address/ Change of Ownership/	
Change of Registration Status	20
Hull Identification Number (HIN)	20

BOATING REGULATIONS

Enforcement	. 21
Definitions of Terms	. 22
State and Federal Waters	. 22
Restricted Safety and Security Zones	. 22
Restricted Operating Distances and Speed Areas	22
Speed Regulations	. 22
Reckless Operation	. 22
Age Restrictions	. 22
Hazardous Conditions	. 23
Mooring to Buoys	. 23
Overloading	. 23
Riding on Decks or Gunwales	. 23
Diving and Underwater Operations	. 23
Waterski, and Parasailing	. 23
Wing-In-Ground (WIG) Vessel	. 24
Marine Event Permits	. 24
Marker (Buoy or Beacon) Permits	. 25
Abandoned Boats	. 25
Tubing Safety Tips	. 25
Personal Watercraft Restrictions	. 25
Boating Under the Influence (BUI)	. 26
Boating Accidents and Reports	. 26
Boat Disposal	. 27
Rules for Jet Packs and Flyboards	. 27




NEW CHANGES FOR 2020 - LOOK FOR TEXT IN RED











SAFETY EQUIPMENT

Connecticut Life Jacket and Personal Flotation Device (PFD) Laws	. 28
Fire Extinguishers	. 28
Ventilation	. 29
Visual Distress Signals	. 29
Disposal of Expired Pyrotechnical Visual Distress Signals (VDS)	. 29
Connecticut and U. S. Coast Guard Minimum Requirements	. 30
Mufflers (Noise Levels)	. 32
Backfire Flame Arrestors	. 32
Trailering Your Boat	. 32
Courtesy	. 32

LOCAL REGULATIONS, ACCESS & PUMPOUT INFO.

Map with Key	33-35
Prohibited Activities at Boat Launches	36
Facilities for Transient Boaters	36
Local Regulations and Public Boat Launches	37
Regulations by town	37-51

ENVIRONMENTAL AWARENESS

Prevent the Spread of Non-Native Species	52
Clean, Drain, Dry Method	52
How Can I Prevent the Spread	52
Aquatic Invasive Species (AIS)	53-54
Connecticut's Clean Boater Program	55
Boat Hull Maintenance	55
MARPOL Regulations	55
Marine Sanitation Devices (MSDs)	55
No Discharge Areas	55
Pumpout Facilities	55
2020 Tide Table - Old Saybrook	61
2020 Sunrise and Sunset Table	62
Aquatic Invasive Species Stamp	13

RULES & REGULATIONS

U.S. Aids to Navigation	56
Marker (Buoy or Beacon) Permits	56
The Sound Signals	56
Anchor Lights	56
High Speed Ferries	56
Navigation Lights (Underway)	57
Navigation Rules	57
Bridges - What You Need to Know to Go	58
Movable Bridges	59
Fines and Penalties	59
Homeland Security	60
Helpful Internet Addresses	60
Boating Accident Report Form	65-66

PADDLING AWARENESS









n most cases, Connecticut requires boat operators to obtain education and certification. This section will describe what is required.

Boats other than Personal Watercraft

Residents of Connecticut, persons owning real property in Connecticut, or persons with vessels registered in Connecticut must have either a Safe Boating Certificate or a Certificate of

Personal Watercraft Operation to legally operate any boat with a motor, or non-motorized sailboat 19 ½ feet in length or longer.

Exceptions:

• On inland waters of this state with a 10 horsepower limit and between one hour before sunrise and one hour after sunset, no certificate is required for a person operating an electric motor (rated at 106 lbs. of thrust or less). However, the vessel must be

If you want to attend an outstanding licensing class consider Connecticut Boating Certificates, LLC. Not only do our instructors have an expert level grasp on the Licensing course but also have backgrounds in Public Speaking, Coaching, and Teaching. There are hundreds of Testimonials that say what a great job the instructors do, how likable they are, and how they deliver the course with great energy.

Our Course keeps every student involved, interacting, and engaged. We want everyone to enjoy the experience rather than dread it. Let us help you build confidence during the class. Thoroughly understanding the material and developing the Proper Mindset are the keys to success on the exam which Connecticut Boating Certificates Students average 94.5 or better!

Most importantly, according to our surveys, "99.4 percent of our students said the class went by at a GREAT PACE, FAST, OR REALLY FAST!"...as we all know how important being timely is.

Students become a LIFETIME CLIENT of ours and are granted access to a private, client's only section of our website. We call it "THE HELM" and it includes yearly updates on Laws and Regulations and over 1500 pages of nautical information including books, publications, yearly statistics, digital charts of Long Island Sound, videos from the DEEP, links to some important web sites like NOAA, the United States Coast Guard and many others. Very popular is the Instructors Blog which includes re-caps of the more difficult concepts taught during the class.

Connecticut Boating Certificates provides PUBLIC CLASSES every Saturday and Sunday during the Boating Season (March through September) and offers PRIVATE LICENSING CLASSES yearly 7 Days a Week that can be conducted in your home, Club, Place of Business or even at our brand new facility in Southbury, CT

Please check our website as we are slated to offer the OFFICIAL COASTAL BOATER NAVIGATION ENDORSEMENT COURSE once a month starting this winter.

Visit www.connecticutboatingcertificates.com for all the details



PUBLIC COURSES

1-DAY CLASSROOM COURSE

Our highly reviewed Boating Licensing Course is approved by NASBLA, CT DEEP and recognized by the United States Coast Guard. Courses held at multiple locations in Connecticut.

Public \$85/student

PRIVATE COURSES

1-DAY PRIVATE COURSE

Conveniently offered 7-days a week. Held at your Home Place of Business or Private Clubs so that Groups, Family, and Friends can enjoy the same great Boating Licensing Course on a casual, comfortable, and private basis.

Our Sliding Scale makes this affordable for everyone

The 80 page COLOR Course Student Manual and access to our Clients-Only section of our web site is included

Email us info@connecticutboatingcertificates.com or Call Us at 1-800-832-7191

Rex Marine Center & Rex Boating Club

BOATING ON THE SOUND

1936-2018: Celebrating over 80 years of service to the Boating Community!



Rex Marine Center (RexMarine.com) is the all-encompassing boating resource for the seasoned boater as well as beginners new to the water. Rex truly has "Everything for Boating," offering new boats by Tidewater and Formula, as well as preowned boats, factory-trained technicians for expert servicing of all boats up to 50', indoor and outdoor winter storage, summer dockage, and Valet Rack Service. Rex also has the area's best Marine supplies store and Parts Dept, the latest electronics, and a large selection of Mercury and Zodiac Inflatable Boats. Rex is also a dealer for Mercury and Yamaha Outboard Motors, and for Formula Boats & Yachts. You will not find a more helpful, friendly, knowledgeable crew anywhere.



The Rex Boating Club is the Ownership Alternative that offers you the opportunity to have a fleet of top quality 23' and 25' bowrider and centerconsole boats at your disposal. The boats are always clean and fueled; waiting for you to turn-the-key and hit the water. At a fraction of the cost of ownership, RBC membership includes a Safe Boating class and private on-water orientation with a licensed Captain. Established in 2005, the Club enables you to enjoy the best of boating, and is especially helpful if you are considering buying a boat and want onwater experience to help you make the best choice.

When you are ready to buy that boat, your friends at Rex will make it easy.

Located at 144 Water Street in South Norwalk, CT, Rex Marine Center and the Rex Boating Club are dedicated to giving you the best boating experience on beautiful Long Island Sound. With decades of know-how and a passion for helping you enjoy your times on the water, Rex Marine Center and the Rex Boating Club truly are your friends in the boating business. We help you connect with those you care

For more Rex Marine Center information, call 203-866-5555. The Rex Boating Club can be reached by contacting the Founder & Managing Member, Bill Gardella, at 203-984-1278 or Bill@Rexmarine.com



THE OWNERSHIP ALTERNATIVE

RexBoatingClub.com

Don't let another summer slip awaymake this the year you become a boater!

Multiple Membership Options | Instructions Included No Experience Needed | Boating So Easy!

Chaparral, Cobalt, Tidewater & Grady-White boats

203-984-1278




Rex Marine.com

Full-Service Marina • Valet Rack Service New & Pre-owned Boat Sales • Ships' Store & Parts

> TIDEWATER → FORMULA → MERCURY MERCRUISER → VOLVO-PENTA → YAMAHA 203-866-5555

CERTIFICATE & EDUCATION



registered.

 A person who has a valid operator's license issued by the United States Coast Guard does not require a Safe Boating Certificate to operate a vessel other than a personal watercraft. They must have the original license on board the recreational vessel on which they are operating.

Non-Resident Certificate Requirements

Connecticut recognizes a valid Certificate of Personal Watercraft Operation for operating a personal watercraft that is issued by a reciprocal state (NY, MA, RI or NH) for a non-resident even if they own real property in CT. Once a person holding a certificate from a reciprocal state makes CT their permanent residence, he or she must obtain a CT boating certificate within 90 days of becoming a CT resident.

Personal watercraft operators MUST have a recognized Certificate of Personal Watercraft Operation to operate legally.

Reciprocity

The Connecticut Safe Boating Certificate and the Certificate of Personal Watercraft Operation are accepted in many states. Connecticut recognizes on our waters, certificates from Massachusetts, New Hampshire, New York and Rhode Island and is expanding our reciprocity with other states (check our website for changes). If you are boating in another state, check with that state first. Adherence to Connecticut state law remains the responsibility of the boater.

New Connecticut residents: Any person changing their residence from a reciprocal state to Connecticut may use their reciprocal boating certificate in Connecticut for only 90 days after becoming a resident. Any time during those 90 days that

person may use their certificate as evidence that they meet Connecticut's boating education requirement, and may purchase a Connecticut boating certificate.

Safe Boating Certificate or Certificate of **Personal Watercraft Operation**

A Safe Boating Certificate (SBC) will allow an individual to operate any recreational vessel, except a personal watercraft on Connecticut's waters. In order to meet the requirements for a Safe Boating Certificate (SBC), an individual must:

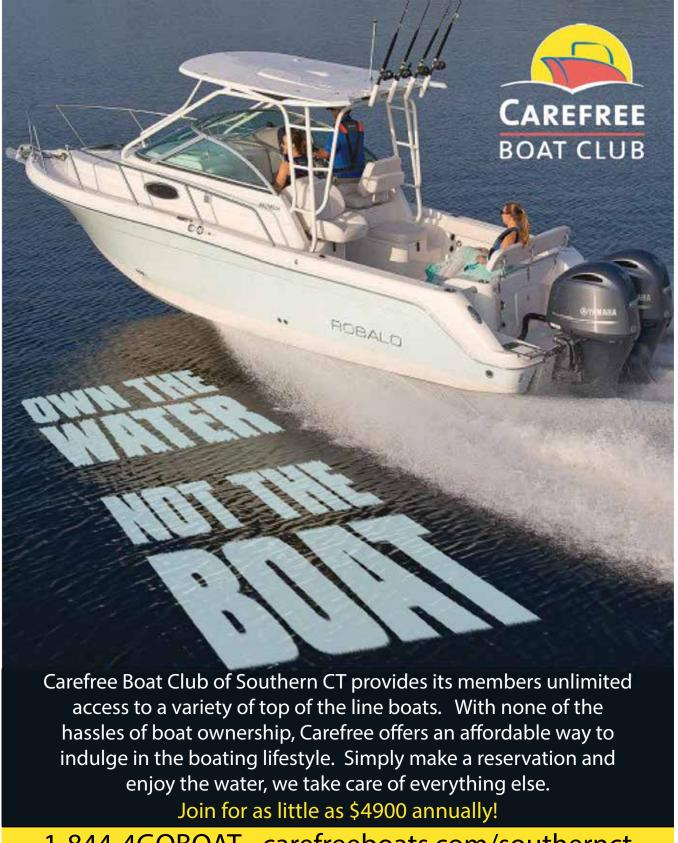
- Pass an approved basic boating course; or
- Pass the DEEP's Equivalency Examination.

A Certificate of Personal Watercraft Operation (CPWO) allows an individual to operate any recreational vessel including a personal watercraft. In order to meet the requirements for a Certificate of Personal Watercraft Operation (CPWO), an individual must:

- Pass an approved combination basic boating/personal watercraft course: or
- Pass an approved basic boating course and an approved 2 1/2 hour personal watercraft course; or
 - Pass the DEEP's Equivalency Examination.

Note: Save the diploma from the course/exam you took for your records. You may need it to apply for your Safe Boating Certificate in person.

Any person possessing a Safe Boating Certificate (SBC) or a Certificate of Personal Watercraft Operation (CPWO) must have the certificate on board at all times while operating a vessel. A



1-844-4GOBOAT • carefreeboats.com/southernct

CONNECTICUT COASTAL BOATER ENDORSEMENT PROGRAM

Boaters may obtain a Coastal Boater Endorsement for their Safe Boating or Personal Watercraft Certificate by completing a course in coastal navigation. This class is above and beyond what is taught in a basic boating course which provides an introduction to boating safety. A navigation course is especially critical for coastal boaters. Some topics include longitude/latitude, time, distance, speed calculations, chart plotting, GPS and more. After successful completion the endorsement will be printed on your certificate. For such classes, select Boating Education/Certification/Videos on our website, and click on the Connecticut Coastal Boater Endorsement Program.

certificate is valid for the life of the person to whom it is issued and may be issued regardless of age. (See page 22, Age Restrictions for operating boats with engines greater than 10 horsepower and personal watercraft). The certificate may be suspended upon conviction of operating under the influence of alcohol or drugs.

Boaters! Get Legal In One Day

Connecticut law requires the operator of any registered boat and/or personal watercraft to carry a Connecticut Safe Boating License.

Get Your CT Safe Boating/ Personal Watercraft Certificate in

ONE DAY

PRIVATE CLASSES

Instructor, Krista Karch will come to your home, office, or club at a time and date that is convenient for you. Please call for pricing.



Instructor, Krista Karch

A B Sea Safe Boating

Krista Karch

Essex, Connecticut • 860-532-0490 Krista@abseaboating.com • www.abseaboating.com

Approved by: State of Connecticut • NASBLA • US Coast Guard



PWC only

Any person operating a personal watercraft must possess either a Certificate of Personal Watercraft Operation issued by Connecticut or a certificate issued by a state with a reciprocal agreement with Connecticut. Connecticut recognizes certificates from MA, NH, NY, and RI for use upon our waters (see page 10, Reciprocity).

Obtaining a Safe Water Skiing Endorsement

On October 1, 2015, new water skiing laws took effect in Connecticut. In order to operate a vessel or personal watercraft on Connecticut waters that is towing a skier, tube, or has anyone riding the wake of the vessel, you must:

- 1. Be age 16 or older and
- 2. Have a valid boating certificate from either Connecticut, a state that has a reciprocal agreement with Connecticut, or (for boats only) a U.S. Coast Guard operator's license and
- Possess a Connecticut Safe Water skiing Endorsement. Boaters, who obtained one of the above certificates prior to October 1, 2015, do not need to take any action.

The Safe Water skiing Endorsement is now part of all courses leading to a Connecticut boating certificate. Boaters who successfully complete an approved DEEP boating class after October 1, 2015, will automatically receive a Safe Water Skiing Endorsement on their CPWO. Safe Water Skiing Endorsements cannot be issued to boaters holding a temporary SBC or CPWO.

Boaters who obtain a certificate or license from a reciprocal state or the US Coast Guard after October 1, 2015, can obtain a Safe Water skiing Endorsement through an online course and the Sportsmen's Database.

Visit www.ct.gov/deep/waterskiendorsement for

additional information regarding the Safe Water Skiing Endorsement and the online course.

Equivalency Examination

The DEEP's Equivalency Examination is a multiple choice test designed for the experienced boater to qualify for a Certificate of Personal Watercraft Operation. However, the exam may only be attempted once and the DEEP recommends that all boaters take a class to ensure they are up-to-date with current boating laws.

How do I apply? Examinations are offered only by the DEEP. Applications to register for the examination are available on the DEEP website or by calling the DEEP Boating Division. The examination fee is \$75.00.

Purchasing or Printing Duplicate a Boating Certificate (SBC or CPW0)

Connecticut Boating Certificates are now part of the Online Sportsmen Licensing system. Boaters will use this system to purchase or reprint their certificates. If you are new to DEEP Sportsmen Licensing, you will be given a Connecticut Conservation ID number during the registration process. This ID number is a unique number that is assigned to you and will

be used for many of the DEEP products available for online purchasing and/or reprinting.

The Boating Division strongly recommends that you create an account and obtain a Conservation ID number before starting any boating certification course.

To create an account and obtain your Conservation ID number go to https://ct.aspirafocus.com/InternetSales/

To obtain a boating certificate

- Take an approved boating safety course. You will need to provide your instructor/course provider with your Conservation ID number, name (as it was entered when registering for a Conservation ID), and birth date.
- About three days after successfully completing your course, log back onto the Online Sportsmen Licensing System and follow the instructions to purchase your certificate. Currently there is a onetime fee of \$50 for a boating certificate.
- Print your certificate, which is your official document.
- After signing it, you must carry it whenever you operate your vessel.
- You can reprint your certificate at any time by logging back into the system or by visiting a participating license vendor.

New for 2020- Aquatic Invasive Species Stamp- Public Act No. 19-190

Effective January 1, 2020- An Aquatic Invasive Species fee will be added to Connecticut vessel registrations and boaters with out of state registrations must obtain an AIS Stamp prior to boating in inland waters.

What is the AIS Stamp?

A \$5 fee, as indicated on Connecticut vessel registration renewals, to fund invasive species grant projects. The registration validation decal will serve as your AIS stamp.

Do out of state registered vessels need an AIS Stamp?

Anyone intending to operate an out of state registered vessel, on inland waters, must purchase an annual Invasive Species Stamp. Invasive Species Stamps may be purchased through the Sportsmen Licensing System-www.ct.aspirafocus.com/InternetSales/Sales. While on inland Connecticut waters, you are required to carry this document on the vessel.

What does this fee go towards?

Collected funds will go into the Connecticut Lakes, Rivers, and Ponds Preservation account. These funds will be used for projects involving the restoration and rehabilitation of lakes, ponds, and rivers, treatment to control AIS and cyanobnacteria, and education and outreach programs to promote AIS awareness and in Connecticut lakes, rivers and ponds.

What other ways can I contribute?

-Follow the Clean, Drain, Dry method, as described on page 52, whenever you are boating.

For more information about the AIS Stamp or invasive species, visit www.ct.gov/deep/invasivespecies

CERTIFICATE & EDUCATION

Duplicate Certificate

You can print a free duplicate certificate at any time by logging onto https://ct.aspirafocus.com/InternetSales/(Online Sportsmen Licensing system). Log in using your Date of Birth and Conservation ID number. Select "Click here to reprint your license." This is free of charge. If you cannot find yourself, please contact the Boating Division at 860-434-8638.

Temporary Certificate

If you purchase and register a new or used boat other than a personal watercraft in your name, and do not have a Safe Boating Certificate, you may apply for a Temporary Safe Boating Certificate. It is valid for three months from the date of vessel registration. Within that time, you are encouraged to obtain a permanent Certificate of Personal Watercraft Operation.

If you purchase and register a new or used personal watercraft in your name and do not qualify for a Certificate of Personal Watercraft Operation, you may apply for a Temporary Certificate of Personal Watercraft Operation after you have taken an approved 2 1/2 hour personal watercraft course. The temporary certificate is valid for three months from the date of vessel registration. Within that time, you are encouraged

to obtain a permanent Certificate of Personal Watercraft Operation.

Where do I apply? Apply in person at any DEEP Processing Office. See page 4 for locations and hours.

What do I bring? For the Temporary Safe Boating
Certificate bring your original registration (in your name
because the Temporary Certificate is issued to the person
whose name is on the registration), a photo ID and a \$50.00
fee. For the Temporary Certificate of Personal Watercraft
Operation, you additionally need proof of successful completion
of an approved 2 1/2 hour personal watercraft course.

Note: This fee is in addition to your permanent boating certificate and no person shall be issued more than one Temporary Certificate during his or her lifetime.

Approved Boating Courses

There are two types of DEEP approved basic boating courses offered throughout the state. They are the full eighthour SBC/CPWO combination course for new boaters and the 2 ½ hour Personal Watercraft course needed to upgrade to a CPWO from an SBC or obtain a temporary CPWO. DEEP approved courses are offered by the DEEP, non-profit







BOCA OYSTER BAR

www.bocaoysterbar.com



Stunning Water Views & England Fare



Happy Hour Every Weekday 3:00pm - 6:00pm



THE MARINA

www.bridgeportharbormarina.com



New State of the Art Concrete Floating Docks for Vessels up to 250'



Direct Access to Long Island Sound



Docking Assistance with Experienced Attendants



BOATWORKSwww.bridgeportboatworks.com



Full Service Boatyard: Repair Refit Refurbish



200 Ton Travel Lift

NOW OPEN









10 East Main Street - 1st Floor • Bridgeport, CT • 06608 203-330-8787 • rd@bridgeportharbormarina.com • VHF CH 09

CERTIFICATE & EDUCATION



organizations and for profit companies. All DEEP approved boating classes must meet the same standards and time requirements regardless of which organization teaches the class.

DEEP sponsored combined basic boating and personal watercraft classes are offered at most community colleges and many other locations around the state. For information concerning the dates, times and locations of DEEP classes, visit our website **www.ct.gov/deep/boatingclass** or call 860-434-8638.

Note: A list of DEEP approved non-profit and for-profit organizations teaching classes can be found on the website as well.



Student Ambassador Program

The Department of Energy and Environmental Protection - Boating Division is happy to announce that the Student Ambassador program will be continuing this school year. The Student Ambassador Program provides middle and high school students an opportunity to teach their peers about safe boating. The program may fulfill a senior year or school community project requirement.

Becoming a Student Ambassador is a simple process. Participating schools appoint a maximum of three students to be a DEEP Student Ambassadors for their school, submit their name(s) to the Boating Division, and the Boating Division provides support to the student to successfully complete a boating safety project. Once projects are completed, the Student Ambassador's work is displayed at their school, and the student receives a certificate from the Commissioner of the DEEP.

Launched in 2015, the Student Ambassador's projects were also on display at the Legislative Office Building. Students walk away with a sense of pride for being selected, providing information to their peers and acquire a valuable distinction for their resumes.

For more information and how to participate, contact Jerry Desmond at 860-447-4350 or email to jerry.desmond@ct.gov.

CERTIFICATE & EDUCATION

Boating Education Assistant Program

In 2003, the state stopped charging boaters to park at boat launches after finding it was not cost effective. The Boating Division, instead, invested its resources to provide a valuable service known as the Boating Education Assistant Program.

Boating Education Assistants (BEA) perform the following duties:

- Conduct Vessel Safety Checks;
- Show boaters how to prevent the spread of aquatic invasive species;
- Discuss clean boating techniques;
- Encourage boaters to pledge to be Clean Boaters;
- Assist with parking;
- Help keep the launches clean; and
- Provide a friendly face at the launch.

If you encounter one of our BEAs, take them up on their offer for a safety inspection - it could save your life. Pledge to be a Clean Boater and receive a free spill kit. To schedule a safety check, call Jerry Desmond at 860-434-8638.

If you are interested in becoming a BEA, look for open positions posted on the DEEP website in early Spring.

Useful Forms Available on the DMV Website

AU-463 - Motor Vehicle and Vessel Gift Declaration

B58 - Change of Address - For Individuals|For Organizations

B96 - Correction of Information For Vessels

B148 - Vessel Registration Application

B203 - Vessel Ownership Affidavit

B220 - Documents Required for Vessel Registration


B229 - Commercial Fishing Affidavit

H31 - Bill of Sale

J23V - Vessel Copy Records Request

https://portal.ct.gov/DMV







or visit https://portal.ct.gov/DMV/Watercraft/Watercraft/

helpful-tip/helpful-tip-boats.

When you purchase a vessel, you are responsible for seeing that it is registered. The Department of Motor Vehicles

Vessel Registration



Position of Registration Number and Validation Decals

The Registration Number must be at least three inches high, contrasting in color to the hull background and in block form. It must be painted on or attached to both the port and starboard bow of the vessel and positioned so it is visible and legible from at least 100 feet away. The registration number must read from left to right on both sides of the vessel. A Validation Decal must be placed two inches to the right of and in line with the assigned registration number. No other letters, numbers or validation decals (other than the current ones) may be displayed.

Vessels Numbered by Other States and Reciprocity

Documented vessels and vessels numbered by another state which are moored, docked or operated more than 60 days in Connecticut in any calendar year, must obtain a Connecticut Certificate of Decal from DMV and display a current Connecticut validation decal (but not a Connecticut registration number) on both sides of the bow. In addition, the owner must acquire a boating certificate that is recognized by Connecticut in order to operate the vessel on Connecticut waters. Connecticut boat users should check and obey local laws when operating in other

Note: Every entity leasing, renting or otherwise providing slips, dock space, dry storage, or moorings for vessels not registered in Connecticut is required to maintain a list of such vessels. Transient vessels need not be listed. The list must be available during normal business hours for inspection by any boating law enforcement officer. The rules for information collected differ slightly for those entities that provide such space by lease and those that provide such space by membership. If you have any questions, please contact the Boating Division regulatory section at 860-434-8638. (CGS Section 15-150a)

Connecticut Now Titles Boats

As of January 1, 2016, all motorboats and all sailboats 19.5 feet in length or longer are required to be titled through the

- Department of Motor Vehicles IF:
- They have a model year or construction date of 2017 or later; and
- They are registered in Connecticut where Connecticut is identified as the state of principal use; and
- They are NOT documented with the United States Coast Guard or titled in another state.

The fee for titling a vessel is \$25.00.

For more information, go to our website www.ct.gov/deep/boating and click on Boat Registration/Abandoned Boats button

REGISTRATION & TITLING

Certificate to Be On Board

A Certificate of Number or Certificate of Decal must be on board the vessel whenever the owner or any person authorized by the owner is aboard, except that rented boats may carry a rental agreement in lieu of a certificate.

Taxability of Vessels and Trailers

As a general rule, when a Connecticut resident or an individual who maintains a place of abode in Connecticut buys a vessel or trailer, Connecticut sales or use tax is due. The sales tax will be 6.35% of the purchase price for vessels and trailers used for transporting a vessel **with a purchase date before July 1, 2018**. Vessels and trailers used for transporting a vessel **purchased on or after July 1, 2018** will be charged a tax rate of 2.99 percent.

Out-of-state residents or nonresident entities that have purchased a vessel with the intent of using it in Connecticut waters must pay a Connecticut use tax. This Connecticut use tax liability must be reported on the "Individual Use Tax" line of the purchaser's Form CT-1040 NR/PY Connecticut Nonresident Income Tax Return. This use tax can be offset by documenting that sales or use tax has been properly paid to another state or municipality.

For Further Information: Call the Department of Revenue Services during business hours, Monday through Friday:

1-800-382-9463, or 860-297-5962 TTY, TDD and Test Telephone users only may transmit inquiries anytime by calling 860-297-4911.

Change of Address/ Change of Ownership/ Change of Registration Status

If you change your address or sell or otherwise dispose of your vessel, you must, within 15 days and in writing, notify the Department of Motor Vehicles, Marine Vessel Section, 60 State St., Wethersfield, CT 06161. In the case of an address change, keep your Certificate of Number on the boat after updating the address on the back of the certificate. We recommend that you send the notification by certified mail and keep a copy of the cancellation along with any receipts from the post office.

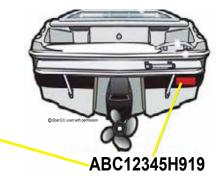
Hull Identification Number (HIN)

The Hull Identification Number (HIN) is a unique, 12 or 14 character string assigned by the manufacturers to vessels built after 1972. HINs identify one vessel from another. The HIN is usually found on the starboard side of the boat's transom. The HIN should be recorded by the owner and put in a place other than the boat in case warranty problems arise or the vessel is lost or stolen. Owners of registered vessels manufactured after October 1, 1972, that do not have a HIN should call the Boating Division at 860-434-8638.

CHECK YOUR HIN!

If your boat was made after 1972 then the Hull Identification Number (HIN) on your registrations MUST match the HIN on your boat or you may have some explaining to do if checked by law enforcement.





The HIN is typically located on the OUTSIDE of your boat, on the upper right hand corner of the transom. If your boat doesn't have a transom, like a canoe or kayak, then the number will be at the rear of the vessel, on the starboard (right hand) side, near the toprail. If your boat is a pontoon or catamaran, check the back of the starboard pontoon, or aftmost crossmember.

If needed, HIN corrections can be made with the DMV using the DMV form B-96. Be prepared to provide photographs or rubbings as proof of the actual number.



Enforcement

Several law enforcement agencies enforce Connecticut's state statutes, regulations and federal navigational laws. Within their respective jurisdictions, the United States Coast Guard, state conservation police officers, municipal police officers, town marine officers, lake patrolmen and POST-certified harbormasters are empowered to enforce federal, state and local boating regulations. These enforcement officers have authority to stop and board boats to check for compliance with federal or state law or to search without warrant.

State and federal boating laws specify which vessels are allowed or required to display flashing lights. There are four kinds of flashing lights to which you should pay special attention.

Law enforcement vessels engaged in enforcement activities will likely display a flashing blue light or audible signal. Flashing blue lights or sirens are not allowed on any other vessels. Because of this, vessel theft alarms must be designed in a manner so that it cannot be confused with an ordinary warning signal or siren.

Vessels engaged in government sanctioned public safety activities. such as fireboats and certain commercial assistance vessels will use alternating flashing red and yellow light signals. An example of a commercial vessel displaying alternating flashing red and yellow light signals is a commercial assistance towing vessel that is assisting a disabled vessel.

High speed ferries, submarines and air cushion vessels (hovercraft) display flashing yellow lights as part of the their required navigation lights. Also, a barge, when being pushed in front of or towed alongside a work vessel, will display a flashing yellow light on the bow and near its centerline. Finally, a Wing-In-Ground (WIG) vessel will use a high-intensity flashing red light when taking off, landing and in flight near the surface.

If you are being approached by a law enforcement or rescue vessel using flashing blue lights or alternating flashing red and yellow lights or an audible signal, you are required to:

- 1. immediately slow to a speed just sufficient to maintain steerage
- 2. alter course within your ability to not inhibit or interfere with the law enforcement or fire rescue vessel; and,
- 3. unless otherwise directed by an officer, proceed at a reduced speed until beyond the area of operation of the law enforcement or fire rescue vessel.

If you willfully or negligently obstruct or delay a law enforcement or fire rescue vessel answering an emergency call or pursuing a fleeing law violator, you may be fined up to \$200.

If a vessel operator passes within 200 feet of a stationary law enforcement vessel using its lights and audible signal or a fire rescue vessel using its lights, the vessel operator is required to slow the operator's vessel to Slow-No-Wake speed until it is more than 200 feet away from the law enforcement or fire rescue vessel. If someone fails to slow as required, the offender shall be subject to a fine of between \$50 to \$200.

Definitions of Terms

The following definitions will prove useful in understanding the rules and regulations related to boating.

Regulated Navigational Area. Water area within a defined boundary for which regulations for vessels navigating within the area have been established under 33 CFR Part 165.

Restricted Visibility. Conditions in which visibility is restricted by fog, mist, falling snow, heavy rainstorms, sandstorms or any other similar causes.

Safety Zone. A water area, shore area, or water and shore area to which, for safety or environmental purposes, access is limited to authorized persons, vehicles or vessels. The Commissioner of the Department of Energy & Environmental Protection is authorized to create temporary safety zones for a period not to exceed 72 consecutive hours, unless an emergency warrants otherwise.

Security Zone. An area of land, water, or land and water, which is designated under 33 CFR Part 165 by the United States Coast Guard for such time as is necessary to prevent injury or damage to the area or to secure the observance of the rights and obligations of the United States.

Slow-No-Wake. A vessel shall not produce more than a minimum wake and shall not attain speeds greater than six miles per hour over the ground unless a higher minimum speed is necessary to maintain steerageway when traveling with a strong current. In no case shall the wake produced by the vessel be such that it creates a danger or injury to persons, or will damage vessels or structures of any kind.

State and Federal Waters

Federal Waters. Navigable waters of the United States, as defined by 33 CFR 2.36(a), within the territorial limits of the state.

State Waters. All waters within the territorial limits of the state except federal waters.

Waters of state. All waters, including federal waters, within the territorial limits of the state.

Underway. When a vessel is not moored, anchored, made fast to the shore, or aground.

Restricted Safety and Security Zones

No person shall operate, allow the operation of a vessel, or anchor any vessel on the waters of the state within a safety or security zone or a regulated navigational area.

Restricted Operating Distances and Speed Areas

No person shall operate a vessel or cause a water skier to pass within one hundred feet of a flag, buoy or other device, marking the location of an underwater swimmer or diver.

No person shall operate a motorboat, excluding a personal watercraft, at a speed in excess of Slow-No-Wake within 100 feet of shore, or a dock, pier, float or anchored or moored vessel, unless taking off or landing a water skier.

No person shall operate a personal watercraft at a speed in

excess of Slow-No-Wake within 200 feet of shore, or a dock, pier, float or anchored or moored vessel, unless taking off or landing a water skier.

When within 100 feet of buoys marking a restricted swimming area or boat access area, vessels shall be operated at Slow-No-Wake.

Speed Regulations

When no limits are posted, operate the boat so it will not endanger others. The boat must be able to stop safely within the clear distance ahead. When passing near marinas, fishing areas, swimming areas, a vessel at anchor, or similar places, reduce speed. Operators are responsible for damage caused by their wakes.

In Connecticut, speed is limited by law for certain conditions and areas. Comply with posted regulatory signs and the regulations printed within this chapter.

Every vessel must, under crowded conditions or in reduced visibility, slow down and operate with careful regard for existing circumstances and conditions. Actions such as speeding in confined or restricted areas or skiing at prohibited times or in restricted areas can also be construed as reckless or negligent operation.

Reckless Operation

Reckless operation is the failure to exercise the degree of care necessary to prevent endangering another person or their property.

Age Restrictions

No person under the age of 12 may serve as the observer for a vessel engaged in water skiing.

No person under the age of 12 may operate a vessel that is propelled by greater than 10 horsepower unless accompanied by a person who is at least 18 years of age and who has a SBC or CPWO.

Every person under the age of 13 must wear a USCG approved PFD when the vessel they are aboard is underway, unless that person is below deck or in an enclosed cabin.

No person under the age of 16 may operate a PWC or a JAV. (Note exception.)

No person under the age of 16 may operate a vessel that is engaged in recreational towing activity, such as water skiing or tubing.

Age Restrictions - Exceptions

A person under the age of 16 may be permitted to operate a vessel, other than a personal watercraft, without first obtaining a SBC or CPWO only when under the direct onboard supervision of a person at least age 18 who has had a boating certificate for at least two years.

A person under the age of 16 may be permitted to operate a PWC after obtaining a CPWO only when under the onboard supervision of a person at least age 18 who has a CPWO.

Age Restrictions, Underage Operation - Owners Held Responsible

Owners who knowingly permit an underage person to operate their vessel in violation of these rules may be held accountable for the actions of the underage person.

Hazardous Conditions

Enforcement officers can terminate a voyage and require the operator of the vessel to return to the nearest mooring if they discover a hazardous condition onboard. The operator must then correct this condition before proceeding on his or her way.

Mooring to Buovs

The only buoys you are permitted to moor to are mooring buoys. Mooring to a navigation buoy or other aid to navigation or regulatory marker is illegal.

Overloading

Never overload your boat with passengers or cargo beyond its safe carrying capacity. Capacity labels are required on all vessels less than 20 feet manufactured after 1972, and are affixed by the manufacturer. Connecticut law forbids altering, defacing or removing the plate.

Riding on Decks or Gunwales

While underway in a vessel under power, do not ride on the bow, gunwale, transom, or in any position which is obviously dangerous. Riding on or hanging over the bow can interfere with stability and may restrict the operator's visibility. No operator of a vessel under power shall allow any person to be on a decked-over bow of such vessel while underway unless the bow of the vessel is equipped with a handrail that encompasses the bow, and all persons on the bow are inward of such handrail. On vessels under power with open bows not decked-over, no operator shall allow any person to sit or stand on the gunwale at the bow of the vessel while underway. These provisions shall not apply to persons in or on the bow of vessels engaged in anchoring, mooring, or docking activities, and when the vessel is proceeding at a dead slow speed.

Diving and Underwater Operations

In Connecticut, anyone involved in underwater swimming or diving is required to display a clearly visible red flag with a white diagonal stripe. The flag must be two-sided, not less than 13 inches high and 15 inches long. The white diagonal stripe must be reflectorized if the flag is to be used at night. It is extremely dangerous and a violation of the law for a diver to surface or swim more than 50 feet from this flag. No more than four divers may use the same diver flag unless it is displayed from a boat, in which case the number of divers must be limited to the legal capacity of the boat.

The blue/white ALPHA flag is also used to show underwater operations from a vessel in federal waters. It may be used in addition to the state's diver down flag. Boaters must not come

within 100 feet of the dive flag.

It is illegal to snorkel or SCUBA dive from a state boat launch.

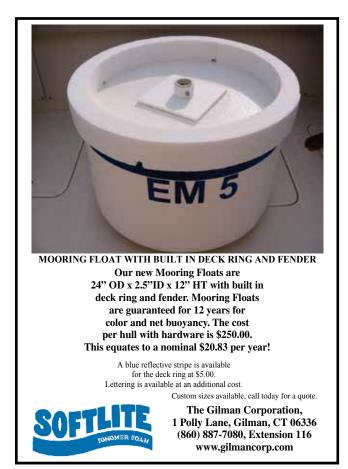
Water Skiing and Parasailing

In Connecticut, the definition of water skiing includes the towing of any person behind a vessel under power whether or not they are attached by a rope or any other means. This definition includes all towed water sports including water skiing, tubing, wakeboarding, wakesurfing, etc.

Effective October 1, 2015, in order to operate a vessel that is engaged in tubing or water skiing you must; (1) be at least 16 years old; (2) hold a valid U.S. Coast Guard-issued vessel operator license or a valid boating certificate issued by CT, MA, NH, NY or RI; and (3) have a CT Safe Water Skiing Endorsement issued by DEEP.

Exception: If, prior to October 1, 2015, you obtained a valid license issued by the USCG or a valid boating certificate issued by CT, MA, NH, NY or RI, you are not required to have a Safe Water Skiing Endorsement. Persons who are younger than 16 years of age, or who do not have a valid license issued by the USCG or a valid boating certificate issued by CT, MA, NH, NY or RI, are not eligible to operate a vessel engaged in tubing or water skiing.

Persons who obtain one of the above described certificates from



a State that has a reciprocal agreement with Connecticut or a U.S Coast Guard License, after October 1, 2015, will be able to obtain the required Safe Water Skiing Endorsement through an online Safe Water Skiing Course. The link to the course is **www.ct.gov/deep/waterskiendorsement.**

The online Safe Water Skiing Course will provide the education portion free of charge. If a student wishes to take the examination, which would result in being eligible to receive the Connecticut Safe Water Skiing Endorsement, a fee may be imposed.

The operator of the vessel and the water skier are responsible for operating in a manner which does not harm or strike another person or vessel. Water skiing is forbidden between 30 minutes after sunset until sunrise or when visibility is restricted to less than 100 yards.

Boats and Personal Watercraft (PWCs) are subject to different near-shore, slow-no-wake restrictions; except for the purpose of allowing a water skier to take off or land, boats may not exceed Slow-No-Wake within 100 feet of shore and PWCs may not exceed Slow-No-Wake within 200 feet of shore. This means that, depending on the type of vessel that is being operated, a waterbody (or portion of waterbody) may simply be too narrow to legally waterski or go fast.

The operator of the boat is required to have a responsible observer at least 12 years of age facing the skier to assist the operator and monitor the progress of the water skier. The water skier, the observer, and the boat operator should practice and use hand signals for communication.

In Connecticut, water skiers are required by law to wear a U.S. Coast Guard approved personal flotation device (life jacket) while engaged in water skiing, except for those skiers who are engaged in barefoot water skiing and are wearing a specifically designed "barefoot wetsuit" and those skiers who are engaged in trick water skiing and are wearing standard double trick skis at least eight inches wide and not over 46 inches long, and being towed at not more than 20 mph using a tow rope longer than 50 feet long. A life jacket must be made readily available aboard the tow vessel for each skier electing not to wear one under the above exceptions. Ski belts and inflatable life jackets are not permitted.

The maximum length of a towline measured from the tow post to the water skier's tow handle is 100 feet. No elastic component may be part of the towline. Towing of a person or persons on an inner tube without handholds is prohibited.

Except when the vessel is engaged in towing a water skier and at least one person onboard the vessel is using it for training purposes, the rigid metal tow pole, often used for barefoot skiing, may either be removed from the boat or must be dismantled or folded and placed inside of the gunwale and parallel to the center line of the boat.

Kite-skiing and parasailing are prohibited anywhere water skiing is prohibited or subject to special regulations. Kite-skiers and parasailers shall not fly over or under obstructions such as utility lines and bridges; nor shall they fly over dams, locks, docks, launching ramps, swim areas, marinas or congested areas.

Self-propelled waterskis and surfboards, and remote control devices which tow water skiers, are prohibited in Connecticut.

All waterski jumps and slalom courses require a permit. Contact the Boating Division or visit **www.ct.gov/deep/boating** for information.

A quick summary of the water skiing and parasailing section:

- Boaters operating a boat while engaged in towed water sports must carry their endorsement.
- Boaters may not waterski or operate the towing vessel so as to endanger persons or property.
- The number of persons in a towing boat plus the number of persons being towed may not exceed the legal capacity of the boat, except by Marine Event Permit.
- Police may terminate the water skiing activity of a given vessel for the remainder of a given day if anyone on or being towed by that vessel violates water skiing regulations.
- Two water skiing violation convictions in one year will mean the loss of endorsement for the remainder of that year and the year that follows. Restoration is available only upon completion of the suspension period and passing the water skiing class.
- Teak surfing and platform dragging is prohibited.
- Violation of this section is now an infraction.

Wing-In-Ground (WIG) Vessels

A wing-in-ground (WIG) effect vessel must be approved by the DEEP before operating recreationally and by the U.S. Coast Guard before operating for commercial or for research purposes.

Marine Event Permits

On state waters, all marine parades, regattas, races, tournaments, fireworks over water, exhibitions, or other activities requiring exclusive use of a portion of a water body, use of a state boat launch, or modification or suspension of any laws or regulations require a permit issued by the DEEP. Applications must be received by the DEEP Boating Division at least 45 days prior to the event.

For details visit the DEEP website **www.ct.gov/deep/boating** and select "Laws / Requirements / Permits".

NOTE: If your event is on tidal waters, contact the USCG Sector Long Island Sound Marine Events Coordinator by phone: (203) 468-4565 or Email: D01-SMB-SECLISSPWMarineEvents@uscq.mil

Marker (Buoy or Beacon) Permits

All markers (buoys or beacons) other than a diver's flag require a permit from the DEEP. This includes markers placed for swim areas, speed zones, navigation, information, and water ski courses or jumps. Visit the DEEP website at www.ct.qov/deep/boating and select "Laws / Requirements / Permits" for more details.

Abandoned Boats

If your boat is missing, report it to the police and check the Abandoned Boat website www.ct.gov/deep/abandonedboats in case it has been found and posted as abandoned.

If you find an abandoned vessel free floating and unattended you must contact law enforcement to report the find - it may be the only clue that an emergency is underway. Move the vessel only after law enforcement gives you permission. Under the law a boat is abandoned when it is:

- Free floating and unattended for more than 24 hours;
- Left on property without permission for more than 24 hours;
- Left at a mooring without payment;
- · Left at a commercial facility for over a year without full payment; or,
 - Improperly registered and left on the waters of the state. If you are dealing with an abandoned boat:
 - · Submit a Notice of Abandoned Vessel to the Commissioner

along with a \$20 processing fee

- · Wait 45 days
- · If the owner does not collect the boat in 45 days, you will be issued a Notice of assumed Ownership. You can then do what you wish with the boat.

The abandoned boat process is a closed process. Only the legal owner of an abandoned boat can "claim" an abandoned boat from the table listed on the abandoned boat website.

The fine for abandoning a boat is \$440.00, and under the abandoned boat law the last registered owner can be held liable for all costs associated with processing the abandoned boat.

To help avoid possible fines, cancel your registration in writing within 15 days of selling or destroying your registered boat. It's the law! Send a cancellation note under your signature to the DMV Marine Vessel Section, 60 State Street, Wethersfield, CT 06161.

Complete instructions, rules, and necessary forms are available online at www.ct.gov/deep/abandonedboats.

Personal Watercraft Restrictions

Personal Watercraft are subject to the following operation restrictions (for age restrictions, see page 22):

• No person shall operate a personal watercraft between sunset and sunrise or during periods of reduced visibility.

TUBING SAFETY TIPS

Tubing is a great water sport. Please remember that riders do not have the directional control that water skiers have. Take these special precautions to ensure

- Riders are required to wear a USCG approved life jacket.
- By law you must have an observer (or spotter) at least 12 years old to watch for tuber safety.
- Make sure the vessel operator, observer and tubers are alert and sober.
- Follow manufacturer's recommendations - regarding capacity in terms of passenger weight, number of riders, age limit and maximum towing speeds.
- Securely fasten the line use a heavy duty line designed for towing tubes; check condition regularly.
- Know the area ahead of time maintain a safe distance between the tube and other boats, piers and floating platforms.

- Learn how to balance weight properly position tubers based on the tube's characteristics; some ride better with weight back, some need tubers to ride belly down.
- Turn off the engine and count to 10 before allowing a person into the water the propeller continues to spin after the engine is shut off.
- Make sure the tuber and the observer understand and communicate hand signals; always listen to the tuber; use the spotter – the boat operator should not be watching the tuber.
- Use caution when making turns tube speed increases during a turn and riders can fall off or be thrown; never have the tuber on the inside of a turn; plan ahead of the turn to make sure tube will have room to safely pass other boats
- Slow the boat speed when needed - when crossing wakes to avoid back

injuries; when pulling more than one tube (and be extra vigilant) to prevent tuber collisions.

- Approach with caution on the operator side of the boat into the wind or current – then turn the engine off; keep engine off for re-boarding.
- Never back up to a person or allow them to use the propeller to re-board.
- Securely stow all gear and tube at the end of the day before throttling up; never have someone coil the line for tube if the boat is in gear and the tube is still in the water or has any chance of flying out of the boat.
- Vessel operator should ensure that all participants are not entangled in the tow line prior to accelerating.

For additional safe water skiing information and our online water skiing course, visit www.ct.gov/deep/waterskiendorsement

- No passenger shall ride in front of the operator on a personal watercraft.
- No passenger shall ride upon a personal watercraft unless the passenger is able to securely hold onto the person in front of them or to the handholds on the personal watercraft, and is able to keep both feet on the deck of the personal watercraft so as to maintain balance while the personal watercraft is in operation.

• All persons aboard a personal watercraft shall wear a

United States Coast Guard approved Type I, II, III or V personal flotation device, and no operator of a personal watercraft shall allow any person to be aboard who is not wearing such a device. Inflatable life jackets are not allowed.

- No person shall operate a personal watercraft at a speed in excess of Slow-No-Wake within 200 feet of shore or of a dock, pier, float or anchored or moored vessel, unless said personal watercraft is approaching such float, dock or shore for the purpose of enabling a person engaged in water skiing to take off or land.
- No person shall operate a personal watercraft towing a water skier without satisfying the Safe Water Skiing Endorsement requirements (See page 12) and no person shall waterski while being towed by a personal watercraft unless:

 (1) a capacity label affixed by the manufacturer indicates a carrying capacity of at least three persons: the operator, the observer and the

skier; (2) minimum overall length of 119 inches, minimum overall width of 46 inches, minimum horizontal seat length of 39 inches [at least 13 inches additional seat length per person for greater than three person capacity]; (3) handholds at or near the rear of the seat suitable for use by a rearward-facing observer; and (4) an observer age 12 or older facing the skier at all times. The boat operator, observer and water skier must obey all other waterski rules.

 No person operating a personal watercraft shall cross or jump the wake of another vessel, when within 100 feet of the vessel creating such wake, in such a manner that the hull of the personal watercraft jumping the wake completely leaves the water. • A "shut-off lanyard," if so equipped, must be attached to the operator, his clothing, or his personal flotation device in a manner which will shut off the engine in the event the operator is ejected from the personal watercraft while underway.

Boating Under the Influence (BUI)

No person may operate a boat while under the influence of alcohol or drugs.

A person shall be considered to be under the influence of

intoxicating liquor if the ratio of alcohol in the blood is eight-hundredths (.08) of one percent or more of alcohol, by weight, or if the person is under 21 years of age, the level is .02.

The penalty for a first violation may be: a fine between \$500 and \$1,000; one year suspension of boating privileges, six months (at least 48 hours of which cannot be suspended or reduced) in jail or suspended plus probation requiring 100 hours community service.

The penalty for a second violation within 10 years may be: a fine between \$1,000 and \$4,000; three years suspension of boating privileges, two years (at least 120 days of which cannot be suspended or reduced) in jail and probation requiring 100 hours of community service.

The penalty for a third violation and subsequent violations within 10 years may be: a fine between \$2,000 and \$8,000, suspension of boating privileges for life, three years (at least one year of which cannot be suspended or reduced) in jail and probation requiring 100 hours of

OF DOMINION ENERGY'S MILLSTONE POWER STATION THE HIGHLIGHTED AREA IS THE DOMINION ENERGY MILLSTONE POWER STATION EPZ. DURING AN ACTUAL OR POTENTIAL EMERGENCY, LOCAL OFFICIALS WILL SOUND A STEADY TONE FOR APPROXIMATELY 3 MINUTES, AND MAY MAKE PUBLIC ADDRESS SYSTEM ANNOUNCEMENTS FROM LOUDSPEAKERS. UPON HEARING THE SIRENS, TURN ON AN EMERGENCY ALERT SYSTEM (EAS) RADIO OR TV STATION* FOR INFORMATION ON THE SITUATION AND EMERGENCY INSTRUCTIONS. THE U.S. COAST GUARD WILL BROADCAST WATERWAY ADVISORIES VIA VHF MARINE RADIO CHANNEL 16. MONITOR CREDIBLE SOCIAL MEDIA OUTLETS AS WELL. WATERWAY QUESTIONS CAN BE ADDRESSED TO USCG SECTOR LONG ISLAND SOUND AT 800-774-8724 OR 203-468-4401. WTIC1080 AMI'96.5 FM, WDRC1360 AMI'102.9 FM, WCTY 97.7 FM, WFSB CHAN 3, WTNH CHAN 8, WHPX CHAN 28, WVIT CHAN 30, WTIC CHAN 61 Dominion

EMERGENCY PLANNING ZONE (EPZ)

community service.

Penalties for refusal to submit to a chemical test are more substantial than failing the test.

Boating Accidents and Reporting

All operators of vessels involved in an accident must remain at the scene and assist any other vessel or person involved, if possible, without endangering their own vessel or the people aboard. The operator must also give his/her name, address and vessel identification number to the other operator(s) or owner of the damaged property.

Operators involved in a boating accident which results in any of the circumstances noted below shall immediately notify the nearest law enforcement agency with jurisdiction in the

Boat Disposal

If you are the registered owner and have documentation to show this, then you can simply dispose of the boat. CGS Sec. 15-147 requires that you notify the DMV within 15 days of transfer. destruction, theft, loss or abandonment.

Below are some organizations that accept donated boats. You are encouraged to look online for additional organizations

Boats with Causes: 1-888-228-7320 www.boatswithcauses.org/ct-boat-donation.htm

Vehicle Disposal Recycling Center: 888-495-5886

www.givecars.com

Boat Angel: 1-800-227-2643

www.boatangel.org

Boats 4 Heros: 240-750-9899

https://boats4heroes.org/boat-donations

American Cancer Society: 1-888-227-5500 https://www.cancer.org/involved/donate/moreways-to-give/cars-for-a-cure.html

If you wish to dispose of your vessel at your local transfer station, contact them first to see if they accept vessels. Some require that the vessels be cut into pieces and have all liquids removed. Please properly dispose of all liquids.

If you encounter an abandoned boat, see the guidance on the DEEP - Boating Division website www.ct.gov/deep/abandonedboats.

area and, not later than 48 hours after the accident, report the matter on a form provided by the Department of Energy & Environmental Protection, (DEEP) Boating Division:

- 1. The death of any person from whatever cause.
- 2. The disappearance of any person from on board.
- 3. The injury of any person sufficient to require medical attention beyond simple first aid.

Any accident in which the total damages to all property affected is in excess of \$500 must be reported by the operator not later than five days after the accident on forms provided by the DEEP. The form can be downloaded on our website: www. ct.gov/deep/boating select Laws/Requirements/Permits.

The operator of the vessel must make out the report, if they cannot do so, the owner or a survivor of the accident must initiate the report. (Page 65)

DRINK COUNTING METHOD

Blood Alcohol Content In A One Hour Period







NUMBER OF DRINKS								
Cust. Weight	1	2	3	4	5	6	7	
100 LBS	.036	.076	.105	.140	.180	.220	.250	
125 LBS	.030	.060	.090	.120	.150	.180	.210	
150 LBS	.025	.050	.075	.100	.120	.150	.170	
175 LBS	.020	.040	.060	.085	.105	.130	.145	
200 LBS	.016	.036	.050	.070	.090	.105	.120	
225 LBS	.014	.028	.043	.065	.080	.100	.110	

REMEMBER: The liver removes the equivalent of one ounce of 80 proof alcohol per hour. One ounce of 80 proof alcohol, 12 ounces of beer, or 6 ounces of table wine all have the same effect on the body. As a professional bartender, you MUST know your state's Blood Alcohol Content laws! All states have set their BAC to .08% as federally mandated.

DISCLAIMER: Counting drinks is an accepted method of determining a customer's BAC level. The server of alcohol MUST make a judgement based on counting drinks, as well as observing the customers behavior and appearance. The above chart will not be accurate if a customer has consumed alcohol prior to your serving them, or if the alcohol is not measured accurately. Professional Bartending Schools of America has developed the above chart as a guideline to help in determining the customers BAC level. The server of alchohol assumes all liability for their decisions in the serving alchohol. Professional Bartending Schools of America accepts no liability for any server's decision based on use of the above chart.



Rules for Jet Packs and Flyboards

Public Act 16-187 set forth rules for Water Jet Packs and Flyboards, known as Jetted Articulated Vessels (JAVs).

- You must be 16 years of age or older to operate a (JAVs).
- You must have a valid Certificate of Personal Watercraft Operation to operate a JAV.
- Anyone who can turn the JAV on or off, or who can influence the thrust, speed or direction of the JAV is considered to be an operator of the JAV. Under these rules it is possible for a JAV to have more than one operator.
- You are not allowed to use a JAV in a Slow-No-Wake area or within 200 feet of any dock, shore, pier or fixed structure or within 100 feet of any vessel except to transit the area: NO TRICKS ALLOWED!

Safety Equipment

s boat operator, your fun on the water depends on your behavior. It is your responsibility to have the safety equipment required by law, to keep it on board in good condition, and know how to properly use it. YOU ARE IN COMMAND!

Connecticut Life Jacket and Personal Flotation Device (PFD) Laws

More than 90% of the drowning related boating fatalities may have been avoided by wearing a life jacket.

- There must be a wearable life jacket on board for each person aboard every vessel.
 - Each life jacket must be readily accessible.
 - Each life jacket must fit the intended wearer.
- If the vessel is required to have a Type IV "throwable" PFD (see page 32), it must be immediately available.

Life jackets must:

- Be U.S. Coast Guard approved.
- Have a legible label.
- Be of the correct size and fit for the wearer. A life jacket should fit comfortably snug and never cover your face or ride up past your ears.
- Be in serviceable condition (all straps and buckles must be in good condition and able to perform their jobs; all seams and material must be intact).
- Be worn by children under 13 years old on any vessel that is underway unless the child is below deck or in an enclosed cabin.

- Be worn by anyone operating or riding on a PWC.
- Be worn by anyone being pulled behind a boat (such as tubing or skiing).
- Be worn by anyone in a manually propelled vessel from October 1 through May 31 (must be Type I, II, II, V or V-hybrid).

Remember:

- Ski belts are not legal life jackets.
- Inflatable life jackets may not be used by persons engaged in high-speed water sports (such as riding PWCs or water skiing) and may not be used by persons weighing under 90 lbs. or under 16 years of age.
- Inflatable life jackets may be a Type III or V. Check the label to determine if it must be worn to count as a personal flotation device.
- All vessels 16 feet and over, except kayaks and canoes, must also carry a Type IV throwable device in addition to the required number of wearable life jackets.
- Navigation rules (part of Federal Law) require all vessels (including manually propelled vessels) to have audible signaling devices. (See table on page 32.)
- Every vessel of 12 meters (39.36 ft.) or less in length must have some means of making an efficient sound signal.

Fire Extinguishers

- Fires involving burning wood, fabrics and paper (Type A) can be put out with water.
 - Most boat fires consist of burning flammable liquids such as oil or gasoline (Type B). Check the table at the beginning of this section to determine how many Type B-1 fire extin-



guishers you must have on your boat. Electrical fires can be put out with a Type C extinguisher.

• Check frequently to be sure that fire extinguishers are properly mounted where they can be easily reached. Check pressure gauges for proper pressure. Shake dry chemical units to be sure the chemical has not solidified and become useless. Replace any questionable extinguishers.

Important Note: Late in 2017, The U.S. Consumer Product Safety Commission published an important recall notice; Kidde Recalls Fire Extinguishers with Plastic Handles Due to Failure to Discharge and Nozzle Detachment: One Death Reported (Recall number: 18-022) All affected fire extinguishers should be replaced. For more information about this recall go to **www.kidde.com** and look under Support / Product Safety Notices.

Ventilation

Regulations require ventilation of all enclosed engine and fuel tank compartments on gasoline-powered boats. Intake ducting must extend midway to the bilge or at least below the carburetor air intake level. Exhaust ducting must extend from the lower bilge to cowls in the open air.

Manufacturers install exhaust blowers in engine compartments so that gasoline fumes can be removed before the engines are started. If your boat is installed with an exhaust blower, it is recommended that you turn it on for at least four minutes before starting the engine.

Visual Distress Signals (VDS)

Visual distress signals are used to summon assistance when in distress. Beware that the U.S. Coast Guard has recognized technological advances in VDS and has approved some electronic signaling devices. These devices when used properly are acceptable substitutions for traditional pyrotechnical signaling devices (flares).

As with any piece of safety equipment, there are advantages and disadvantages to different styles of VDS. Neither traditional nor modern VDS are perfect for every situation. Boaters must decide which VDS offer them the most benefits depending on the type and location of boating they do. When choosing a VDS careful consideration should be given to:

Reliability;

Ease of disposability of expired VDS;

Intended waterbody;

Visibility in areas of dense background lights;

Dangers of burning a VDS;

Length of useful signaling run time;

Portability – whether the VDS can be carried safely and effectively by a person.

In the State of Connecticut VDS are not required except when boating on Long Island Sound (LIS) and on Fishers Island Sound (FIS).

The following vessels only need to carry VDS on LIS and FIS between sunset and sunrise:

- Recreational vessels under 16 feet;
- Open sailboats less than 26 feet that are not equipped with propulsion machinery; and
 - Manually propelled vessels.

All other vessels need to carry three daytime and three night-time VDS (or the equivalent) at all times while on FIS and LIS.

- Visual distress signals must be U.S. Coast Guard approved, in serviceable condition and stowed to be readily accessible.
- U.S. Coast Guard approved pyrotechnic visual distress signals and associated devices include:
 - Pyrotechnic red flares, hand-held or aerial.
 - Pyrotechnic orange smoke, hand-held or floating (day use only).
 - Launchers for aerial red meteors or parachute flares.
- If VDS are required there must be a minimum of three daytime and three nighttime signals, or three combination day/night signals. Pyrotechnic devices will have an expiration date that must not have passed.
 - Non-pyrotechnic visual distress signaling devices include:
 - Orange distress flags.
 - Electric distress signals.
- Other VDS, such as those listed below, are useful and easy to carry and are recognized as distress signals, but do not count toward the requirement to carry approved VDS on LIS and FIS.
 - Signaling mirror.
 - Water dye.
- No person, operator or owner in a vessel shall display or allow the display of a visual distress signal except when assistance is needed because of immediate or potential danger to the vessel or to persons aboard.

Disposal of Expired Pyrotechnical Visual Distress Signals (VDS) – (Marine Flares)

Because of their chemical make-up and flammable characteristics, the disposal of expired pyrotechnical VDS is strictly regulated by the US EPA and US DOT. The Boating Division is NO LONGER able to collect expired VDS but does arrange a limited number of disposal opportunities each year.

We encourage you to take advantage of our Flare Day Events, which allow you the opportunity to dispose of expired VDS and to learn the proper way to use VDS before you need them in an emergency situation.

NOTE: Exceeding noise levels is a serious problem. Marine Police will be targeting areas, especially on the Connecticut River, to check for compliance. Exceeding noise levels will result in a fine of \$220. Failing to submit to an on-site noise level test will result in a fine of \$435. Subsequent failures to submit will result in a fine of \$535.

SAFETY EQUIPMENT

For information about the disposal of VDS or Flare Day Events, see our website www.ct.gov/deep/boating, Facebook page - www. facebook.com/boatinginconnecticut, Twitter - @CTBoatingInfo or contact the Education Section of the Boating Division 860-434-8638.

Mufflers (Noise Levels)

No one shall operate a motorboat on the waters of this state unless the boat is equipped with a muffler or muffler system allowing it to be operated in compliance with state law. Noise levels range from 90dB(A) for older engines to 88dB(A) for engines made after January 1, 1993. Any marine police officer who believes a motorboat is being operated in excess of the established noise levels may request the operator to submit the motorboat to an on-site noise level test.

No person shall sell a motorboat which does not operate in compliance with the established noise levels. Boaters should contact the Boating Division if they are selling a vessel used only in marine races. No one shall operate a motorboat on the waters of this state that is equipped with a muffler or muffler system cutout, bypass or similar device that prevents the motorboat from operating in compliance with state noise levels and without authorization from the Commissioner.

Backfire Flame Arrestors

Internal combustion engines may backfire. To safeguard against

fire, all inboard motorboats with carburetion must have a backfire flame arrestor system on each carburetor. Know where they are and keep them clean.

Trailering Your Boat


The DMV has laws relative to boat trailers. Each trailer having a gross weight of 3,000 pounds or more shall, when operated on any public highway, be equipped with a braking system operating on all wheels. For trailers having a gross weight of greater than 8,000 pounds, the brakes shall be capable of being controlled or operated from the driver's seat of the towing vehicle. Trailers must be registered at the Department of Motor Vehicles.

Courtesy

Boating at high speeds is dangerous in restricted or congested areas. Each skipper is responsible for spotting and avoiding swimmers and slow-moving vessels. This is also important when picking up or dropping off water skiers.

NOTE: Connecticut law limits the width of vehicles and trailers that travel on Connecticut's highways and bridges to 81/2 feet. Vehicles or loads wider than this require an oversize vehicle permit. Oversize vehicle permits are available through the Department of Transportation https://portal.ct.gov/dot/permits/highways/osow%20-%20New





Defencer

EXCLUSIVE \$30 REBATI

Your Discount



The Brightest Name in Safety

Orion Coastal Alert / Locate Signal Kit

- USCG Approved Day / Night Signals
- Includes a 12 Gauge Safety Launcher with Red Aerial Signals, Handheld Flares and a Smoke Signal
- Packed in a Soft Neoprene Zippered Case
- Can be seen from as far as 27 nautical miles

Item 552486

Model 575

Only \$109.99

Orion Electronic SOS Beacon Locator Kit

- Flashes Bright "SOS" distress signal in Morse Code
- Microprocessor provides even light source for an extended period of time
- Intuitive ON/OFF switch with low battery indicator
- Visible for 3 nautical miles
- High impact ABS plastic, International Orange
- SOLAS grade reflective tape for a full 360° sighting
- The rugged locator light floats and is completely waterproof
- Distress flag included

Address

Uses 2 each D-cell batteries (not included)

Item 552721

Model 547

Only \$89.99





To receive your Defender Exclusive \$30 Orion Rebate, fill in the information below. Mail this coupon with original register receipt showing the purchase of both the 575 AND the 547 to:

	Orion Rebates, PO Box 1047, Easton, MD 21601	n-hat
Name	Email Address Company C	Kebar

State _____ Zip ___

Offers Expire October 31, 2020. All rebates must be received by November 30, 2020. Allow 6-8 weeks for processing. LIMIT 1 PER HOUSEHOLD. BOTH ITEMS MUST BE PURCHASED ON SAME RECIEPT. CANNOT BE COMBINED WITH ANY OTHER REBATE OFFER

THE BRANDS YOU WANT AND TRUST IN STOCK · Knowledgeable In-House Sales Staff

Available for store pick up at 42 Great Neck Road, Waterford, CT 06385

Follow Us







Defender.com • 800-628-8225

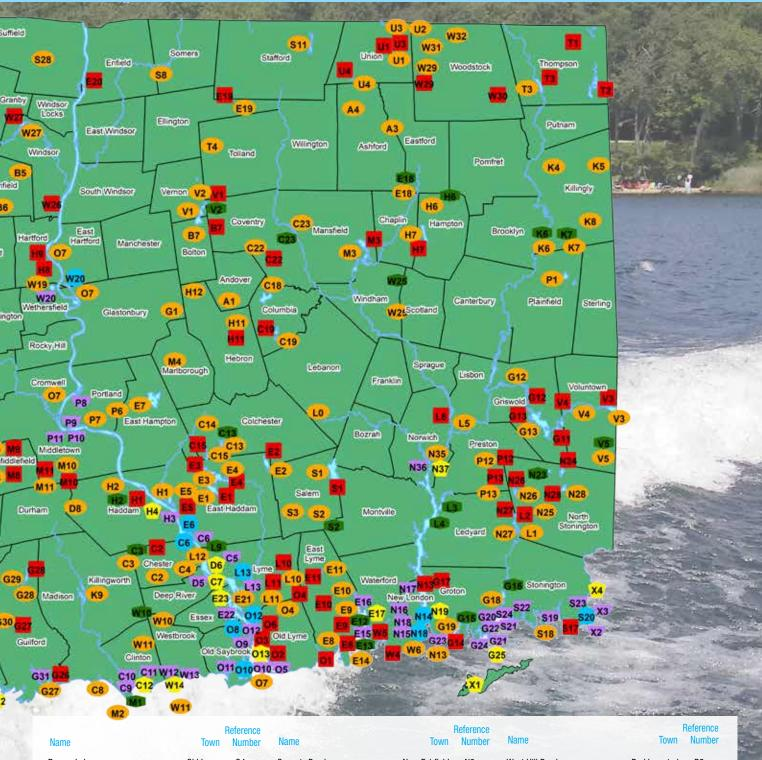
SAFETY EQUIPMENT

CONN	IECTICUT AND U.S. C	OAST GUARD MIN	IMUM REQUIREM	1ENTS						
Equipment	Class A Less than 16 feet (less than 4.9 m)									
Backfire Flame Arrestor	The device must be suitably attached to the air intake with a flametight connection and is required to be Coast Guard Approved or comply with SAEJ-1928 or UL1111 standards and marked accordingly.									
Ventilation Boats built before Aug. 1, 1980	At least two ventilator ducts, fitted with cowls or their equivalent, for the purpose of properly and effectively ventilating the bilges of every closed engine and fuel tank compartment of boats constructed or decked over after April 25, 1940, using gasoline as fuel.									
Ventilation Boats built on or after Aug. 1, 1980	unprotected electrical devices. Also, engine compartments containing a gasoline engine naving									
Personal Flotation Devices	One approved Type I, II, III or V PFD for each person on board or being towed on waterskis, etc. Check label if using Type V.	One approved Type I, II, III or V PFD for each person on board or being towed on waterskis, etc.; and, in addition, one throwable Type IV device. (Type IV not required for canoes and kayaks.) Check label if using Type V.								
Sound-Producing Devices - Whistle See page 32	Must have some means of making an efficient sound signal.	Must have some means of making an efficient sound signal.	Must have some means of making an efficient sound signal.	Must have a whistle audible for at least one-half mile, and a bell.						
Visual Distress Signals Required on coastal waters only	Must carry approved visual distress signals for nighttime use when operating at night.	Must carry visual distress signals approved for both daytime use and nighttime use.								
Fire Extinguishers (Must say Coast Guard Approved)	At least one B-1 type approved guisher. Not required on outboar 26 feet (7.9 meters) in length ar gers for hire if the construction permit the entrapment of explos vapors and if fuel tanks are not	rd motorboats less than nd not carrying passen- of such motorboat will not sive or flammable gases or	At least two B-1 type approved portable fire extinguishers; OR at least one B-II type approved portable fire extinguisher.	At least three B-1 type approved portable fire extinguishers; OR at least one B-1 type plus one B-II type approved portable fire extinguisher.						
NOTE: When a fixed fire extinguishing system is installed in the machinery space(s), it will replace one B-1 type portable extinguisher.										

The map with local ordinances, state boat launches, pumpout facilities, and Boating Infrastructure Grant funded transient facilities is back again. New this year is an alphabetical list of state boat launches located on Connecticut lakes, ponds, and rivers listed by the waterbody name. If you're exploring a familiar waterbody or starting a new adventure, be sure to have the proper safety equipment by checking the list on page 32 or requesting a Vessel Safety Check by boating staff (see page 17 for additional information).

3 · · · · · ·	1	Reference	,	J	Reference		,	Reference
Name	Town	Number	Name	Town	Number	Name	Town	Number
Amos Lake	Preston	P12	Dog Pond	Goshen	G2	Lake Zoar	Southbury	S9
Anderson Pond	North Stonington	N23	Dooley Pond	Middletown	M11	Lantern Hill	Ledyard	L2
Avery Pond	Preston	P13	Eagleville Lake	Coventry	C23	Leonard Pond	Kent	K3
Babcock Pond	Colchester	C13	East River	Guilford	G26	Lieutenant River	Old Lyme	03
Baldwin Bridge	Old Saybrook	06	Four Mile River	Old Lyme	01	Lighthouse Point	New Haven	N7
Ball Pond	New Fairfield	N4	Gardner Lake	Salem	S1	Little Pond	Thompson	T1
Bantam Lake	Morris	M19	Glasgo Pond	Griswold	G11	Long Pond	North Stonington	N27
Barn Island	Stonington	S17	Gorton Pond	East Lyme	E9	Mamanasco Lake	Ridgefield	R2
Bashan Lake	East Haddam	E1	Grand Street	East Lyme	E13	Mansfield Hollow Lake	Mansfield	M3
Batterson Park Pond	New Britain	N2	Great Island	Old Lyme	02	Mashapaug Lake	Union	U3
Bayberry Lane	Groton	G14	Green Falls Reservoir	Voluntown	V 5	Messerschmidt Pond	Westbrook	W10
Beach Pond	Voluntown	V3	Guilford Town Marina	Guilford	G27	Mohawk Pond	Cornwall	C21
Beachdale Pond	Voluntown	V4	Haddam Meadows	Haddam	H1	Mono Pond	Columbia	C19
Beaver Brook Pond (Bibbins	Pond) Windham	W25	Hadlyme Ferry	Lyme	L9	Moodus Reservoir, Lower	East Haddam	E3
Beseck Lake	Middlefield	M8	Halls Pond	Eastford	E18	Moodus Reservoir, Upper	East Haddam	E4
Bigelow Pond	Union	U1	Hammonasset Beach	Madison	M1	Morey Pond	Union	U4
Billings Lake	North Stonington	N24	Hampton Reservoir	Hampton	H6	Mount Tom Pond	Litchfield	L8
Bissell Bridge	Windsor	W26	Hatch Pond	Kent	K1	Mudge Pond (Silver Lake)	Sharon	S6
Black Pond	Middlefield	M9	Higganum Reservoir	Haddam	H2	Mystic River	Groton	G16
Black Pond	Woodstock	W29	Highland Lake	Winchester	W21	Newfield Ave	Bridgeport	B14
Bluff Point	Groton	G15	Holebrook Pond	Hebron	H11	Niantic River	Waterford	W5
Bolton Lake, Lower	Bolton	B7	Hop Brook Lake	Middlebury	M6	North Farms Reservoir	Wallingford	W1
Bolton Lake, Middle	Vernon	V1	Hopeville Pond	Griswold	G12	Norwich Pond	Lyme	L10
Bolton Lake, Upper	Vernon	V2	Horse Pond	Salem	S2	Pachaug Pond	Griswold	G13
Branford River	Branford	B8	Housatonic River	Milford	M12	Park Pond	Winchester	W22
Brewster Street	Bridgeport	B13	Howells Pond	Hartland	H10	Pattaconk Lake	Chester	C3
Burr Pond	Torrington	T5	KE Streeter	Groton	G17	Pattagansett Lake	East Lyme	E10
Candlewood Lake (Lattins C	ove) Danbury	D1	Kings Island	Enfield	E20	Pickerel Lake	Colchester	C15
Candlewood Lake (Squantz	Cove) New Fairfield	N5	Lake Hayward (Shaw Lake)	East Haddam	E2	Pierrepont Lake	Ridgefield	R3
Cedar Lake	Chester	C2	Lake Housatonic	Shelton	S 7	Pine Acres Lake	Hampton	H7
Charter Oak Landing	Hartford	Н8	Lake Kenosia	Danbury	D2	Plymouth Reservoir	Plymouth	P5
Cini Memorial Park	East Lyme	E12	Lake Lillinonah (Pond Brook)	Newtown	N1	Poquetanuck Cove	Ledyard	L3
Colebrook River Lake	Colebrook	C16	Lake Lillinonah (Steel Bridge)	Bridgewater	B20	Powers Lake	East Lyme	E11
Coventry Lake (Wangumbau	g) Coventry	C22	Lake McDonough	Barkhamsted	B1	Quaddick Reservoir	Thompson	T2
Crystal Lake	Ellington	E19	Lake of Isles	North Stonington	N26	Quinebaug Pond (Wauregan R	eservoir) Killingly	K6
Crystal Lake	Middletown	M10	Lake Waramaug	Kent	K2	Quonnipaug Lake	Guilford	G28
Dock Road	Waterford	W4	Lake Waramaug	Washington	W3	Rainbow Reservoir	Windsor	W27
Dodge Pond	East Lyme	E8	Lake Wintergreen	Hamden	H5	Riverside Park	Hartford	Н9

LOCAL REGULATIONS, BOAT LAUNCHES & PUMPOUT INFORMATION North Canaan Hartland Norfolk Salisbury G5 Colebrook N21 Granby Canaan W24 East Winchester W2 Barkhamsted **S6** W23 C20 B2 Goshen Simsbury Sharon **T5** Canton Comwall New Hartford T6 Torrington Bloom 1 C21 Avon West Burlington Harwinton Litchfield Warren Kent Farmington W3 L8 K2 Bristol Morns P4 P2 Plainville New Britain Thomasto **Plymouth** Washington W7 , Bethlehem S10 Watertown Berlin New Milford Wolcott Southington W28 Pumpout W8 N20 Fixed Woodbury Waterbury Roxbury Facility Sherman M7 Menden Middlebury Bridgewater Cheshire M6 M5 N5 Trailered C1 Prospect N6 Launch W1 New Fairfield **B21** Brookfield N1 Facilities for Wallingford Transient Beacon Falls **Boaters** Oxford Bethany W2 Danbury Hamden Pumpout D2 Bethel North Branford North Haven Boat Woodbridge Ansonia H5) Monroe. D7 Car Top / R2 R3 Derby New Haven N12 East Haven Carry-In R4 Redding Access Shelton Ridgefield **B9** West Haven Orange Laws, **B10** Easton Trumbull Regulations, B8 Ordinances Milford Weston M15M17 Wilton Bridgeport M16M18 S26 S25 Fairfield New/ Canaan B19 S27 Westport **B**18 N3 Stamford N30 N32 N31 W16 N33N34 N29 Greenwich S13 D4 G6 G10



	Reference			Reference			Reference	
Name	Town	Number	Name	Town	Number	Name	Town	Number
Rogers Lake	Old Lyme	04	Squantz Pond	New Fairfield	N6	West Hill Pond	Barkhamsted	B2
Roseland Lake	Woodstock	W30	Stillwater Pond	Torrington	T6	West Side Pond	Goshen	G4
Ross Pond	Killingly	K7	Stoddard Hill	Ledyard	L4	West Thompson Lake	Thompson	T3
Salmon River	East Haddam	E5	Thames River	New London	N13	Winchester Lake	Winchester	W23
Saugatuck River	Westport	W15	Twin Lakes	Salisbury	S4	Witek Park Reservoir	Derby	D7
Seaside Park	Bridgeport	B15	Tyler Pond	Goshen	G3	Wononscopomuc Lake	Salisbury	S5
Shetucket River	Lisbon	L6	Uncas Pond (Hog Pond)	Lyme	L11	Wood Creek Pond	Norfolk	N22
Silver Lake	Berlin	В3	West Branch Reservoir	Colebrook	C17	Wyassup Lake	North Stonington	N28

LOCAL REGULATIONS, BOAT LAUNCHES & PUMPOUT INFORMATION

egulations are in force throughout the year, unless otherwise noted. Regulatory markers may be placed seasonally by the DEEP and private parties as a reminder, however the regulations are in effect regardless. The following pages contain state regulations, laws and local ordinances affecting boating.

Operate your vessel in a manner so as not to interfere with any other vessels, structures or people. Always have due regard for conditions and circumstances such as weather, current, visibility, water depth, width of channel, proximity to shore, water hazards, vessel traffic and water use.

Prohibited Activities at Boat Launches

Sec. 26-16-1 of the Regulations of Connecticut State Agencies:

At any boating access area which is under the control of the Department of Energy & Environmental Protection and is intended to provide public access, or parking related to such access to streams, lakes, ponds or tidal waters, including Long Island Sound, the following regulations shall apply:

- a. No person shall discard any fish or portion thereof.
- b. No person shall dispose of any litter, as defined in Section 22a-248 of the Connecticut General Statutes, except into a receptacle provided for such purpose, and no person shall dispose at such facility of any litter not generated at such access area.
- c. No person shall wash or clean any vehicle except a boat trailer. A vessel or boat trailer may be cleaned only with plain water. No person shall use any detergent or chemical agent to clean a vessel or boat trailer.
- d. No person shall park a vehicle except in an area designated by the Commissioner for parking.
 - e. No person shall kindle a fire.
 - f. No person shall engage in camping.
 - g. No person shall engage in disorderly conduct.
- h. No person shall damage any building, equipment, poster or vegetation.
- i. No person shall use any such facility for purposes other han:
 - 1. fishing, where permitted:
- 2. parking where permitted for the purpose of fishing, boating, hunting, or observing wildlife;
 - 3. launching of boats or:
- 4. the observation of wildlife from constructed observation decks.
- j. No person shall use any such facility for any purpose when it is posted closed by the Commissioner.
- k. No person shall tie up, moor or anchor a vessel in a manner that may obstruct or interfere with the launching of any other vessel except when actively launching or retrieving a vessel.
- I. No person shall leave any vessel unattended in the water or on land, or tied to any state dock or pier.

- m. No person shall moor or anchor a vessel or leave a vessel on land at any such facility.
- n. No person shall engage in any commercial activity at such facility unless so authorized by the DEEP.
- o. No person shall erect or post any notice or sign unless authorized in writing by the Commissioner.
- p. No person shall consume any alcoholic liquor. "Alcoholic liquor," as used in this subsection, shall have the same definition as in section 30-1 of the Connecticut General Statutes.
- q. No person shall engage in sport fishing from the courtesy docks or from the ramp surface when said sport fishing interferes with boating activities. "Courtesy docks" means, in this subsection, floating or non-floating platforms that are located adjacent to a launch ramp for use by boaters to facilitate the loading or unloading of boats.
- r. No person shall engage in bathing, swimming, snorkeling or SCUBA diving.
- s. Dogs must be on a leash no longer than seven feet and under the control of their owner or keeper. The person responsible for the dog must hold the leash at all times. The provisions of this subsection shall not apply to the proper use of dogs while in the act of hunting, however, all dogs may be prohibited on any area or during any time period when so posted by the Department.

Facilities for Transient Boaters

information.

Finding a place to dock for up to 15 days/nights in coastal Connecticut has gotten easier! The Department of Energy & Environmental Protection (DEEP), through US Fish and Wildlife Service's Boating Infrastructure Grant (BIG) Program, is providing grants to municipalities and private facility owners for transient tie-up opportunities for recreational boats 26 feet and larger. Congress created this program recognizing that infrastructure for large boats was not being addressed with funds generated by Federal excise tax on fishing equipment, trolling motors, import duties on boats and motorboat fuels. The tax from motorboat fuels is a significant portion of the funds collected under the Sport Fish Restoration and Boating Trust Fund and is now available to transient boaters under this user pay-user benefit program. Ten projects are complete and can be found on the map on pages 34 and 35 of this guide and in the list of facilities showing the icon for "Facilities for Transient Boaters" or FTB. More information on each facility can be viewed on DEEP's interactive BIG Facility Map at www.ct.gov/deep/transientboaterfacilities. Zoom in to each site location and open the pop-up screen by clicking on the red star. To obtain more information, enlarge the screen for photographs and amenities offered. One project is in the construction phase. Contact Kate Brown at 860-447-4340 or e-mail: kate.brown@ct.gov for program

Local Regulations and Public Boat Launches

- Floating docks, where provided, will be installed no later than April 15 and the removal process will begin no earlier than November 15, weather conditions and water levels permitting.
- Unless otherwise noted, the boat launches are open 24 hours a day, seven days a week. Boat launch photos and additional information is available at www.ct.gov/deep/boatlaunches
- When a state boat launch parking lot is full, the launch is closed and the additional launching/retrieval of vessels may not be

allowed.

- Respect local and state regulations and ordinances regarding vessel speeds and safety requirements.
 - Vehicle speed in boat launches is 10MPH.
- Unless posted; parking spaces are for car w/trailers, or cars but only if single car spaces are full. Groups should park multiple cars in trailered spaces.
- Operating powerboats on water bodies with horsepower restrictions: to comply with the requirements of any statute, regulation or ordinance restricting the horsepower or size of the engine on any vessel while being operated

on an inland body of water, a person may (1) in the case of an outboard motor, remove the propeller from the boat's engine and incline the engine out of the water so that the absence of the propeller is clearly visible, or (2) in the case of an inboard motor, remove the propeller from the boat's engine and incline or trim the engine to an upright position. This section shall not be construed to allow vessels with the gasoline-powered engines on bodies of water where such engines are not allowed. (Sec. 15-136a. Compliance with certain engine size requirements.)

• Most state boat launches are not plowed.



TRAILERED LAUNCH



CAR TOP/ CARRY-IN ACCESS



HC ACCESSIBLE - NOTE: CONDITIONS MAY LIMIT ACCESSIBILITY



SEASONAL WEEKEND AND HOLIDAY PARKING FEE MAY BE CHARGED





STATE PARK -NOTE: LAUNCH OPEN ONLY DURING PARK HOURS

Entries without launch symbols may not have public access.



PUMPOUT LAND BASED FACILITY



PUMPOUT BOAT



FACILITIES FOR TRANSIENT BOATERS



INDICATES CLEAN VESSEL ACT FUNDED

ANDOVER

A1- Bishops Swamp Regulations 53 acres

Use of internal combustion engines prohibited.

ANSONIA

A2- Colony Pond Regulations

City permit required; contact the town clerk. Open from dawn to dusk. Non-motorized vessels only, except for persons with qualifying disabilities. Life jackets must be worn at all times. Vessel must display town-issued permit stickers.

ASHFORD

A3- Ashford Lake - 50.8 acres Public Access: none Regulations: 10 mph limit, no water skiing, no motors 8:30 pm to 8:00 am

Halls Pond - 81.5 acres (Ashford, Eastford) See # E18- Eastford



A4- Lake Chaffee Regulations

33 acres

10 mph limit, no water skiing, no motors 8:30 pm to 8 am.

Morey Pond - 44.8 acres (Ashford, Union) See # U4- Union

BARKHAMSTED

B1- Lake McDonough (Compensating Reservoir) - 391 acres Launch is owned and operated by the Metropolitan District Commission and open the third Sat in Apr through Labor Day. Launching allowed only at the boathouse. Fee applies, for details see

www.themdc.org/recreation-areas Parking: 50 spaces





B2- West Hill Pond - 261 acres Perkins Road, Barkhamsted Launch: Lake drawn down after Labor Dav.

Regulations: 8 hp limit from Memorial Day through Sep 15; 6 mph between sunset and sunrise; 15 mph maximum during daytime. No water skiing.

Parking: 20 spaces



BERLIN

B3- Silver Lake - 146 acres 282 Norton Lane, Berlin Regulations: 8 mph limit, no water skiing except for period Jun 15 to first Sun, after Labor Dav, when speeds in excess of 8 mph and water skiing are permitted between 11 am and 6 pm Parking: 15 spaces



BETHEL

Huntington State Park Pond (Redding, Bethel)

See # R1 Redding

BETHLEHEM

B4- Long Meadow Lake Regulations - 120 acres 15 mph limit. Internal combustion engines prohibited.

BLOOMFIELD

B5- Barber Pond Regulations

9 acres

Manually propelled vessels permitted, May 16 to Oct 31. Use of all motors prohibited.

B6- Bloomfield Town Park Ponds Regulations -10 acres No boating during closed park hours.

BOLTON

B7- Bolton Lake, Lower -175 acres 1025 Boston Turnpike, Bolton Regulations: Motors limited to 6 hp. Parking: 30 spaces



BOZRAH

Gardner Lake

(Salem, Montville, Bozrah) See # S1- Salem

BRANFORD

B8- Branford River

38 Goodsell Point Road, Branford Launch: Crowded on weekends, steep ramp.

Regulations: Stony Creek, 6 mph in the established channel from the reef extension of Linden Point northward. Branford Harbor, Slow-No-Wake in all waters north of the line from Indian Neck Point to Lovers Island. All tidal marshes, marsh channels and estuaries, Slow-No-Wake. All shores, 6 mph within 100 yards of any shore. Parking: 50 spaces.



B9- Lake Saltonstall Regulations

422 acres, (Branford, East Haven) Use is available by permit from the South Central CT Regional Water Authority, 203-401-2654. Only Authority rental rowboats may be used. Renter-supplied electric motors may be used.

B10- Branford Yacht Club

(Branford River) 203-488-9798 Apr - Nov 15, Fri -Sun, 8 am - 7:30 pm; Mon - Thur, 8 am - 4:30 pm



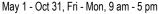
B11- SHM Bruce & Johnson's Marina

(Branford River) VHF 9 or 203-448-8329 May 15 - Oct 30, Daily, 7 am - 5 pm



B12- Branford Town Pumpout Boat

(West Haven, New Haven, East Haven, Branford, Thimble Islands and Sachem Head Harbor, Guilford) VHF 9 or 203-430-9305





BRIDGEPORT

B13- Brewster Street

Launch is located at the end of Brewster St. Launch is owned and operated by the City of Bridgeport. Parking: on Street only



B14- Newfield Avenue

Launch is at the end of Newfield

Launch is owned and operated by the City of Bridgeport. Parking: on Street only



B15- Seaside Park

1 Barnum Dyke, Bridgeport Launch: Located in Seaside Park. Owned and operated by the City of Bridgeport. Park is open 9:00 am to Sunset.

Regulations: Bridgeport Harbor Breakwater to point between Tongue Point and Pleasure Beach Pier: 12

mph. From that point to inner harbor including Johnson's Creek, Yellow Mill River and Poquonnock River: 5 mph and no wake. Entrance to Black Rock Harbor at "FL G 7" to head of Cedar Creek Channel and Burr Creek: 5 mph and no wake. Parking: 60 spaces.

Fees apply contact City of Bridgeport for details. 203-576-7233 or www.bridgeportct.gov/Parks sticker



B16- Captain's Cove Marina

(Black Rock Harbor) VHF 18 or 203-335-1433 May 1 - Nov 1, Daily, 8 am - 5 pm



B17- Cedar Marina

(Cedar Creek) 203-335-6262 Apr 15 - Oct 15, Mon - Sat, 8 am-4:30 pm



B18- Fayerweather Yacht Club

(Black Rock Harbor) VHF 14 or 203-576-8860 May 27 - Oct, Daily, 8 am - 10 pm



B19- Miamogue Yacht Club

(Bridgeport Harbor) VHF 9 or 203-334-9882 Apr - Nov 1, Daily, 24 hours



BRIDGEWATER

B20- Lake Lillinonah-1,547 acres (Steel Bridge)

199 Main Street South, Bridgewater Regulations: Vessels are prohibited from approaching within 300 feet on upstream side or 1,500 feet on downstream side of Shepaug Dam. Vessels are prohibited from approaching within 300 feet downstream of the Bleachery Dam. 45 mph limit daytime, 25 mph from 1/2 hour after sunset to 1/2 hour before sunrise.

Parking: 50 spaces



BROOKFIELD

B21- Candlewood Lake Pumpout Boat

(Services all of Candlewood Lake) 860-985-9474 Memorial Day weekend - Labor Day, Sat - Sun, 9 am - 5 pm



CHESHIRE

C1- Cheshire Town Park Ponds Regulations

Launching or use of vessels powered by engines or motors prohibited without permission of the Director of Parks and Recreation.

CHESTER

C2- Cedar Lake - 69.3 acres 1 Bishop Road, Chester Regulations: 6 mph limit Parking: 6 spaces



C3- Pattaconk Lake - 56.1 acres (Cockaponset State Forest) State Forest Road, Chester Launch: At Cockaponset State Forest

Regulations: 8 mph limit, no waterskiing. Use of internal combustion engines prohibited during Jul and Aug.

Parking 5 spaces



C4- Chester Regulations

Chester Creek: Steerage speed: no anchoring which obstructs channels or fairways. No water skiing in designated anchorages and mooring areas. Unattended rafting of more than two (2) additional vessels on the same mooring or anchor of the host vessel is prohibited. Interference with free navigation is subject to a 120 dollar fine.

C5- Hays Haven Marina

(Chester Creek) 860-526-9366 May 1 - Nov 1, Daily, 8 am - 5 pm



C6- Chrisholm Marina

(Connecticut River)

Pumpout Information

VHF 9 or 860-526-5147 May 5 - Nov 1. Daily. 24 hours

FTB information Power Avail.: 30 amps Max LOA: 50 ft

Hrs: May - Oct, Mon - Sat 8 am - 5 pm, Sun 9 am - 4 pm

Fees: \$2/ft Fuel Avail.: Gas







C7- Connecticut River Pumpout Boat

(Haddam, Chester, Deep River, Essex, Lyme, Old Lyme, Old Saybrook) See # E23- Essex



CLINTON

C8- Clinton Regulations

Slow-No-Wake/6 mph speed limit on the Hammock River, Hammonasset River to Can #11, Indian River from the Rte. 1 bridge to Can #11, and in Clinton Harbor from Can #11 to Can #3. Water skiing is permitted in the area bounded on the east by the water main to Cedar Island, on the south by the south bank of the Hammonasset River, on the west by the west bank of the Hammonasset River, and on the north by a line 100 feet south of the southerly border of the federal channel of Clinton Harbor until the channel ends, then by the north bank of the Hammonasset River.

C9- Cedar Island Marina Inc.

(Clinton Harbor) VHF 9 or 860-669-8681 Stationary: May 9 - Nov. 8, Daily, 24 hours



C10- Clinton Yacht Haven Dockominium Association

(Clinton Harbor) 860-669-7254 Apr 1 - Dec 1, 8 am - 5 pm



C11- Riverside Basin Marina

(Hammonasset River) VHF 09 or 860-669-1503 Apr 1 - Dec 15, Daily, 7:30 am - 4 pm





C12-Cedar Island Marina

(Clinton Harbor) VHF 68 or 860-391-1450 May 9 – Nov 8, Sat – Sun 8am – 6 pm and Jun 19 - Sep 11. Fri 12 pm - 6 pm (by appointment).



COLCHESTER

Observation Area

C13- Babcock Pond - 119 acres 669 Middletown Road, Colchester Regulations: 8 mph limit, no water skiing Parking: 5 spaces at Wildlife



C14- Day Pond Regulations

4 acres; All vessels prohibited

C15- Pickerel Lake - 82.2 acres 165 Pickerel Lake Road, Colchester Regulations: 8 mph limit, no water skiing except for period Jun 15 to first Sun. after Labor Day, when speeds in excess of 8 mph and water skiing are permitted between 11 am and 6 pm Parking: 10 spaces



COLEBROOK

C16- Colebrook River Lake

826 acres

Launch is owned and operated by US Army Corps of Engineers. Fee: \$5. Regulations: 20 mph limit, no water skiing

Parking: 50 spaces





C17- West Branch Reservoir (Hogsback Reservoir) - 201 acres Located at the end of Durst Rd, Colebrook

Launch is owned and operated by MDC. No water contact sports are not allowed. Swimming is prohibited. Parking: 30 spaces



COLUMBIA

C18- Columbia Lake - 281 acres Public Access: none

Regulations: Two water-skiers per boat maximum. No water-skiing after sunset. No racing, wake jumping or figure 8. Operation of internal combustion engines forbidden 10 pm to 7 am, Apr 1 to Sep 30; then 6 pm to 8 am, Oct 1 to Mar 31. Operation of outboard motors over 80 hp or inboard motor over 150 hp prohibited.

C19- Mono Pond - 113 acres (Mono Pond State Park Reserve) 120 Hunt Road, Columbia Regulations: 8 mph limit, no water skiing



CORNWALL

C20- Cream Hill Pond Regulations 72 acres

Use of all motors prohibited on all bodies of water in Cornwall

C21- Mohawk Pond - 16.2 acres Camp Road, Cornwall (end of road) Launch: Rte. 4, south on Great Hollow Rd. east on Great Hill Rd to

Regulations: Use of all motors prohibited Parking: 8 spaces



COVENTRY

C22- Coventry Lake (Wangumbaug) - 373 acres

30 Cross Street, Coventry Regulations: 6 mph limit from sunset to one hour after sunrise all days and on Sundays from noon to 4 pm from May 15 to Sep 15 and from noon to 2 pm on Jul 4. Forty mph limit at other times. Vessels towing water-skiers to proceed in a counterclockwise direction. Town permission required for towing of more than two skiers at one time, parasailing, or hosting marine event. No drinking of alcoholic beverages while operating vessel. Parking: 26 spaces





C23- Eagleville Lake - 76.9 acres 30 Pine Lake Drive, Coventry Regulations: 8 mph limit, no water skiing

Parking: 10 spaces



DANBURY

D1- Candlewood Lake

5,064 acres (Lattins Cove) 8 Forty Acres Mountain Road, Danbury

Regulations: No registered vessels 26-ft or larger permitted unless authorized in advance by the Commissioner (www.ct.gov/deep). Slow-No-Wake in Lattins Cove from the south end north 2,500 ft. and in Squantz Cove from the causeway south 2,500 feet. 45 mph daytime limit, 25 mph limit 1/2 hour after sunset to 1/2 hour before sunrise. M.S.D. (toilet) on vessels shall not be capable of overboard discharge. Parking: 100 spaces





D2- Lake Kenosia - 59.5 acres 11 Kenosia Avenue, Danbury Launch: Dirt ramp, shallow pond Regulations: Operating a boat propelled by an internal combustion engine is prohibited Parking: 6 spaces



Candlewood Lake Pumpout Boat See # B21- Brookfield



DARIEN

D3- Darien Regulations

Slow-no-wake in the following waters: Noroton Bay, Noroton Harbor, Ziegler's Cove, Scott Cove, Tokeneke Beach Cove, Five Mile River and near the Fish Islands. Rafting of more than three (3) vessels prohibited.

D4- Darien Boat Club

(Darien Harbor) VHF 9 or 203-655-1927 Apr 15 - Nov 30, Daily, 8 am - 10 pm



East Norwalk Blue, Inc. Pumpout Boat

See #N34 - Norwalk



DEEP RIVER

D5- SHM Deep River Marina

(Connecticut River) VHF 9 or 860-526-5560 May 1 - Oct 31, Mon - Fri, 8 am - 4:30 pm; Sat -Sun, 8 am - 5 pm



D6- Connecticut River Pumpout

(Haddam, Chester, Deep River, Essex, Lyme, Old Lyme, Old Saybrook) See # E23- Essex



DERBY

Lake Housatonic State Park

(Seymour, Oxford, Derby, Shelton) See # S7- Shelton

D7- Witek Park Reservoir

34.22 acres upper & 10.3 acres lower, Hill Road, Derby Regulations: Open dawn to dusk. Boating by City permit only. No internal combustion engines. No electric motors except for persons with qualifying disabilities. PFDs must be worn at all times. Launch from designated area only. On upper reservoir boaters must remain at least 50 feet from residential shoreline.

Parking: 150 upper & 20 lower



DURHAM

D8- Millers Pond Regulations

32.6 acres

The use of internal combustion engines prohibited.

EAST HADDAM

E1- Bashan Lake - 273 acres End of Ballahack Road No. 1. East Haddam

Launch: Narrow, rocky channel Regulations: 35 mph limit. 6 mph limit from ½ hour after sunset to 8 am No sitting on deck, bow or gunwale. No person shall tow more than two

water skiers simultaneously. Vessels towing water skiers shall proceed in a counterclockwise direction. Parking: 15 spaces



E2- Lake Hayward (Shaw Lake)

172 acres 342 East Shore Drive, East Haddam Regulations: Use of internal combustion engines prohibited. Parking: 5 spaces



E3- Moodus Reservoir (Lower)

486 acres 100 Mott Lane, East Haddam Regulations: 35 mph limit. 6 mph limit from 1/2 hour after sunset to 8 am No sitting on deck, bow or gunwale. No person shall tow more than two water-skiers simultaneously. Vessels towing water-skiers shall proceed in a counterclockwise direction.

Parking: 10 spaces



E4- Moodus Reservoir (Upper)

486 acres; 3 Launching Area Road, East Haddam Regulations: Same as Lower Moodus Reservoir (above).

Parking: 10 spaces





Pickerel Lake

(Colchester, East Haddam) See # C15- Colchester

E5- Salmon River

(Connecticut River) 117E Haddam Moodus Road, East Haddam. Access is flooded at times during the spring months. Regulations: See # O7- Connecticut River



E6- Town of East Haddam-FTB

(Connecticut River) 860-873-5021 Power Avail.: None Max LOA: 30+ ft Hrs: May - Oct, 24/7

Fees: Daily: 0-2 hrs, N/C; Nightly fee: \$2/ft (2-4 hrs); \$4/ft Overnight

Fuel Avail.: None



EAST HAMPTON

E7- Lake Pocotopaug Regulations 511.7 acres

40 mph speed limit and motorboats not to exceed Slow-No-Wake (SNW) between 1/2 hour after sunset and 7 am SNW within 200 feet of shore, dock, pier, float, or anchored or moored vessel unless taking off with a water-skier or within 50 feet of other vessels. Beaching of vessels on community/ public beaches prohibited. All motors must be complete with proper cover. Towing or launching into the air of persons prohibited. Ski jumps prohibited without permission. A vessel may tow no more than two persons at any one time. Vessels with built-in toilets capable of overboard discharge prohibited. Portable toilets discharge prohibited.

EAST HAVEN

Lake Saltonstall

(Branford, East Haven) See # B9- Branford

Branford Town Pumpout Boat

See #B12- Branford



EAST LYME

E8- Dodge Pond - 34.3 acres 15 Lake Avenue Ext, East Lyme Launch: Shallow pond Regulations: Use of all motors prohibited Parking: 30 spaces



E9- Gorton Pond - 52.4 acres 95 Kevin Road, East Lyme Regulations: 8 mph. no water-skiing. Use of personal watercraft prohibited.

Parking: 15 spaces



E10- Pattagansett Lake - 128 acres 290 Boston Post Road, East Lyme Regulations: 8 mph limit, no water skiing except for the period of Jun 15 to first Sun after Labor Day, when speeds in excess of 8 mph and water skiing are permitted between 11 am and 6 pm Parking: 15 spaces



E11- Powers Lake - 144 acres 179 Whistletown Road, East Lyme Regulations: 8 mph limit, no water skiing

Parking: 20 spaces



E12- Cini Memorial Park

(Niantic River) 22 Main St. Under the west end of the Niantic River Bridge. Regulations: See # E14-Niantic River

Launch is owned and operated by the Town of East Lyme. Parking: 80 spaces





E13- Grand Street

(Niantic River) Located at the end of Grand St. Regulations: See # E14-Niantic River

Launch is owned and operated by the Town of East Lyme.



E14- Niantic River Regulations

6 mph speed limit within: (a) federal navigation channel, (b)200 ft. of shore-upper Niantic River, (c) Pattagansett River Estuary area (see signs), (d) 100 ft. of shore, dock, pier, float or anchored or moored vessel. No obstruction of channels or fairways. Swimming prohibited in channels, water skiing prohibited in channels/ anchorages. within 200 ft. of shore in upper Niantic River, in Pattagansett River restricted speed area, and within 100 ft. of any dock, pier, float or anchored or moored vessel.

E15- Port Niantic Marina

(Niantic River) 860-739-2155 May 1 - Oct 15, Daily, 8 am - 4 pm





E16- Niantic Dockominium Association

(Niantic River) 860-739-8585 Mar 15 - Nov 15, Daily, 8 am - 5 pm;





E17- Niantic River Pumpout Boat

(Niantic River) VHF 68 or 860-287-2774 May 24 - Sep 2, Fri - Mon, 9 am - 5 pm; Sep 7 - Oct. 27, Sat - Sun, 9





EASTFORD

E18- Halls Pond - 81.5 acres 80 Kennerson Road, Eastford Regulations: 8 mph limit, no waterskiing Parking: 5 spaces



ELLINGTON

E19- Crystal Lake - 183 acres 100 West Shore Road, Ellington Regulations: 6 mph limit sunset to 9 am and on Sun. from noon to 3 pm, 45 mph limit at other times. No person shall operate a personal watercraft, jet-ski type vessel. No person shall tow anyone or anything, except a disabled vessel, with a motorboat on Sun, from noon until 3:00 pm. No kite-skiing or parasailing. No towing of more than two water-skiers. No water-skiing from 4 pm to 10 am from the third Sat. in Apr to third Sat. in May. An operator of a vessel towing a water-skier shall proceed in a counterclockwise direction around the lake. No mooring over 75 feet from shore. No discharge of sewage or boat camping overnight without a no-discharge toilet aboard. Parking: 7 spaces



Shenipsit Lake- 532 acres See # T4- Tolland

ENFIELD

E20- Kings Island

(Connecticut River) 50 Parsons Road, Enfield Launch jointly owned and operated by the DEEP and Northeast Utilities. Parking: 20 spaces



ESSEX

E21- Essex Regulations

Middle Cove and all fairways, mooring areas and anchorages in Essex - water skiing and obstruction of free use prohibited; no swimming in designated channels and fairways and no discharging of any untreated sewage into the waters of Essex Harbor.

E22- SHM Dauntless Marina

(Connecticut River) VHF 68 or 860-767-8267 Apr 15 - Nov 15, Daily, 8 am - 5 pm





E23- Connecticut River Pumpout Boat

(Haddam, Chester, Deep River, Essex, Lyme, Old Lyme, Old Saybrook)

VHF 72 or 860-463-9753 May 15 - Jun 30, weekends and holidays 9 am - 5 pm; Jul 1 - Aug 31, Sat - Thu (with Fri as a makeup day) 9 am - 5 pm; Sep 1 - Oct 27, weekends and holidays 9 am - 5 pm and additional service as needed based on boater demand and special events.





F1- Fairfield Regulations

All Fairfield waters -no mooring or abandoning of vessels without Park Commission approval.

F2- Pequot Yacht Club

(Southport Harbor) VHF 69 or 203-255-5740 May - Sep 2, 8am - midnight; Sep 3 - Oct, 8 am - sunset (call for appointment)



F3- South Benson Marina

(Ash Creek) 203-400-2838 Apr 15 - Nov, Daily, 10 am - 6 pm





East Norwalk Blue, Inc. Pumpout **Boat**

See # N34 - Norwalk





FARMINGTON

Batterson Park Pond

(New Britain, Farmington) See # N2- New Britain

GLASTONBURY

G1- Diamond Lake Regulations

30 acres

Vessels with motors attached prohibited.

GOSHEN

G2- Dog Pond - 65.8 acres 160 Town Hill Road, Goshen Parking: 4 spaces



Mohawk Pond - 16.2 acres (Cornwall, Goshen) See # C21- Cornwall

G3- Tyler Lake - 187 acres 12 Park Road, Goshen Parking: 5 spaces



G4- West Side Pond - 41.9 acres 330 West Side Road, Goshen Parking: 3 spaces



GRANBY

G5- Manitook Lake Regulations

54 acres

5 mph limit in restricted areas. Use of motors in excess of 71/2 hp prohibited on Sat.

GREENWICH

G6- Greenwich Regulations

Inner Harbor, including Byram Harbor, Greenwich Harbor, Cos Cob Harbor, Greenwich Cove, Tomac Creek, Port Chester Harbor- 5 mph limit and no water skiing. Outer Harbor, bounded by Byram Point, Great Captain Island, Little Captain Island. Greenwich Point - vessels to proceed at Slow-No-Wake speed when passing other vessels. Island Beach — vessel operation prohibited within 400 feet except for discharge of passengers at float and use of boat access area. Main Beach (E. Greenwich Point) - vessel operation prohibited within 500 feet except at south end of beach near rocky area.

G7- Beacon Point Marine

(Mianus River) 203-661-4033

May 1 - May 24 and Sep 3 - Nov 15, Daily, 8 am - 4:30 pm; May 25 - Sep 2, Daily, 8 am - 8 pm





G8- Grass Island Municipal Marina

(Greenwich Harbor) 203-618-9695

May - Oct 15, Daily, 24 hours





G9- Mianus River Boat & Yacht Club

(Mianus River) 203-869-4689

Apr - Nov, Daily, 24 hours





G10- SHM Yacht Haven Marina **Pumpout Boat**

(Mianus River, Greenwich Harbor, Stamford Harbor) See #S15 - Stamford





GRISWOLD

G11- Glasgo Pond - 168 acres (Pachaug State Forest) 45 Hillview Heights, Griswold Parking: 20 spaces



G12- Hopeville Pond - 137 acres (Hopeville Pond State Park)

844 Hopeville Road, Griswold Launch: Open from the Fri before the third Sat in Apr through Nov 8 am to sunset.

Regulations: 8 mph limit, no water skiing. Parking: 20 spaces







G13- Pachaug Pond - 841 acres (Pachaug State Forest) 945 Voluntown Road, Griswold Regulations: No water-skiing within 1,000 feet of the dam. Parking: 40 spaces



GROTON

G14- Bayberry Lane

150 Bayberry Lane, Groton Launch: Very crowded, may flood at high water levels above 3.5 ft

Regulations: See #G19 Pine Island Bay and Baker's Cove Parking: 30 spaces



G15- Bluff Point

(Bluff Point State Park) 44 Depot Road, Groton Launch is at the end of the road to the west of the park entrance. Regulations: See #G19 Pine Island Bay and Baker's Cove Parking: 40 spaces



G16- Mystic River

600 River Road, Groton Regulations: See #G18 Mystic River Parking: 8 spaces



G17- K.E. Streeter

(Thames River) 58 Fairview Avenue, Groton Regulations: See # N13- Thames River

Parking: 25 spaces



G18- Mystic River Regulations

(Groton -Stonington) Slow-No-Wake: (Area 1) Between the entrance to the Mystic Harbor and Red Navigation Marker #22, excluding Beebe Cove. Entrance to Mystic Harbor is a line beginning at the southernmost tip of Mouse Island, east to Red Navigation Buoy "4" (Whale Rock), to Green Navigation Buoy "9", to the northern tip of Ram Island and the southernmost tip of Mason Point, and (Area 2) from Red Navigation Buoy "26" northward to Green Navigation Buoy "53".



G19- Pine Island Bay and Baker's **Cove Regulations**

For the period of May 15 - Sep 15, in the area bounded on the west by a line extending from the southernmost point of Avery Point to the westernmost point of Pine Island and bounded on the east by a line extending from the southernmost point of the east bank of Baker Cove to the westernmost point of Bushy Point, all motorboats must operate at Slow-No-Wake and no water skiing is permitted.

G20- Mystic Shipyard

(Mystic River) VHF 9, 68 or 860-536-6588 Apr 1 - Dec 1, Daily, 8 am - 8 pm



G21- Noank Shipyard

(Mystic River) VHF 9 or 860-536-9651 Memorial Day Weekend - Labor Day, 9 am - 5 pm; after summer hours as needed.



G22- Noank Village Boatyard

(Mystic River) VHF 72 or 860-536-1770 Mem. Day Weekend - Columbus Day, Daily, 24 hours (weather permitting through Dec 1.)



G23- Shennecossett Yacht Club

(Pine Island Bay) VHF 68 or 860-449-8279 May 11 - Oct 21, Daily, 8 am - 7 pm



G24- Spicer's Noank Marina

(West Cove) VHF 68 or 860-536-4978 May 1 - Columbus Day: call for availability





G25- Shrink the Boat L.L.C. Pumpout Boat

(Mystic River, Noank, Groton Long Point)

VHF 68 or 860-245-6002 or petesmarineservices.com

Memorial Day weekend - Columbus Day. Daily, 8 am - 4 pm. After Columbus Day - Nov 1, all service areas by appointment only on-line.



GUILFORD

G26- East River

168 Circle Beach Road, Guilford Regulations: No person shall operate any vessel in the East River, within Sluice Creek, within Sluice Basin, in the Guilford Channel, to a line of intersection from the Jacobs Beach breakwater southwest of Buoy C-13 or in the West River and south thereof to the southernmost point of Chaffinch Island at a speed greater than four miles per hour. Parking: 25 spaces



G27- Town Marina

505 Whitfield St, Guilford Launch is owned and operated by the Town of Guilford. Fee: \$70 season pass or \$6/day Regulations: See# G26- Guilford Parking: 20 spaces







G28- Quonnipaug Lake - 98.7 acres; 4240 Durham Road, Guilford Regulations: 6 hp limit. Motorboat operation prohibited between 9 pm and 6 am

Parking: 8 spaces



G29- Lake Menunkatuck Regulations

6 hp limit.

G30- West Lake Regulations

6 hp limit. Motorboat operation prohibited between 9 pm and 6 am

G31- Guilford Yacht Club

(West River) VHF 71 or 203-415-3427 May 1 - Oct 31, Daily, 9 am - 6 pm



Branford Town Pumpout Boat See # B12- Branford



HADDAM

H1- Haddam Meadows

(Haddam Meadows State Park-Connecticut River) 2 Island Dock Road, Haddam Launch: In State Park, at the end of the road.

Regulations: See # 07- Connecticut River





H2- Higganum Reservoir

30.8 acres (Higganum Reservoir State Park) 155 North Dish Mill Road, Haddam Launch: No ramp

Regulations: 8 mph limit, no water skiing

Parking: 4 spaces



H3- DAMAR Ltd./Midway Marina

(Connecticut River) 860-345-4330 Jun 1 - Oct 31, Daily, 24 hours



H4- Connecticut River Pumpout Boat

(Haddam, Chester, Deep River, Essex, Lyme, Old Lyme, Old Saybrook) See # E23- Essex





HAMDEN

H5- Lake Wintergreen - 45 acres (West Rock Ridge State Park) 29 Main Street, Hamden Launch: Water is 200 feet from parking area. Regulations: Use of internal combustion engines prohibited. Parking: 30 spaces





HAMPTON

H6- Hampton Reservoir

88.3 acres (Nachaug State Forest) 400 Kenyon Road, Hampton Regulations: Use of internal combustion engines prohibited. Parking: 3 spaces



H7- Pine Acres Lake - 190 acres (James L. Goodwin State Forest) 37 Potter Road, Hampton Launch: In Goodwin State Forest. Launch is on the right. Dirt ramp. Regulations: Use of internal combustion engines prohibited. Parking: 15 spaces



HARTFORD

H8- Charter Oak Landing

(Connecticut River) I-91. Exit 27. Go east off the exit and take the first left onto Brainard Rd., then left onto Reserve Rd. Charter Oak Landing is on the right. Launch is owned by the City of Hartford and operated by Riverfront Recapture.

Regulations: See # O7- Connecticut River

Parking: 26 spaces





H9- Riverside Park

(Connecticut River) I-91, Exit 33, east on Jennings Road. Take first right, then next left to Riverside Park and launch area. Launch is owned by the City of Hartford and operated by Riverfront Recapture.

Regulations: See # O7- Connecticut River

Parking: 30 spaces





HARTLAND

H10- Howells Pond - 14.3 acres Dish Mill Road, Hartland Regulations: Use of internal combustion engines prohibited. Parking: 10 spaces



HEBRON

H11- Holbrook Pond - 83.3 acres 142 Gilead Street, Hebron Launch: Shallow launch conditions. Regulations: 8 mph limit, no water skiina.

Parking: 50 spaces



H12- Gay City Pond Regulations 2 acres

All vessels prohibited.

KENT

K1- Hatch Pond - 71.5 acres 2 Bulls Bridge Road, Kent Launch: Shallow pond, weed problems.

Regulations: 8 mph limit, no water skiina.

Parking: 10 spaces



K2- Lake Waramaug - 656 acres (Lake Waramaug State Park) 30 Lake Waramaug Road, Kent Launch: Approximately 150 ft. carry to water.

Regulations: From May 15 through Sep 15. inclusive. Slow-No-Wake in the cove adjacent to the State Park in northernmost 1,300 feet of the cove. 12 HP limit. Seaplanes prohibited. Call 860-868-6427 for vessel inspection prior to launching. A total of only 20 non-residents are allowed on the water through the town and state park launches. Also See # W3- Washington regulations

Parking: 15 spaces (13 non-town resident parking).





K3- Leonard Pond - 20 acres 74 South Kent Road, Kent Launch: Approximate 100 ft carry to water.

Parking: 3 spaces



KILLINGLY

K4- Alexander's Lake Regulations

215 acres Motors limited to 12 cubic inches (approx. 10 hp).

K5- Killingly Pond Regulations

(Killingly Pond State Park) 122 acres Motors are limited to 12 cubic

inches (approx. 10 hp).

K6- Quinebaug Pond (Wauregan Reservoir) - 87.6 acres

(Quinebaug Lake State Park) 75 Shepard Hill Road, Killingly. Launch: dirt ramp.

Regulations: Use of internal combustion engines prohibited. Parking: 12 spaces



K7- Ross Pond - 31 acres

(Old Furnace State Park) 223 Ross Road, Killingly Regulations: Use of internal combustion engines prohibited. Parking: 30 spaces



K8- Tetreault Pond Regulations

8 mph limit, no water skiing.

KILLINGWORTH

K9- Schreeder Pond (Chatfield **Hollow Pond) Regulations**

3 acres

All vessels prohibited.

LEBANON

L0-Savin Lake Regulations

Use of internal combustion engines prohibited.

LEDYARD

L1- Bush Pond Regulations

(Ledyard, North Stonington) Regulations: 5 mph limit, no water skiina.

L2- Lantern Hill Pond - 23.1 acres 734 Lantern Hill Road, Ledvard Launch: Approach to ramp is difficult.

Parking: 6 spaces




L3- Poquetanuck Cove

Launch: Rte. 12, take first road southwest of Poquetanuck Cove Bridge to launch site. Launch is owned and operated by the Town of Ledyard. Parking: 4 spaces



EMPTY/DRIFTING CRAFT = EMERGENCY RESPONSE



Cost of response helicopter: \$11,408 PER HOUR

Cost of response boat: \$3,735 PER HOUR

Your cost to *prevent* unnecessary response:

Use an "If Found" sticker to identify your paddle craft. Doing so helps Search and Rescue responders determine if a true emergency exists, prevents unnecessary searches saving tax pavers thousands of dollars in associated search cost, and enables the paddle craft to be returned to its rightful owner.

To get your FREE sticker, contact the State of Connecticut Department of Energy and Environmental Protection at: Phone: 860-434-8638 Email: deep.boating@ct.gov



Vessel Identification Sticker IF FOUND - CONTACT

Name:

Phone:

To report a boating emergency in Connecticut's navigable marine waters, use VHF Ch.16 or call US Coast Guard (203) 468-4401. On inland waters call 911.

Use waterproof marker. Place in a visible, weather protected area.

L4- Stoddard Hill

(Stoddard Hill State Park Scenic Reserve-Thames River) 1942 Route 12, Ledyard Regulations: See # N13- Thames River Parking: 20 spaces



LISBON

L5- Blissville Pond Regulations 50 acres:

Use of all motors prohibited.

L6- Shetucket River

Rte. 169, turn north onto Wheelabrator Corp. access road. Launch is on the left. Boat launch is owned and operated by town of Lisbon. Closed Dec 1 to Mar 1. Parking: 6 spaces



LITCHFIELD

L7- Bantam River Regulations

Use of internal combustion engines prohibited

L8- Mount Tom Pond -56.3 acres (Mount Tom State Park) 20 Mt. Tom Road, Litchfield. Launch: In State Park Regulations: Use of internal combustion engines prohibited. Parking: 9 spaces







LYME

L9- Hadlyme Ferry

(Connecticut River) 154 Ferry Road, Lyme. Adjacent to the Hadlyme Ferry. Regulations: See # 07- Connecticut River

Parking: 10 spaces



L10- Norwich Pond - 29 acres (Nehantic State Forest) Keeny Road, Lyme Launch: In Nehantic State Forest Regulations: Operation of motorboats prohibited.

Parking: 9 spaces



L11- Uncas Pond (Hog Pond)

516 Keeny Road, Lyme On access road in Nehantic State Forest. Travel over same road that provides access to Norwich Pond. Regulations: Operation of motorboats prohibited Parking: 15 spaces



L12- Hamburg Cove Regulations

(Connecticut River) 6 mph limit (enforced by Harbor-

L13- Reynolds' Garage & Marine

(Hamburg Cove) 860-434-0028

Pumpout Information

May - Nov, Mon - Fri, 8 am - 5 pm; Sat. 9 am - 4 pm

FTB information

Power Avail.: 30 amps

Max LOA: 40 ft

Hrs: Memorial Day - Labor Day, Mon - Fri 8 am - 5 pm, Sat 9 am - 4 pm Fees: Call for pricing and availability

Fuel Avail.: None





Connecticut River Pumpout Boat (Haddam, Chester, Deep River,

Essex, Lyme, Old Lyme, Old Saybrook) See # E23- Essex





MADISON

M1- Hammonasset Beach

(Hammonasset Beach State Park) 1288 Boston Post Rd. (Rte. 1) Madison

Launch: Located in park at Meigs Point. Launching over wide sandy

Regulations: See # M2- Madison Parking: 35 spaces







M2- Madison Regulations

All shores - 6 mph limit and no water-skiing within 100 yards of shore.

MANSFIELD

M3- Mansfield Hollow Lake (Naubesatuck) - 460 acres (Mansfield Hollow State Park) Bassett Bridge Rd, Mansfield. Launch is owned by US Army Corps of Engineers.

Regulations: 8 mph limit, no water skiina

Parking: 50 spaces







MARLBOROUGH

M4- Lake Teramuggus Regulations - 83 acres

Motors are limited to 3.3 hp.

MERIDEN

Black Pond

See # M9- Middlefield

M5- Hanover Pond Regulations

The operation of any remote-controlled craft prohibited. Steerage speed only for all vessels.

MIDDLEBURY

M6- Hop Brook Lake - 26 acres Launch is owned and operated by US Army Corps of Engineers. Fee: \$5 Regulations: Non-motorized vessels and boats with electric motors only. Park is open third Sat in Apr until Columbus Day, 8 am to sunset. Parking: 50 spaces





M7- Lake Quassapaug

Regulations - 271 acres (Middlebury, Woodbury) Motorboats shall not be operated at night between 11 pm and 6 am Daytime speed limit is 25 mph except from third Sat in Apr to the first Tue after Labor Day, daytime limit is 6 mph.

MIDDLEFIELD

M8- Beseck Lake - 116 acres 212 Bailevville Road, Middlefield Launch: Crowded on weekends: shallow waters in northern end of lake. Regulations: 8 mph limit, no water skiing except for the period Jun 15 to first Sun. after Labor Day when speeds in excess of 8 mph and water skiing are permitted between 11 am and 6 pm

Parking: 20 spaces



M9- Black Pond - 76 acres 1690 East Main Street, Middlefield Regulations: Use of internal combustion engines prohibited. Parking: 10 spaces



MIDDLETOWN

M10- Crystal Lake - 32.4 acres 244 Livingston Road, Middletown Launch: Same entrance as Middletown Park. Launch is operated by the City of Middletown. Regulations: Use of electric motors is permitted. Closed Dec 1 to Mar 1.



M11- Dooley Pond - 18.5 acres 61 Brush Hill Road, Middletown Regulations: 8 mph limit, no water skiing

Parking: 20 spaces



MILFORD

M12- Housatonic River

686 Naugatuck Avenue, Milford Regulations: See # M14- Housatonic River

Parking: 53 spaces



M13- Milford Harbor Regulations

Wepawaug River, Indian River, Beard's Creek seaward to a line from Welches Point to Charles Island to Silver Beach, also within 100 feet of channel from harbor entrance south to red buoy #4 and green can 5 - 6 mph when passing boats and anchorages. No water skiing in Gulf Pond or within 200 feet of a designated channel or anchorage.

M14- Housatonic River Regulations

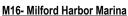
(Milford, Shelton, Stratford) No person shall operate a motor-boat in excess of Slow-No-Wake: (A) when passing marinas, yacht clubs, fuel docks, anchorages and docks, boat launches and congested areas. (B) Within the following specific areas:(1) the area bounded northerly by a point five hundred feet upstream from navigation aid #4 and bounded southerly by a point five hundred feet downstream from navigation aid #3; (2)

the channel east of Nells Island and all channels, creeks or water- ways within the Charles E. Wheeler Wildlife Management Area, including Nells Island; 3) the area bounded northerly by the Devon railroad bridge between Milford and Stratford and bounded southerly by navigation aid #14; and (4) the area bounded northerly by the northernmost tip of Wooster Island and bounded southerly by the southermost tip of Wooster Island.

M15- Milford Boat Works

(Milford Harbor) VHF 68 or 203-877-1475 Memorial Day weekend-Columbus Day, Mon - Fri, 8 am - 4:30 pm





(Milford Harbor) VHF 68 or 203-877-1475 Memorial Day weekend-Columbus Day, Daily, 9 am - 7 pm



M17- Milford Lisman Landing

(Milford Harbor) VHF 9 or 203-874-1610 May - Oct, Daily, 7 am - 8 pm



M18- Port Milford Marina

(Milford Harbor) 203-301-2223 May - Oct, Daily, 8 am - 4 pm



Town of Stratford Pumpout Boat See # S27- Stratford



MONROE

Lake Zoar See # S9- Southbury

MONTVILLE

Gardner Lake

See # S1- Salem

MORRIS

M19- Bantam Lake - 947 acres 16 Palmer Road, Morris Regulations: 6 mph limit in Nick's Cove. Boats towing waterskiiers not

permitted within 150 feet of shore, except taking off or landing, no riding on deck, no motors 11 pm to 5 am, no kite skiing or parasailing without permission.

Parking: 20 spaces



NEWTOWN

N1- Lake Lillinonah - 1,547 acres (Pond Brook) 162 Hanover Road Newtown Regulations: See # B20- Bridgewater Parking: 60 spaces



NEW BRITAIN

N2- Batterson Park Pond

140 acres 456 Alexander Rd, New Britain Regulations: Use of internal combustion engines prohibited. Watercraft launched and recovered only at the state boat ramp. Parking: 25 spaces



NEW CANAAN

N3- New Canaan Town Park **Ponds Regulations**

Use of vessels prohibited without permission of Director of Recreation.

NEW FAIRFIELD

N4- Ball Pond - 82.5 acres 9 Ball Pond Rd, New Fairfield Regulations: Vessels with motors attached prohibited. Parking: 8 spaces



N5- Candlewood Lake

(Squantz Cove) - 5,064 acres (Squantz Pond State Park) Old Bogus Road, New Fairfield Regulations: See # D1- Danbury Parking 75 spaces



N6- Squantz Pond - 270 acres (Squantz Pond State Park) Short Woods Road, New Fairfield Regulations: Vessels launching from State boat launch are prohibited from using a motor or combination of motors in excess of 25 HP. Larger

motors may be attached but the propeller must be removed and the motor inclined out of the water or as high as possible. No motorized vessels may land or unload passengers or equipment on DEEP-owned property outside of the launch area. 45 mph daytime limit, 25 mph limit from 1/2 hour after sunset to 1/2 hour before sunrise. M.S.D. (toilet) on vessels shall not be capable of overboard discharge. Parking: 25 spaces









NEW HARTFORD

West Hill Pond

See # B2- Barkhamsted

NEW HAVEN

N7- Lighthouse Point

(Lighthouse Point Park) 2 Lighthouse Road, New Haven Launch is located within the park. It is owned and operated by the City of New Haven. Parking: 60 spaces





N8- City of New Haven - FTB

(New Haven Harbor) 203-410-7065

Power Avail.: 30/50 amps Max LOA: 100+ ft

Hrs: May 1-Oct 31, Daily 8 am-5 pm Fees: \$5/ft Fuel Avail.: None



N9- Long Wharf Pier

(New Haven Harbor) Memorial Day Weekend - Columbus Day, Daily, 24hrs (self-serve).



N10- Pequonnock Yacht Club

(New Haven Harbor) VHF9 or 203-773-9469. Apr 1 - Oct 31, Daily, 8 am - 5:30 pm, and upon request at other times





N11- Quinnipiac River Marina

(Quinnipiac River) 203-376-3116 Apr 1 - Nov 1, Daily, 9 am - 5 pm



N12- Waucoma Yacht Club

(Quinnipiac River) 203-789-9530

Apr - Nov, Mon - Fri, 12 pm - 6 pm



Branford Town Pumpout Boat

See # B12- Branford



NEW LONDON

N13- Thames River

1 State Pier Road, New London Regulations: On the Thames River (New London) 6 mph limit within 200 feet of any dock, pier or wharf. Use of a vessel under power prohibited within 200 feet of a bathing beach or area or bathing raft or float in New London. Dead slow speed permitted through entrance to Alewife Cove and to moorings in New London. No boats within 350 feet of bathing beach. Parking: 50 spaces



N14- City of New London - FTB

(Thames River) 860-443-3786 Call or email harbormaster at bjneff1369@sbcqlobal for

availability. Power Avail.: 30/50 amps Max LOA: 100+ ft

Hrs: Memorial Day - Labor Day Fees: \$35/day for moorings. Call for slip pricing Fuel Avail.: None



N15- Crocker's Boatyard, Inc.

(Shaw's Cove) VHF 9 or 860-443-6304 Mar 1 - Nov 30, Daily, 8 am - 4:30





N16- Ferry Slip Dockominium Association

(Thames River) 860-460-8957 Memorial Day weekend - Labor Day, Daily, 9 am - 5 pm



N17- New London City Pier

(Thames River) VHF 9 or 860-443-3786 Memorial Day weekend - Labor Day, Daily, 24hrs





N18- Thamesport Marina

(Thames River) **Pumpout information**

VHF 9 or 860-442-1151 May 1 - Oct 31, Daily, 9 am - 5 pm

FTB information Power Avail.: 30/50 amps Max LOA: 100+ ft

Hrs: May 1 - Oct 31, Daily 9 am - 5 pm

Fees: \$3/ft Fuel Avail.: Gas/Diesel



N19- Shrink the Boat, L.L.C. **Pumpout Boat**

(Lower Thames River, Pine Island Bay) See #G25 - Groton



NEW MILFORD

N20- Housatonic River Regulations Vessels are prohibited from

approaching within 300 feet on upstream side and downstream side of Bleachery Dam.

Lake Zoar

See # S9- Southbury

Lake Lillinonah

See # B20- Bridgewater

NORFOLK

N21- Tobey Pond Regulations

Vessels with motors prohibited.

N22- Wood Creek Pond

145 acres 428 Ashpohtag Road, Norfolk Launch: Shallow pond. Parking: 12 spaces



NORTH STONINGTON

N23- Anderson Pond (Blue Lake)

56.6 acres 441 Cossaduck Hill Road, North Stonington Parking: 8 spaces



N24- Billings Lake - 97.4 acres 100 Billings Lake Road, North Stonington Parking: 6 spaces



Bush Pond

See # L1- Ledyard

N25- Hewitt Pond Regulations

3 acres

Use of internal combustion engines prohibited.

N26- Lake of Isles - 88.7 acres Lake Isles Road, North Stonington Launch: Gravel launch Regulations: 8 mph limit Parking: 10 spaces



N27- Long Pond - 109 acres 690 Lantern Hill Road. North Ston-

Regulations: 5 mph limit, no water skiina

Parking: 35 spaces



N28- Wyassup Lake - 101 acres 145 Wyassup Lake Road, North Stonington

Regulations: 8 mph limit, no waterskiing except for period Jun 15 to first Sun. after Labor Day, when speeds in excess of 8 mph and water-skiing are permitted between 11 am and 6 pm. No towing of surf boards or water-skiers at any time between the islands and the east shore. Parking: 8 spaces



NORWALK

N29- Norwalk Regulations

6 mph, minimal wake: Five Mile River: within 300 feet of shore between Five Mile River and Noroton Point: Wilson Cove (Noroton Point to Tayern Island to the knob of Wilson Point); portions of Village Creek; the entire inner harbor (Keyser Point to light #10 to Round Beach to Calf Pasture Beach); and within 300 feet of Calf Pasture Beach.

N30- City of Norwalk-FTB

(Veterans Park) 203-829-8892

Power Avail.: 30/50 amps Max LOA: 100+ ft

Hrs: May - Oct, 7 am - 9 pm Fees: 8 am - 4pm \$1/ft, 4 pm - 12 am \$1/ft, 12 am - 8 am \$1/ft Fuel Avail.: None



N31- Norwalk Cove Marina

(Charles Creek) VHF 9, 72 or 203-838-7600 May - Oct, Mon - Fri, 8 am - 7 pm; Sat - Sun, 8 am - 6 pm



N32- Norwalk Visitor's Dock

(Norwalk Harbor) VHF 9 or 203-829-8892 Apr 1 - Oct 31, Daily, 24 hours





N33- Rex Marine Center

(Norwalk River) 203-866-5555 May 1 - Nov 30. Daily. 8:30 am -4:30 pm



N34- East Norwalk Blue, Inc. **Pumpout Boat**

(Darien, Norwalk, Westport and Fairfield) VHF 77 or 203-857-1077 May 15 - Oct 30, Wed - Sun, 10 am - 4 pm



NORWICH

N35- Bog Meadow Pond Regu-

Use of boats and canoes prohibited.

N36- The Marina at American Wharf (Thames River)

VHF CH 68 or 860-886-6363 Apr 15 - Oct 15 Daily, 8 am - 6 pm



N37- American Wharf Pumpout Boat

(Thames River) VHF 68 or 860-886-6363 Apr 15 - Oct 15, Daily, 8 am - 6 pm





OLD LYME

O1- Four Mile River

99 Old Cart Path, Old Lyme Launch: Shallow launch conditions at low tide; clearance problem at high tide. Parking: 55 spaces



02- Great Island

99 Smith Neck Road, Old Lyme Launch: Shallow at low tide Regulations: See # O7- Connecticut River

Parking: 35 spaces



O3- Lieutenant River

17 Shore Road, Old Lyme Parking: 3 spaces



O4- Rogers Lake - 260 acres 102 Grassy Hill Road, Old Lyme Regulations: Marine heads are prohibited. Boats propelled by airplane propeller, fan or ducted fan are prohibited. Parasails are prohibited. Maximum of two water-skiers per boat. Personal watercraft operation permitted from 10 am to 6 pm Mon through Fri and 10 am to 7 pm Sat and Sun. No person shall operate any boat on Rogers Lake which is propelled by an engine having a horsepower exceeding 135. Motor-powered craft prohibited beyond sign in cove at northwest end of lake. Boat traffic to proceed in southerly direction only on west side of Picnic Island, south- westerly direction only in excess of steerage way between Picnic Island and Whale Island, counterclockwise pattern throughout lake when in excess of steerage way speed. Speed limits: year-round, sunset to 10 am. 6 mph; steerage way with no wake in cove by Hains Park and in boat launch channel. Parking: 20 spaces



O5- CT DEEP Marine Headquar-

ters (Connecticut River) VHF 9 or 860-434-6148 Memorial Day weekend - Oct 31, Mon - Fri, 9 am - 4 pm; Sat - Sun and holidays, 10 am - 5 pm





Connecticut River Pumpout Boat

(Haddam, Chester, Deep River, Essex, Lyme, Old Lyme, Old Savbrook)





OLD SAYBROOK

O6- Baldwin Bridge

(Connecticut River) 220 Ferry Road, Old Saybrook Regulations: See # 07- Connecticut River

Parking: 75 spaces







07- Connecticut River Regulations

(Old Saybrook- Hartford) Shad fishing occurs on the Connecticut River, south of the Putnam Bridge to Long Island Sound. Boaters should use caution, during sundown on Sunday to sundown on Fri, Apr through Jun, to avoid gill nets being used by Shad fisherman. Please be alert for the 1,000 feet nets equipped with small floating lights at each end.

The following overall speed limits shall apply:

(A) A 25 mph nighttime speed limit from 1/2 hour after sunset until 1/2 hour before sunrise on all days of the year.

(B) A 30 mph limit from 1/2 hour before sunrise to 1/2 hour after sunset on Sats and Suns from the Sat preceding Memorial Day to the Sun preceding Labor Day inclusive and on Memorial Day, Independence Day and Labor

(C) 45 mph limit from 1/2 hour before sunrise to 1/2 hour after sunset. Mon through Fri, inclusive, during all seasons, and on Sats. and Suns from the Sat following Labor Day to thee Fri preceding Memorial Day, inclusive. No person shall operate a motor-boat in excess of Slow-No-Wake: (A) When passing marinas, yacht clubs, anchorages and docks, boat launches and congested areas.

(B) Within the following specific areas: (1) The area between the Saybrook breakwaters bounded northerly by the Saybrook inner light and bounded southerly by the Saybrook outer light in Old Saybrook;

(2) The area bounded northerly by

navigation aid Connecticut River light #15 and bounded southerly by the southern most point of Saybrook Point in Old Saybrook;

(3) The area bounded northerly by navigation aid Connecticut River Red Nun #20 and bounded southerly by the railroad bascule bridge in Old

(4) The area bounded northerly by a point 800 feet upstream from the East Haddam Bridge and bounded southerly by a point 1,500 feet downstream from the East Haddam Bridge;

(5) The area bounded northerly by a point 500 feet downstream from the highway bridge in Middletown and bounded southerly by navigation aid Connecticut River light #87;

(6) The area bounded northerly by the navigation aid Connecticut River light #113 and bounded southerly by the water tower on property now or formerly known as the Connecticut Foundry in Rocky Hill;

(7)The area bounded northerly by the railroad bridge (north of the Bulkeley Bridge) and bounded southerly by navigation aid #143 (south of the Charter Oak Bridge).

O8- Oak Leaf Marina - FTB

(Connecticut River) VHF Channel 9 or 860-388-9817 Power Avail.: 30/50/100 amp

Max LOA: 100 ft

Hrs: Apr 1 - Oct 31, Mon - Fri 8 am - 5:30 pm, Sat 8 am - 4 pm, Sun 11 am - 3 pm; Nov 1 - Apr 1 closed Sun Fees: call for prices & availability Fuel Avail.: None



O9- Ragged Rock Marina

(Connecticut River) VHF 9 or 860-388-1049 Apr 1 - Nov 30, Mon - Fri, 9 am - 4





O10- Saybrook Point Marina

(Connecticut River)

Pumpout Information VHF 9 or 860-395-3080

May 1 - Oct.31, Daily; May & Oct 9 am - 5 pm, Jun & Sep, 9 am - 6 pm, Jul & Aug 7:30 am - 7:30 pm

FTB information

Power Avail.: 30/50/100 amps

Max LOA: 240 ft

Hrs: May 1 - Oct 31, Daily 7:30 am - 7:30 pm

Fees: Daily:\$1/ft; Nightly: \$3.95-\$4.50/ft

Fuel Avail.: Gas/Diesel





O11-SHM Ferry Point Marina

(Connecticut River) VHF 9 or 860-388-3260 May 1 - Nov 15, Daily, 24 hours





O12- S&S Marine, LLC

(Connecticut River) **Pumpout information**

860-388-9112

Apr 1 - Dec 31, Mon - Fri, 9 am - 5 pm; Sat. 9 am - 12 pm

FTB information 860-388-9112

Power Avail.: 30/50 amps

Max LOA: 65 ft

Hrs: Apr 1 - Dec 1, Mon - Fri 9 am -

5 pm, Sat 9 am - 12 pm

Fees: Daily: \$1/ft; Nightly \$3.50/ft Fuel Avail.: None







O13- Connecticut River Pumpout Boat

(Haddam, Chester, Deep River, Essex, Lyme, Old Lyme, Old Saybrook)

See # E23- Essex



OXFORD

Lake Housatonic

See # S7- Shelton

Lake Zoar

See # S9- Southbury

PLAINFIELD

P1- Moosup Pond Regulations

95.8 acres

Vessels greater than 18 feet in length or motors greater than 10 hp prohibited.

PLAINVILLE

P2- Hamlin's Pond Regulations

12 acres

Use of internal combustion engines prohibited. Sailboats prohibited. Maximum 3 persons per boat, each person must wear a PFD. Persons under 16 in boat must be accompanied by an adult. Boats prohibited within 50 feet of swimming areas. Rowboats may not exceed14 feet. canoes 16 feet.

P3- Paderewski Pond Regulations

Use of all motors prohibited. Maximum 3 persons per boat and each must wear a PFD. Persons under age 16 in boats must be accompanied by an adult. Boats prohibited within 50 feet of swimming areas. Rowboats and sailboats may not exceed 14 feet, canoes 16 feet.

PLYMOUTH

P4- Lake Winfield Regulations

16 acres

Use of all motors prohibited. Maximum 3 persons per boat, each must wear a PFD. Persons under age 16 in boats must be accompanied by an adult. Vessels prohibited within 75 feet of swimming areas. Rowboats and sailboats may not exceed 14 feet, canoes 16 feet.

P5- Plymouth Reservoir -39 acres 180 North Street, Plymouth

Launch is owned and operated by the Town of Plymouth. Parking: 13 spaces



PORTLAND

P6- Great Hill Pond Regulations

76.1 acres

Use of motors over 6 hp prohibited, 12 mph limit.

P7- Jobs Pond Regulations

36 acres

Use of all motors prohibited.

P8- Petzold's Marine Center

(Connecticut River) 860-342-1196

Apr - Nov, Mon - Fri, 8 am - 5 pm; Sat, 8 am - 1 pm





P9- Portland Boatworks

(Connecticut River) 860-342-1085

May 1 - Nov 1, Daily, 8 am - 4:30 pm





P10- Portland Riverside Marina

(Connecticut River) 860-342-1911

May 1 - Oct 15, Daily, 8 am - 5 pm





P11- Yankee Boat Yard & Marina

(Connecticut River) VHF 68 or 860-342-4735 May 15 - Dec 30, Daily, 7am - 7 pm





PRESTON

P12- Amos Lake - 113 acres 158 Preston Plains Rd., Preston Regulations: 8 mph limit, no waterskiing except for period Jun 15 to first Sun after Labor Day, when speeds in excess of 8 mph and water skiing are permitted between 11 am and 6 pm. Parking: 25 spaces



P13- Avery Pond - 50.6 acres 45 Lynn Drive, Preston Regulations: 8 mph limit, no water skiing

Parking: 10 spaces



REDDING

R1- Huntington State Park Ponds Regulations - 20 acres

Use of internal combustion engines prohibited

RIDGEFIELD

R2- Mamanasco Lake - 89.2 acres 48 Mamanasco Road, Ridgefield Regulations: Use of internal combustion engines prohibited. Parking: 10 spaces



R3- Pierrepont Lake- 45 acres (Seth Low Pierrepont State Park Scenic Reserve)

60 Barlow Mountain Road, Ridge-

Launch: Access immediately on the right in State Park.

Regulations: Use of internal combustion engines prohibited. Parking: 3 spaces





R4- Great Pond Regulations

Use of internal combustion engines prohibited

SALEM

S1- Gardner Lake - 529 acres (Gardner Lake State Park) 147 Old Colchester Road, Salem Regulations: 6 mph limit from sunset to 8 am Slow-No-Wake between Minnie Island and the eastern shore. Parking: 54 spaces

S2- Horse Pond - 13.2 acres 295 New London Road, Salem Regulations: Use of internal combustion engines prohibited. Parking: 10 spaces



S3- Mitchell Pond Regulations

Vessels with motors attached prohibited.

SALISBURY

S4- Twin Lakes - 843 acres State Boat Ramp Access Road, Salisbury

Launch is located on East Twin

Regulations: Seaplanes prohibited. 3 water-skiers limit per boat, 35 mph limit except 6 mph limit within 200 feet of vessel or dock except taking off or landing water-skier, also 6 mph limit from ½ hour after sunset to ½ hour after sunrise. Water skiing activity to go counterclockwise on east and west halves of East Twin Lake.

S5- Wononscopomuc Lake

348 acres

Ethan Allen St, Salisbury Launch is owned and operated by the Town of Salisbury.

Open 7 am to 8 pm from third Sat in Apr to Labor Day; from Labor Day to Oct 31, Mon - Fri, 7 am to 8 pm, weekends, 7 am to noon. \$10 fee for nonresidents.

Regulations: Motors are limited to 12 cubic inches (approximately 10 hp). No water skiing. Parking: 20 spaces





SEYMOUR

Lake Housatonic

See # S7- Shelton

SHARON

S6- Mudge Pond (Silver Lake)

207 acres

90 Silver Lake Shore Road, Sharon Launch: Weed-choked in summer. Regulations: 71/2 hp limit, 6 mph limit. Motorboat operation prohibited 1/2 hour after sunset to sunrise and anytime within 200 feet of town beach. Parking: 14 spaces



SHELTON

S7- Lake Housatonic- 328 acres (Indian Well State Park) 400 Indian Well Road, Shelton Launch: Launch is located in Indian Well State Park, open Apr - Sep, call 203-735-4311.

Regulations: Vessels are prohibited from approaching within 300 ft. on upstream side or 1500 ft. on downstream side of Lake Housatonic Dam. Vessels proceeding upstream or downstream bear to their right. Minimum steerage speed within 25 ft. of shore or dock. 45 mph limit daytime, 25 mph from 1/2 hour after sunset to 1/2 hour before sun-rise. No kite skiing or parasailing without permission.









SOMERS

S8- Somersville Mill Pond Regulations-25 acres 6 mph limit, no water skiing.

SOUTHBURY

Lake Lillinonah

See # B20 - Bridgewater

S9- Lake Zoar - 975 acres 210 Scout Road Southbury Regulations: 45 mph limit daytime, 25 mph from ½ hour after sunset to ½ hour before sunrise; vessels are prohibited from approaching within 300 feet on upstream side or 700 feet on downstream side of Stevenson Dam. Parking: 60 spaces.





SOUTHINGTON

\$10- Crescent Lake Regulations

45 acres

Use of internal combustion engines prohibited.

STAFFORD

Crystal Lake

See # E19- Ellington

S11- Staffordville Lake Regula-

tions-125 acres

40 mph limit except 5mph limit after 8 pm during Jul and Aug and after 7:30 pm at other times, also before 10 am on Sats and holidays and before noon on Suns.

STAMFORD

S12- Stamford Regulations

No vessels permitted within 100 feet of Cummings Park fishing pier. Slow-No-Wake (1) in Cove Island Channel, (2) in Westcott Cove west of a line extending from the jetty separating the two beaches at Cummings Park to the easternmost point of Shippan Point Peninsula, and (3) in Stamford Harbor, north of a line beginning at the southern tip of Shippan Point, then along the east breakwall to its western end, then south two hundred (200) feet, then west to a point south of the eastern end of the west breakwall, then north to the southwestern corner of the federal anchorage, then west to Highwater Rock and on to the unnamed charted rocks located approximately eight hundred (800) feet northwest of the end of the west breakwall, then north to the southern end of the stone jetty located southwest of the Dolphin Cove inlet.

S13- Czescik Municipal Marina

(Stamford Harbor) 203-977-5008

Apr - Nov, Daily, 24 hours



S14- Stamford Landing Marina

(Stamford Harbor) VHF 9 or 203-965-0065 Apr - Nov, Daily (except closed Wed), 9 am - 5 pm





S15- SHM Yacht Haven Marina **Pumpout Boat**

(Stamford Harbor) VHF 9 or 203-359-4500 May 1 - Oct 13, Daily, 8 am - 5 pm



S16- SHM Yacht Haven Marina (North Yard)

(Stamford Harbor) 203-359-4500 May - Oct; Mon - Fri, 8 am - 4 pm; Sat - Sun, 8 am - 6 pm



STONINGTON

S17- Barn Island

(Barn Island Wildlife Area) 249 Palmer Neck Road, Stonington Launch: very crowded on weekends.

Parking: 60 spaces



S18- Stonington Regulations

(Stonington Harbor) Slow-No-Wake for mechanically propelled vessels within the area bounded by the railroad causeway to the north, and within the area bounded to the south by the breakwater, and generally within a line from fixed navigation aid #5 (the end of the breakwater) to fixed Red navigation aid #8. No water skiing within Stonington Harbor and within the waters north of a line running from red and green buoy "SP" to buov "2" to the northwest tip of Sandy Point to Edwards Point. Also See # G18- Mystic River Regulations)

S19- Dodson Boatyard

(Stonington Harbor) VHF 78 May 15 - Sep 15, 8 am - 9 pm; Sep 16 - Nov 15, 8 am - 7 pm





S20- Greenhaven Marina, LLC - FTB

(Pawcatuck River) 860-599-1049

Power Avail.: 30 amps Max LOA: 40 ft Hrs: May - Oct, 24/7 Fees: \$1/ft for moorings Fuel Avail.: None



S21- Mystic River Marina

(Mystic River) VHF 9 or 860-536-3123 Apr 1 - Nov 30, Mon - Fri, 8 am - 5 pm; Sat - Sun, 8 am - 7 pm



S22- Mystic Shipyard East

(Mystic River) 860-536-6588

Apr 1 - Dec 1, Daily, 24 hours



S23- Norwest Marine Inc.

(Pawcatuck River) VHF 68 or 860-599-2442 May 1 - Oct 31, Daily, 24 hours



S24- SHM Yacht Yard at Mystic

(Mystic River)

VHF 9 or 860-536-2293 May 1 - Oct 31, Fri - Sat, 8 am - 6 pm, Sun - Thu 8 am - 5 pm



Westerly Pumpout Boat

See # X4 - Rhode Island, Westerly



STRATFORD

S25- Housatonic River and Greater Stratford Harbor Regulations

4 mph limit when passing boats and anchorages.

Also See # M14 -Housatonic River

S26- SHM Stratford Marina

(Housatonic River) VHF 9 or 203-377-4477 Apr 1 to Memorial Day weekend, Mon - Fri, 8 am - 3pm; Memorial Day weekend - Labor Day, Sun - Thur, 8 am - 6 pm; Fri - Sat, 8 am - 8 pm; avail, after Labor Day to first freeze by appointment.



S27- Town of Stratford Pumpout Boat

(Housatonic River - Milford & Stratford) VHF 68; Memorial Day weekend - Labor Dav. Thu - Mon. 10 am - 6 pm; after Labor Day - Oct 31, Fri - Sun, 10 am - 6 pm



SUFFIELD

S28- Suffield Town Park Ponds **Regulations**

Vessels with motors attached prohibited.

THOMPSON

T1- Little Pond - 64.8 acres 23 Lakeview Street, Thompson Launch: Gravel launch, shallow pond.





T2- Quaddick Reservoir - 407.7 acres

(Quaddick State Park) 678 Quaddick Town Farm Road, Thompson

Launch: Open Apr 15 through Nov 27, 8 am to sunset. Parking: 6 spaces





T3- West Thompson Lake -239 acres

Launch: Rte. 193, go straight across Rte. 12 at traffic light. Take first right, then first left after park headquarters to launch. Launch is owned and operated by the US Army Corps of Engineers.

Regulations: 5 mph limit, no swimming or water contact activities. Parking: 15 spaces



TOLLAND

T4- Shenipsit Lake - 532 acres (Tolland, Ellington, Vernon) Note: Use of boats restricted to those stored on site. Contact the Shenipsit Lake Boat Storage Facility (860-875-1850) for additional information concerning boat storage space availability.

TORRINGTON

T5- Burr Pond - 85.1 acres (Burr Pond State Park) 699 Burr Mountain Road, Torrington Launch: Heavily used, good sailing, shallow at ramp.

Regulations: 8 mph limit, no water skiing.

Parking: 25 spaces



T6- Stillwater Pond - 100 acres 985 Norfold Road, Torrington Regulations: The use of internal combustion engines prohibited. Parking: 6 spaces



UNION

U1- Bigelow Pond - 24.5 acres (Bigelow Hollow State Park) South End of Bigelow Brook Road,

Regulations: Use of internal combustion engines prohibited. Parking: 15 spaces









91.7 acres

Use of internal combustion engines prohibited.

U3- Mashapaug Lake- 287 acres (Bigelow Hollow State Park) Bigelow Brook Road, Union Launch: In State Park Regulations: 10 mph limit, no water skiina.

Parking: 15 spaces









U4- Morey Pond - 44.8 acres (Nipmuck State Forest) 731 Buckley Highway, Union Launch: Shallow launch conditions, shallow pond. Regulations: 8 mph limit, no water skiing.

Parking: 10 spaces



VERNON

V1- Bolton Lake, Middle

121 acres 251 Hatch Hill Road, Vernon Regulations: Motors limited to 6 hp. Parking: 5 spaces



V2- Bolton Lake, Upper

50.3 acres 250 Hatch Hill Road, Vernon Regulations: Motors limited to 6 hp. Parking: 2 spaces



<u>Shenipsit Lake</u> - 532 acres See # T4- Tolland

VOLUNTOWN

V3- Beach Pond - 372 acres
205 North Shore Road, Voluntown
Regulations: All motorboats – 6 MPH
limit within 75 feet of shore, dock,
raft, launching area, swimming area,
except while taking off or landing a
water skier, and 6 MPH limit from
Tripps Cove to the dam at the westerly end of the pond. No water-skiing
within 800 ft. of the dam.
Parking: 25 spaces





<u>V4- Beachdale Pond</u> - 45.9 acres 115 Ekonk Hill Road, Voluntown Regulations: 8 mph limit, no water skiing

Parking: 20 spaces



V5- Green Falls Reservoir

48.2 acres

Green Falls Road, Voluntown Launch: Open 24 hours/day during season. Open from the Fri before the third Sat in Apr through Dec 30th.

Regulations: Use of internal combustion engines prohibited. Parking: 6 spaces



WALLINGFORD

W1- North Farms Reservoir

64.4 acres Leigus Rd., Wallingford Launch: Shallow pond, weed problems.

Regulations: 8 mph limit, no water skiing Parking: 20 spaces



W2- Wharton Pond Regulations

3 acres

All vessels prohibited

WARREN

Lake Waramaug

(Washington, Warren, Kent) See # W3- Washington

WASHINGTON

W3- Lake Waramaug- 656 acres (Washington, Warren, Kent) 30 Lake Waramaug Rd, Washington Regulations: From May 15 through Sep 15, inclusive, Slow-No- Wake in the cove adjacent to the State Park in northernmost 1.300 feet of the cove. 12 HP limit. Seaplanes prohibited. Call 860-868-6427 for vessel inspection prior to launching. A total of only 20 non-residents are allowed on the water through the the town and state park launches. Launch: Launch is owned and operated by the Town of Washington. Open 3rd Sat in Apr until last week in Jun on Sat, Sun and Wed 6 to 11 am & 4 pm to Sunset; last week in Jun until Labor Day from Fri thru Mon 6 am to Sunset and Tue thru Thu 10 am to 5 pm; and after Labor Day to last Sun in Oct on Sat, Sun and Wed 6 to 11 am & 4 pm to Sunset. All vessels must be inspected for aquatic vegetation.

Parking: 9 spaces (limited to 7 non-residents).





WATERFORD

W4- Dock Road

(Long Island Sound)
1 Dock Road, Waterford
Launch: Very crowded on weekends.

Parking: 45 spaces



W5- Niantic River

2nd Street, Waterford Launch: Located approximately .25 mile north of Rte.156 Bridge Regulations: See # E14 -Niantic River

Parking: 100 spaces





W6- Waterford Regulations

In Alewife Cove, 6 mph. Water skiing permitted only in certain designated open water areas as delineated on the water use plan.

Niantic River Pumpout Boat

See # E17- East Lyme



WATERTOWN

W7- Black Rock Pond Regula-

tions - 5 acres
All vessels prohibited.

W8- Winnemaug Lake Regula-

tions-155 acres

Effective on all lakes and ponds in Watertown- 7 mph limit. Vessels with internal combustion engines attached prohibited. Vessels prohibited within 50 feet of swimming areas.

WEST HAVEN

W9- City Point Yacht Club Inc.

(West River)

VHF 9 or 203-789-9301, Apr 15 - Oct 30, Mon - Fri, 9 am - 7 pm, Sat - Sun, 8 am - 7 pm





Branford Town Pumpout Boat

See # B12- Branford





WESTBROOK

W10- Messerschmidt Pond

73 acres

390 Stevenstown Road, Westbrook Regulations: Use of electric motors permitted.

Parking: 10 spaces



W11- Westbrook Regulations

Patchogue River, Menunketesuck River and within 500 feet of shoreline - 5 mph limit and no water skiing except in special areas.

W12- SHM Pilots Point Marina

(Westbrook Harbor)

VHF 9 or 860-399-7906 or 860-339-1800; May 1 - Oct 31, Daily, 7:30 am - 5 pm





W13- Harry's Marine Repair

(Patchogue River) 860-399-6165

Apr - Oct, Daily, 9 am - 4 pm



W14- SHM Pilots Point Pumpout Boats

(Westbrook Harbor) VHF 9 or 860-399-7906 May 1-Oct 31: 7 am-5 pm





WESTPORT

W15- Saugatuck River

Elaine Road, Westport Regulations: See # W16 - Westport Launch: Under I-95 on the east side of river. Rte. 136 to Compo Road, take first right to launch. Parking: 25 spaces



W16- Westport Regulations

Saugatuck River, Bermuda Lagoon, Shorehaven Marsh, harbors and congested areas – 5 mph limit. No water skiing or surf-boarding in any channel.

W17- Ned Dimes Marina

(Compo Cove, Saugatuck River) VHF 11 or 203- 341-1063 May - Oct, Daily, 8 am - 8 pm





W18- East Norwalk Blue, Inc. **Pumpout Boat**

(Darien, Norwalk, Westport and Fairfield)

See # N34 - Norwalk



WETHERSFIELD

W19-Wethersfield Cove Regulations 6 mph limit.

W20- Wethersfield Cove

(Wethersfield Cove)

Pumpout information

May - Oct, Fri - Sun, 10 am - 6 pm **FTB** Information

860-883-9424 Power Avail.: None MAX LOA: 35ft

Hrs: May 1 - Oct 31, daily 8 am-

7pm

Fees: Mooring:\$25 per day/night;

Slip: \$40 per day/night Fuel Avail.: None



WINCHESTER

W21- Highland Lake - 445 acres 297 West Lake Street, Winchester Regulations: 6 mph limit from 1/2 hour after sunset to 1/2 hour before sunrise, and 6 mph limit from 5 pm Sun to 1/2 hour before sunrise on Mon (Sun before Memorial Day to Sun preceding Labor Day). 45 mph limit on Sats, Suns, and holidays. Boats greater than 22 feet in length and pontoon boats greater than 30 feet in length are prohibited. No staging of personal watercraft, motorboat or water-skiing activities from town-owned beaches or park. Overnight mooring prohibited.

Parking: 28 spaces





W22- Park Pond - 82 acres 29 Blue Street, Winchester Regulations: 8 mph, no water skiing Parking: 12 spaces



W23- Winchester Lake - 246 acres West Road, Winchester Regulations: 8 mph limit, no water skiing.

Parking: 25 spaces



W24- Mad River Impoundment Regulations - 3 acres

All vessels prohibited.

WINDHAM

W25- Beaver Brook Pond (Bib-

bins Pond) - 8.5 acres 483 Back Road, Windham Regulations: Manually propelled vessels permitted, May 16 to Oct 31. Use of all motors prohibited. Parking: 15 spaces



WINDSOR

W26- Bissell Bridge

(Windsor Meadows State Park-Connecticut River)

265 East Barber Street, Windsor Regulations: See # O7 -Connecticut

River Parking: 18 spaces



W27- Rainbow Reservoir (Farm-

ington River) - 240 acres 118 Merriman Road, Windsor Regulations: 35 mph limit Parking: 15 spaces



WOLCOTT

W28- Scoville Reservoir

121 acres

Launch: Rte. 69, east on Nichols Road. Bear left onto Woodtick Rd.. then turn left onto Scoville Road. Launch is at the end. Launch is owned and operated by the Town of Wolcott.

Regulations: Vessel operation prohibited between sunset and sunrise. No water skiing, windsurfing or parasailing. Use or possession of internal combustion engines prohibited. Sailboats prohibited. No launching from a roadway. Parking: 10 spaces



WOODBURY

Lake Quassapaug See # M7- Middlebury

WOODSTOCK

W29- Black Pond - 73.4 acres 100 Camp Road, Woodstock Regulations: 5 hp limit. Parking: 10 spaces



W30- Roseland Lake - 96.1 acres Launch: Courtesy of Roseland Park on west side of lake. Rte. 171, north on Roseland Park Rd. Park is on the right. Launch is privately owned and Operated for the Town of Woodstock. Open sunrise - sunset.

W31- Griggs Pond Regulations Use of internal combustion engines prohibited.

W32- Muddy Pond (Pond Factory) Regulations - 130 acres

5 hp limit.

NEW YORK -FISHERS ISLAND

X1- Shrink the Boat, L.L.C. Pumpout Boat

(Fishers Island, NY) See # G25 - Groton



RHODE ISLAND -WESTERLY

X2- Avondale Boat Yard Inc.

(Pawcatuck River) VHF CH 9 or 401-348-8187 Apr- Oct, 8 am-5 pm; \$9.00



X3- Westerly Yacht Club

(Pawcatuck River) VHF CH 10, 401-596-7556, or 401-596-5792 check for hours of operation



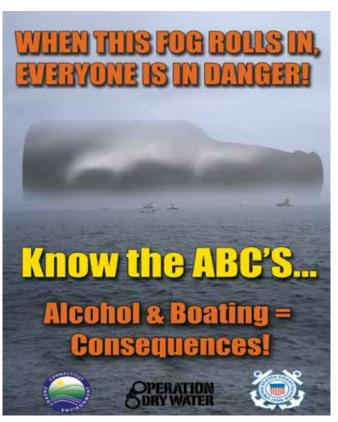
X4- Westerly Pumpout Boat

(Stonington Harbor, Little Narragansett Bay, Pawcatuck River, Watch Hill Harbor) VHF 8 or 401-348-2572

May 25 - Oct 14, Mon - Thu, 9 am - 3 pm; Fri - Sun & holidays 9

am - 6 pm







What can I do to prevent the spread of non-native species?

nnecticut offers a wide variety of boating opportunities. Whether your boating preference is fresh water lakes and ponds or the salty water of Long Island Sound, you should be aware that aquatic invasive species have entered CT waters and may be here to stay. Aquatic Invasive Species (AIS) are non-native plants or animals that tend to grow at a rate such that they can displace beneficial native species, disrupt the ecosystem and drastically reduce recreational activities, including swimming. Freshwater aquatic invasive plants can form a dense mat just below the water's surface, which interferes with boating, swimming and other recreational activities.

These species may have been introduced when large cargo ships took on ballast water in foreign waters and discharged in US waters. Steps are being taken nationally to minimize these introductions. If a vessel sits at a dock for too long, growth can occur on the hull, as well as bilge areas, live wells, or other places that may collect water are good hiding places for AIS to hitchhike between ports or waterbodies. Local boaters can help by removing the species on their boats and trailers and properly preparing and maintaining their boat's bottom. You can help prevent new introductions of invasive plants and animals: Clean, Drain, Dry your boat and gear.

Clean, Drain, Dry Method

BEFORE LEAVING THE LAUNCH:

√ Clean: remove any visible mud, plants, fish or animals before transporting equipment.

√ **Drain:** eliminates water from equipment, such as a live well, before transporting.

AT HOME PRIOR TO YOUR NEXT LAUNCH:

√ Dry: anything that comes into contact with water (boats, trailers, anchors, propellers, fishing equipment, clothing, etc.) for a minimum of one week.

√ If drying isn't possible, wash your vessel with the options below.

√ Never release plants, fish or animals into a body of water unless they came out of that body of water.

√ Dispose any unused bait in an upland trash.

How Can I Clean My Boat to Prevent the Spread?

√ Dry equipment for a minimum of one week (hot/dry weather) and a minimum of four weeks (cool/wet weather) before entering new waters.

OR.....

√ Wash with hot water, preferable high pressure.

√ Dip equipment into 100% vinegar for 20 minutes prior to rinsing.

√ Use a 1% salt solution and leave on for 24 hours prior to rinsing (2/3 cups of salt to 5 gallons of water).

√ Wet with bleach solution (1 oz. per gallon) or soap and hot water (Lysol, boat soap, etc.) for 10 minutes prior to rinsing.

Invasive plants and animals in Connecticut Waters

1. Eurasian milfoil:

Submerged, perennial aquatic plant with green feathered type leaves. The stems are brownish-red to light green. Milfoil produces pink flowers between July and August.



2. Fanwort:

Submerged plant that ranges in color from grass green to olive and to reddish brown. The leaves are finely divided and strictly opposite arranged. Small white flowers with six petals emerge among the floating leaves.





3. Hydrilla:

Submersed, rooted plant with long stems that branch at the surface where growth becomes horizontal and dense mats form under the water surface. Leaves are small and pointed and the plant will produce tiny white flowers.



StopAquaticHitchhikers.org

4. Zebra mussel:

Zebra mussels are small, striped rigid mussel that grows to a maximum length of 2.5 cm (approximately one inch) in length. The shell color is black or brown with variable white to yellow striped or zig zag patterns and they can live up to five years. Zebra mussels are established in Lakes Lillinonah, Zoar and Housatonic in the Housatonic River, and the Twin Lakes in Salisbury. These mussels can impact the ecosystem, foul boat hulls and engine cooling systems, are sharp to step on and can clog power plant, industrial and drinking water intakes.

5. Quagga mussel:

The quagga is slightly larger than the zebra mussel. The shell is striped but is more pale toward the end of the hinge. Color patterns vary widely with black, cream, or white bands. The quagga has a rounded angle and a convex ventral side. Quagga mussels have not been found in Connecticut waters.



ENVIRONMENTAL AWARENESS



6. Chinese mitten crab:

The claws are of equal size and appear "furry" with whitish tips. The smooth shell is brown to green with four spines (the fourth can be small) on each side. There is a notch between the eyes. In June, 2012, a juvenile Chinese mitten crab was collected from the Mianus River in Greenwich. This is the first confirmed report of this invasive in CT. This crab reproduces in saltwater but spends most of its life in freshwater.

7. New Zealand mud snails:

Relatively small snail that has brown or black cone shaped shell with seven to eight whorls. Between the whorls are deep grooves. This snail has the ability to reproduce quickly and populations can rapidly reach high densities under suitable conditions. New Zealand mud snails have not been found in Connecticut waters.





8. Rusty crayfish:

A large crayfish with reddish spots on each side of the body just in front of the tail, grayish green color, smooth mandibles (mouth parts without serrated edge) and black bands on tips of claws. Rusty crayfish are aggressive and can displace native crayfish. They feed heavily on invertebrates that are important food sources for fishes and can destroy aquatic vegetation beds, impacting habitat used by other invertebrates and game fish. Rusty crayfish are often spread via bait buckets. Rusty crayfish can be found in a number of freshwater systems throughout Connecticut.

9. Asian clam:

A bivalve that can grow as large as 5 cm (2 inches) wide and live up to seven years. Asian clams can be identified by the presence of yellow and brown color concentric rings on their shell. The outer side of the shell can flake, revealing white spots. Asian clam excretions encourage algal growth which reduces water quality for native flora and fauna. Asian clams can aggressively colonize the bottom of waterways and can outcompete native species for space. Asian clams can be found in a number of freshwater systems throughout Connecticut.



HELP KEEP Aquatic Invasive Species (AIS) OUT OF CONNECTICUT'S WATERS!

It is critical that boaters take responsibility for stopping the spread of these plants and animals.

Failure to remove all vegetation and the listed aquatic invasive species, that are visible and identifiable without optical magnification, is subject to a fine of \$95 for each such violation.



Be A Good Steward.

Clean. Drain. Dry. Stop Aquatic Hitchhikers, org

IT IS ILLEGAL TO TRANSPORT on a boat or trailer any vegetation and the following aquatic invasive species (as determined by the Commissioner pursuant to CGS Section 15-180; see www.ct.gov/deep/boating):

- Asian clam (Corbicula fluminea)
- Chinese mitten crab (Eriocheir sinensis)
- New Zealand mudsnail (Potamopyrgus antipodarum)
- Quagga mussel (Dreissena bugensis)
- Rusty crayfish (Orconectes rusticus)
- Zebra mussel (Dreissena polymorpha)



Connecticut's Clean Boater Program

Using sound environmental boating practices protects our resources and ensures the future health of Connecticut's waters.

The Clean Boater Program encourages the state's boaters to use clean boating techniques. Support marinas that are environmentally responsible. For information about the Clean Boater Program or Clean Marina Program, contact the Boating Division at 860-434-8638 or visit: www.ct.gov/deep/boating.

Boat Hull Maintenance

If your marina allows underwater hull cleaning, please proceed with caution:

- DO NOT clean boat bottoms painted with ablative paints.
- Use hard bottom paint if you need to clean your boat bottom throughout the season (sailboats).
- · Ask your marina operator if there are any specific guidelines you need to follow while cleaning your boat bottom.
- Use only soft material (sponges, not brushes!) to clean growth off the hull.
- Use stainless steel pads and/or brushes only on UNPAINT-
- Stop cleaning in the water if colored plumes of paint appear in the water.
- Do not paint zincs. When replacing zinc anodes, bring them ashore for recycling.
- Hire a professional diver and tell them you expect them to minimize pollution.

MARPOL Regulations

All vessels must obey MARPOL regulations developed in the 1970s, revised in 2006 and guidelines accepted in 2012 to protect the marine environment from operational pollution. The U.S. legislation that implements MARPOL Annex V, bans the dumping of specified garbage and all plastics in all navigable waters of the United States. (It is illegal to discard fishing line on land or in state waters.) It also places restrictions on the disposal of other types of shipboard solid wastes. Vessels over 26 feet must display a durable placard explaining MARPOL Annex V disposal regulations.

Marine Sanitation Devices (MSDs)

All vessels with an installed toilet are required to have a Coast Guard certified Marine Sanitation Device (MSD) attached to the toilet. Visit www.ct.gov/deep/cva for more information. A macerator alone is not a certified MSD. A macerator only grinds the sewage. It does not treat it to kill bacteria and

viruses. All Coast Guard certified Type I and Type II MSDs have a certification label affixed by the manufacturer. Holding tanks are not required to have a certification label. Visit the Environmental Protection Agency website at https://www.epa.gov/ vessels-marinas-and-ports/vessel-sewage-discharges

The U.S. Coast Guard can issue fines of up to \$2,000 for the illegal discharge of untreated sewage. Section 15-175(a) of the Connecticut General Statutes provides that any person owning or operating a vessel from which untreated sewage is discharged from a MSD or bypass into the waters of this state has committed a class A misdemeanor. A class A misdemeanor is a criminal offense for which a person, if convicted, may be sentenced to a term of imprisonment of not more than one year and be fined an amount not more than two thousand dollars. State conservation officers and municipal marine police may enforce this law.

No Discharge Areas

It is illegal to discharge untreated sewage from your boat into any of Connecticut's waters.

Connecticut: All waters.

New York: Long Island Sound, including the open waters, harbors, bays and navigable tributaries of the Sound and a portion of the East River, from the Hell Gate Bridge in the west to the northern bounds of Block Island Sound in the east. Included in the NDA are: Peconic Estuary and East Hampton, Mamaroneck Harbor, Greater Huntington-Northport Bay Complex, Port Jefferson Harbor Complex, Hempstead Harbor, Oyster Bay/Cold Spring Harbor Complex, and Hudson River.

Rhode Island: All waters.

See the EPA website at www.epa.gov/vessels-marinasand-ports/no-discharge-zones-ndzs-state for a list of NDAs by state.



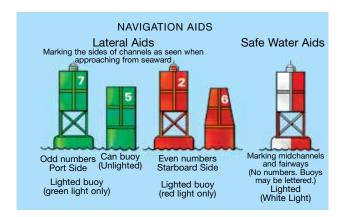
Pumpout Facilities

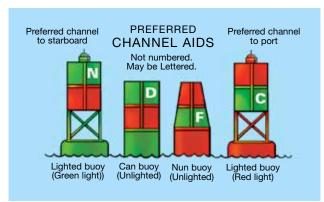
The Federal Clean Vessel Act directs excise tax dollars, collected on fishing tackle and motorboat fuel, to construct, operate and maintain pumpout stations. All CT CVA funded

pumpouts and dump stations available to recreational boating public are FREE.

To find a land based pumpout facility or pumpout boat near you, see the map on page 34-35 or visit www. ct.gov/deep/pumpoutdirectory.

U.S. Aids to Navigation



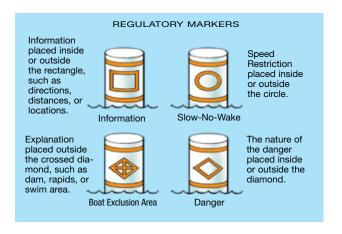


Marker (Buoy or Beacon) Permits

The placement of regulatory, navigational markers, slalom course buoys or jumps requires a permit from the DEEP. Regulatory markers denote swim areas, speed zones, danger areas or information. Navigational markers designate channels. Markers must meet DEEP specifications regarding size, color, banding, symbols and wording. On tidal waters, a permit is required from both the DEEP and USCG. Visit the DEEP website at **www.ct.gov/deep/boating** for more information about marker permits.

NOTE: Permits for mooring buoys on tidal waters are issued by the Town, local Harbor Master, or the DEEP's Land and Water Resources Division and on inland waters by the Town or an applicable power generating company.





The Sound Signals

All vessels are required to exchange sound signals when their paths will lead them into close quarters. Depending upon the size of your vessel, a mouth, hand or power operated whistle or horn is required. The following four signals are the only signals that may be used by vessels, when within sight of each other, to signal their intentions.

- One short blast I intend to leave you on my port side.
- Two short blasts I intend to leave you on my starboard side.
- Three short blasts Indicates the operation of astern propulsion.
- Five or more blasts Indicates danger.

Anchor Lights

All vessels, when at anchor outside an officially marked anchorage, must exhibit, an all-around white light.

High Speed Ferries

High Speed Ferries (HSF) are capable of speeds of 60 knots (70 miles per hour) and above. When a HSF is approaching:

- Know and obey the USCG rules of the road.
- Make any changes in course or speed early and obvious to the HSF operator, and while still at least one mile from the ferry.

At night and in times of restricted visibility, display correct running lights and show a radar reflector. Monitor VHF Channel 13 for announcements from the ferry.

RULES & REGULATIONS

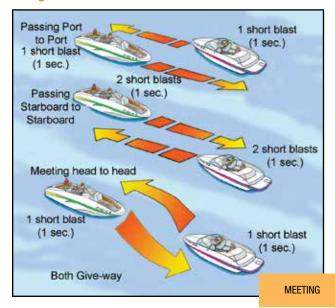
Navigation Lights (Underway)

Recreational boats must display their required navigation lights at all times between sunset and sunrise, and during daylight periods of reduced visibility. Shown below are the lights required.

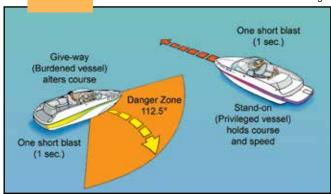
POWER-DRIVEN VESSELS



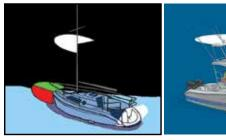
Navigation Rules



CROSSING



POWER-DRIVEN VESSELS





NON-POWERED VESSELS







Sailing vessel

Rowboat or canoe

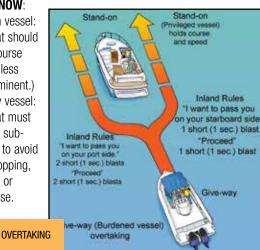
Sailboat under sail alone less than 23' Minimum requirement

The lighting arrangements shown in the figures here have been taken from the U.S. Coast Guard Navigation Rules, International-Inland.

TERMS TO KNOW:

•Stand-on vessel: The vessel that should maintain its course and speed (unless collision is imminent.)

•Give-way vessel: The vessel that must take early and substantial action to avoid collision by stopping, slowing down, or changing course.





RULES & REGULATIONS

Movable Bridges

The raising and lowering of train and traffic bridges are regulated by the US Coast Guard. You need to understand some critical information to safely pass under these bridges:

Bridge clearance - is the distance between the water surface and the lowest portion of the bridge over the channel. This distance is measured in feet and can be found on the chart that the bridge is shown. Bridge clearances are referenced at mean high tide, with clearances changing throughout the tidal cycle. At low tide there will be more clearance than at an above average high tide.

Many fixed and all moveable bridges will have a clearance gauge on each side of the bridge. This gauge will indicate the bridge clearance at the specific time you are passing under the bridge. Each gauge is installed on the end of the right channel pier or pier protection structure facing approaching vessels and extends to a reasonable height above high water so as to be meaningful to the viewer. Other or additional locations may be used under particular conditions or circumstances.

Air draft of a vessel - or vertical clearance is amount of vertical space that the boat needs to pass safely under an object. This distance is measured from the boat's waterline to the top of the highest structural object on the boat. By federal regulation, movable antennas that are not essential to navigation and fishing poles cannot count in the measurement. They must be lowered. If after lowering all of the non-structural and nonessential navigation components of your vessel, you still cannot pass under the bridge, you will need to contact the bridge tender.

Signaling the Bridge:

Moveable bridges must open promptly and fully for the passage of vessels when a request or signal to open is given. However, there are bridges that have set opening and closing schedules to facilitate the smooth flow of traffic so you may have to wait.

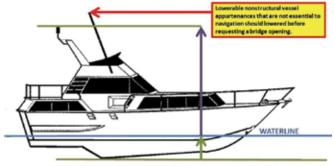
There are several acceptable methods to contact the bridge tender to discuss scheduled openings and to request an opening. The best method is by VHF marine radio via channel 13 using low power (one watt).

The vessel and the bridge tender shall monitor the frequency used until the vessel has cleared the draw.


Using the radio, identify the name of the bridge (repeated three times) you need opened and the name and description of your vessel (eg. sailboat, 30 foot powerboat). Let the bridge tender know the direction you are headed and when you request the opening. When radiotelephone contact cannot be initiated or maintained, sound or visual signals shall be used.

Sound signals shall be made by whistle, horn, mega-





DRAFT = DISTANCE FROM WATERLINE TO LOWEST POINT ON VESSEL



phone, hailer, or other device capable of producing the described signals loud enough to be heard by the drawtender. The sound signal to request the opening of a draw is one prolonged blast followed by one short blast sounded not more than three seconds after the prolonged blast.

If the tender can open the bridge immediately, the reply sound signal is one prolonged blast followed by one short blast sounded within 30 seconds of the requesting signal. When the draw cannot be opened immediately, the tender shall reply with five short blasts sounded in rapid succession within 30 seconds of the vessel's opening signal. The signal shall be repeated until acknowledged in some manner by the requesting vessel.

The visual signal to request the opening of a draw is a white flag raised and lowered vertically or a white, amber, or green light raised and lowered vertically. The tender shall reply in kind if the bridge can be opened or raise a red flag or swing a red light back and forth horizontally in full sight of the vessel within 30 seconds of the vessel's opening signal or show a fixed or flashing red light(s) within 30 seconds of the vessel's opening signal and repeat until acknowledged in some manner by the requesting vessel.

Five Short Blasts: If you hear this sound from the bridge and the bridge is open, it means the bridge is being closed. DO NOT TRY TO PASS through if you require an opening. The bridges are extremely heavy and are not easily stopped once the process has begun. The bridge tender may not be able to see you; WAIT for the next opening!

In areas where there is more than one moveable bridge, like New Haven Harbor, to eliminate confusion signals can vary. Checking the federal regulation cited above will provide those signals.

It is important to note that, the bridge tender shall take all reasonable measures to have the draw opened, regardless of the operating schedule of the bridge, for passage of emergency vehicles, vessels or other emergency situations, provided this opening does not conflict with local emergency management procedures which have been approved by the cognizant Coast Guard Captain of the Port.

Schedules for Bridges - Each movable bridge has its own opening schedule that is determined by federal regulation. Between May 15 and October 15, the five Amtrak movable bridges will reopen immediately after trains pass and will close in sufficient time for approaching trains to pass safely. Knowing the

schedule will help you to plan your trip, but you will still need to make your intentions known to the bridge tender.

You should be familiar with the schedule for the bridges that you will use. Their schedules are published in the USCG Local Notice to Mariners (http://www.navcen.uscg.gov), cruising guides and other boating related publications.

OUICK GUIDE TO TRANSITING MOVABLE BRIDGES

- Know the vertical clearance of your vessel (air draft).
- Check the vertical clearance of the bridge.
- Lower any moveable nonstructural objects or gear (radio antennas, outriggers etc...) if necessary to pass without forcing a bridge opening. IT IS ILLEGAL TO REQUEST AN OPENING without first lowering non-structural gear.
 - If an opening is required check for scheduled openings
 - Signal or contact the drawtender to request an opening
- When the bridge opens, pass through the draw as soon as possible in order to prevent unnecessary delays in the closure of the draw.

Do your part . . . know your vertical clearance. Don't request unneeded openings.

Violation of other statutes not listed here may require a court appearance. Consult the statutes or applicable penalties.

STATUTE NO.	INFRACTION	OTAL AMOUNT DUE	15-140b	Illegal marine parade, regattas, races	80.00
15-9(a)	Failure to obey order of harbor master	174.00	15-140d	Illegal obstruction to navigation or public use of waters	80.00
15-129(a)(1)	Failure to comply with federal requirements regarding	75.00	15-140e	Illegal operation of boat without a certificate or operators license	120.00
	personal flotation devices	:	15-140e(f)	Unauthorized operation of a vessel engaged in water skiing	140.00
15-129(a)(1)	Failure to comply with federal requirements for personal	75.00	15-140g	Failure to carry boating operation certificate	120.00
	flotation devices and children		15-140h	Illegal operation of a boat by a person less than 12 years old	80.00
15-129(a)(3)	Failure to comply with federal requirements regarding	75.00	15-140j	Permitting person less than 16 years old to operate a	120.00
	backfire flame controls	:		personal watercraft without a certificate	
15-129(a)(4)	Defective muffling device	75.00	15-140j(g)	Failure to have certificate of personal watercraft operation on	80.00
15-129(a)(5)	Failure to comply with federal requirements regarding	75.00		board while operating such watercraft	
	fire extinguishers	:	15-140j(h)	Permitting passenger to ride in front of operator of personal watercraft	80.00
15-129(a)(6)	Failure to comply with federal requirements regarding	75.00	15-140m	Reckless boating, second degree	120.00
	sound signals devices	:	15-144(a)	Failure to display registration decals	75.00
15-129(a)(7)	Failure to comply with federal requirements regarding	75.00	15-144(a)	Failure to carry vessel registration	75.00
	visual distress signals		15-144(c)	Failure to display vessel registration	75.00
15-129(c)	Exceeding permitted noise level	220.00	15-144(h)	Illegal operation of vessel without number/registration (1st offense) 120.00
15-129(e)	Failure to comply with order re noise test (1st offense)	435.00	15-146	Failure to report change of address	75.00
15-129(e)	Failure to comply with order re noise test (subsequent offense)	535.00	15-147	Failure to report transfer, loss or theft of vessel	75.00
15-129(h)	Altered or removed muffler	120.00	15-149a(a)	Failure to make written report to DEEP of boating accident involving	g 136.00
15-129a(a)	Failure to comply with federal requirements regarding	75.00		death, serious injury or disappearance	
	the use of navigation lights	:	15-149a(a)	Failure to make written report to DEEP of boating accident involving	g 75.00
15-129a(d)	Failure to compy with federal requirements regarding anchor lig	ghts 75.00		property damage in excess of \$500	
15-131	Violation of rules from preventing collisions	75.00	15-153	Altering or defacing registration or certificate of number	75.00
15-132	Failure to help collision victim	120.00	15-154(b)	Failure to stop vessel or take to designated area upon command	75.00
15-133(b)	Interference with navigation	120.00	15-154(e)	Failure to reduce speed when passing stationary law enforcement	70.00
15-133(c)	Alteration of boat capacity label	220.00		or fire rescue vessel	
15-133(f)	Violation of boating regulations	75.00	15-171	Discharging sewage in No Discharge Zone	ıp to 25,000.00
15-133(g)	Improper mooring to navigational aid	220.00	15-175(a)	Discharge of untreated sewage	up to 2,000.00
15-134(a)	Failure to have an observer while towing skier	80.00	15-175(b)	Owning/Operating vessel without marine sanitation	75.00
15-134(b)	Skiing in prohibited area	80.00		device or with device in nonoperable condition	
15-134(c)	Illegal skiing in darkness	80.00	15-180	Transporting vessel or trailer without inspecting for and properly	
15-134(d)	Reckless skiing	80.00		removing and disposing of vegetation	95.00
15-135(a)	Failure to use SCUBA flag, buoy or other device	75.00	26-16-1	Prohibited acts at boat launches	75.00
15-135(c)	Operating a vessel within one hundred feet of SCUBA flag	75.00	26-19	Operation of motorboat in Bantam River	50.00
15-139(b)	Violation of boating safety regulations	80.00	26-21	Defacing, obliterating or destroying posted notice	87.00

Homeland Security

Boaters must be cautious and constantly aware of surroundings. It is now illegal to stop or anchor beneath bridges. Secure and lock your boat when not on-board and, when stored, disable the engine. Avoid restricted areas such as dams, power plants, etc. and observe all security zones, especially around military installations.

Naval Vessel Protection Zone – You must stay at least 100 yards away from any military vessel and maintain minimum steerage speed within 500 yards. Violators face quick and severe response, not more than six years in prison and not more than a \$250,000 fine. You should report the following to the U.S. Coast Guard (see page 4 for telephone numbers):

- Suspicious persons conducting unusual activities near security areas, bridges, on or near the water.
- People establishing roadside stands near marinas and waterfront facilities.
- Unknown persons photographing or creating diagrams around power plants, under bridges, waterfront facilities or any other high risk areas.
- Unknown or suspicious persons loitering around waterfront areas.
 - Suspicious persons attempting to borrow or rent watercraft
- Suspicious vendors attempting to sell or deliver merchandise or drop off packages in waterfront areas.

Safety and Security Zones - Boaters should not:

- Enter buoyed areas off the Niantic Bay or Jordan Cove side of Dominion/Millstone Power Plant, Waterford, CT.
- Enter waters within 100 yards of any anchored U.S. Coast Guard vessel.
- Stop, moor, anchor or loiter beneath a bridge or approach within a 25-yard radius of any bridge foundation, support, stanchion, pier or abutment except as required for the direct, expeditious transit beneath a bridge.

In addition to the areas listed above, all boaters should be aware of multiple Security Zones on the Thames River. These Security Zones are located at Electric Boat Shipyard - Groton, U.S. Coast Guard Academy - New London and Naval Submarine Base — Groton. Travel through these zones may be subject to periodic speed and entry restrictions. All vessels transiting these areas should listen for specific instructions via VHF marine radio, a loud-hailer from official patrol vessels or personnel on shore. Boaters should comply with any instructions as quickly and as safely as possible.



Helpful Internet Addresses

National Oceanic and Atmospheric Administration

(NOAA): www.noaa.gov

Print-on-Demand Charts and Historical Map and Chart Collections:

https://www.nauticalcharts.noaa.gov/

National Ocean Service Data Discovery Portal:

https://data.noaa.gov/datasetsearch/

Chart No.1: Nautical Chart Symbols, Abbreviations and Terms: https://nauticalcharts.noaa.gov/publications/us-chart-1.html

National Weather Service: https://www.weather.gov

Search and Rescue Satellite-Aided Tracking:

http://www.sarsat.noaa.gov/index.html

Sunrise/Sunset Calculator:

www.esrl.noaa.gov/gmd/grad/solcalc/sunrise.html

National Ocean Service (NOS)

For a complete list of all NOS websites, go to:

https://oceanservice.noaa.gov

Real time tide information: www.co-ops.nos.noaa.gov/ports.html

U.S. Coast Guard websites

U.S. Coast Guard Local Notice to Mariners (by district): www.navcen.uscg.gov/

U.S. Coast Guard Auxiliary: www.cgaux.org

Other websites

U.S. Power Squadrons: www.usps.org

provides cooperative charting information & training

Maptech (for raster nautical charts): www.maptech.com

Print on Demand Charts: www.oceangrafix.com

U.S. Army Corps of Engineers (provide information for navigable rivers, ports & channels: www.usace.army.mil

Connecticut Department of Motor Vehicles:

https://portal.ct.gov/DMV

Connecticut Harbormasters: www.ct.gov/deep/harbormasters

Tides and Currents

Boaters should be familiar with the effects of the tides and currents in Long Island Sound and lower river reaches. This body of water, rises and falls every 12 hours, and vast amounts of water move through places like Race Point on the western tip of Fishers Island, Plum Gut on Long Island and Hells Gate in New York on the western end of the Sound.

Strong winds accompanying a tide in the same general direction would tend to increase the tidal effect. Conversely, a tide flowing against a strong wind would be diminished in effect. It should be noted, though, that a wind contrary to a tide could create a hazardous condition with steep and confused waves.

APPROXIMATE TIDAL DIFFERENCES (BASED ON OLD SAYBROOK)

at Stonington at Noank at Norwich at New London at Millstone Pt. less 1 hour, 43 minutes less 1 hour, 33 minutes less 1 hour, 25 minutes less 1 hour, 21 minutes

at Old Saybrook Jetty see tide table at Duck Island plus 7 minutes at Madison plus 12 minutes at Falkner Island plus 19 minutes at Branford Harbor plus 24 minutes at New Haven Harbor plus 25 minutes at Milford Harbor plus 26 minutes at Bridgeport plus 33 minutes at Cos Cob Harbor plus 38 minutes

CONNECTICUT RIVER

at Essex plus 28 minutes
at East Haddam at Portland at Hartford plus 1 hour, 31 minutes
plus 2 hours, 40 minutes
plus 4 hours, 19 minutes

Remember, New London and Fishers Island Sound tides occur before Old Saybrook. Bridgeport and Greenwich tides occur after Old Saybrook.

2020

	2020											
	JAN	FEB	MAR	APR	MAY	JUNE	JULY	AUG	SEPT	ОСТ	NOV	DEC
1	2:59 p	4:04 p	3:20 p	5:47 p	6:19 p	7:13 a	7:49 a	9:23 a	10:36 a	10:51a	10:40 a	10:53 a
2	3:55 p	5:04 p	4:19 p	6:48 p	6:40 a	8:08 a	8:44 a	10:10 a	11:18a	11:31 a	11:19 a	11:32 a
3	4:53 p	6:03 p	5:23 p	7:12 a	7:39 a	9:00 a	9:35 a	10:57a	12:00 p	12:10 p	11:58 a	12:12 p
4	5:50 p	6:29 a	6:21 p	8:07 a	8:32 a	9:51 a	10:25 a	11:43 a	12:43 p	12:51 p	12:38 p	12:55 p
5	6:23 a	7:17 a	6:44 a	8:57 a	9:22 a	10:42a	11:15a	12:29 p	1:26 p	1:32 p	1:21 p	1:42 p
6	7:08 a	8:02 a	7:35 a	9:46 a	10:11 a	11:34 a	12:06 p	1:15 p	2:09 p	2:13 p	2:09 p	2:35 p
7	7:49 a	8:46 a	8:22 a	10:34 a	11:01 a	12:26 p	12:56 p	2:01 p	2:54 p	2:57 p	3:07 p	3:36 p
8	8:29 a	9:31 a	10:09 a	11:23 a	11:53 a	1:19 p	1:46 p	2:48 p	3:41 p	3:48 p	4:12 p	4:41 p
9	9:10 a	10:18a	10:56a	12:14 p	12:46 p	2:12 p	2:35 p	3:36 p	4:34 p	4:48 p	5:16 p	5:43 p
10	9:51 a	11:06 a	11:45 a	1:06 p	1:40 p	3:06 p	3:26 p	4:27 p	5:34 p	5:53 p	6:13 p	6:18 a
11	10:36 a	11:56 a	12:35 p	1:59 p	2:35 p	4:01 p	4:18 p	5:22 p	6:34 p	6:34 a	6:44 a	7:09 a
12	11:24 a	12:46 p	1:26 p	2:55 p	3:33 p	4:58 p	5:12 p	6:18 p	7:07 a	7:26 a	7:31 a	7:58 a
13	12:14 p	1:39 p	2:19 p	3:55 p	4:34 p	5:56 p	6:07 p	6:45 a	7:56 a	8:12 a	8:17 a	8:47 a
14	1:05 p	2:35 p	3:15 p	5:02 p	5:37 p	6:50 p	6:26 a	7:39 a	8:41 a	8:56 a	9:04 a	9:37 a•
15	1:59 p	3:37 p	4:16 p	6:11 p	6:38 p	7:09 a	7:21 a	8:27 a	9:24 a	9:40 a	9:53 a•	10:27 a
16	2:57 p	4:46 p	5:25 p	6:39 a	6:59 a	7:59 a	8:11 a	9:11 a	10:07 a	10:26 a●	10:44 a	11:20 a
17	4:00 p	5:57 p	6:37 p	7:39 a	7:51 a	8:45 a	8:58 a	9:53 a	10:52a●	11:14 a	11:37 a	12:13 p
18	5:08 p	6:28 a	7:08 a	8:28 a	8:36 a	9:29 a	9:41 a	10:36 a●	11:40 a	12:05 p	12:33 p	1:06 p
19	6:13 p	7:24 a	8:07 a	9:11 a	9:19 a	10:11 a	10:23 a	11:21 a	12:30 p	12:58 p	1:30 p	2:00 p
20	6:44 a	8:14 a	8:56 a	9:50 a	10:00 a	10:53 a	11:07 a●	12:08 p	1:23 p	1:54 p	2:30 p	2:55 p
21	7:37 a	8:58 a	9:39 a	10:29 a	10:40 a	11:36a•	11:51 a	12:58 p	2:18 p	2:53 p	3:33 p	3:53 p
22	8:25 a	9:39 a	10:18 a	11:08 a•	11:21 a•	12:21 p	12:38 p	1:50 p	3:16 p	3:57 p	4:37 p	4:54 p
23	9:11 a	10:20a•	10:57 a	11:48 a	12:04 p	1:06 p	1:26 p	2:43 p	4:20 p	5:05 p	5:39 p	5:51 p
24	9:55 a•	11:00 a	11:35a•	12:29 p	12:47 p	1:52 p	2:16 p	3:40 p	5:30 p	6:14 p	6:14 a	6:24 a
25	10:39 a	11:40 a	12:14 p	1:10 p	1:30 p	2:41 p	3:09 p	4:43 p	6:39 p	6:53 a	7:00a	7:10 a
26	11:22 a	12:21 p	12:54 p	1:52 p	2:15 p	3:33 p	4:05 p	5:49 p	7:15 a	7:47 a	7:42 a	7:53 a
27	12:06 p	1:02 p	1:35 p	2:36 p	3:03 p	4:29 p	5:05 p	6:55 p	8:10 a	8:31 a	8:21 a	8:33 a
28	12:49 p	1:44 p	2:16 p	3:23 p	3:56 p	5:29 p	6:08 p	7:26 a	8:55 a	9:10 a	8:59 a	9:13 a
29	1:33 p	2:29 p	2:58 p	4:17 p	4:53 p	6:28 p	6:34 a	8:22 a	9:35 a	9:48 a	9:37 a	9:52 a
30	2:19 p		3:46 p	5:18 p	5:53 p	6:50 a	7:36 a	9:11 a	10:13 a	10:25 a	10:14a	10:31 a
31	3:08 p		4:43 p		6:51 p		8:32 a	9:55 a		11:02 a		11:10 a

2020 Tide Table – Saybrook Point HIGH TIDE PREDICTIONS BETWEEN 6:00 a.m. AND 7:00 p.m. (Adjusted for daylight savings time) — 41.2833 N, 72.3500 W • Full Moon = 0 I New Moon = •

2020 SUN OR MOON RISE/SET TABLE

	1		/	1									6				д					☆	Δ.	
	_ `							Bu		18	se		- 5	JU		se	J				☆		Z.	
	J <i>A</i>	N	FI	B	M	ΔR	1	PR		AY		JN		JL		JG		EP	0	CT	N	nv .	DI	EC
Date	AM	PM	AM	PM	AM	PM	AM	PM	AM	PM	AM	PM	AM	PM	AM	PM	AM	PM	AM	PM	AM	PM	AM	PM
1	7:18	4:30	7:03	5:06	6.25	5:42	6:33	7:17	5:47	7:50	5:18	8:19	5:20	8:29	5:45	8:08	6:17	7:23	6:48	6:33	6:24	4:45	6:59	4:21
2	7:18	4:31	7:02	5:07	6.23	5:43	6:31	7:18	5:45	7:51	5:18	8:20	5:21	8:29	5:46	8:07	6:18	7:22	6:49	6:30	6:25	4:43	7:00	4:21
3	7:18	4:32	7:01	5:08	6.22	5:44	6:29	7:19	5:44	7:52	5:17	8:21	5:21	8:29	5:47	8:06	6:19	7:20	6:50	6:28	6:26	4:42	7:01	4:20
4	7:18	4:33	7:00	5:09	6:20	5:45	6:28	7:20	5:43	7:53	5:17	8:22	5:22	8:29	5:48	8:05	6:20	7:18	6:51	6:26	6:27	4:41	7:02	4:20
5	7:18	4:34	6:59	5:11	6:18	5:47	6:26	7:21	5:42	7:54	5:17	8:22	5:22	8:28	5:49	8:03	6:21	7:16	6:52	6:25	6:28	4:40	7:03	4:20
6	7:18	4:35	6:58	5:12	6:17	5:48	6:24	7:22	5:40	7:55	5:17	8:23	5:23	8:28	5:50	8:02	6:22	7:15	6:54	6:23	6:30	4:39	7:04	4:20
7	7:18	4:36	6:57	5:13	6:15	5:49	6:23	7:23	5:39	7:56	5:16	8:24	5:24	8:28	5:51	8:01	6:23	7:13	6:55	6:21	6:31	4:38	7:05	4:20
8	7:18	4:37	6:56	5:15	7:13	6:50	6:21	7:24	5:38	7:57	5:16	8:24	5:24	8:27	5:52	8:00	6:24	7:11	6:56	6:20	6:32	4:36	7:06	4:20
9	7:18	4:38	6:55	5:16	7:12	6:51	6:19	7:26	5:37	7:58	5:16	8:25	5:25	8:27	5:53	7:58	6:25	7:10	6:57	6:18	6:33	4:35	7:07	4:20
10	7:17	4:39	6:53	5:17	7:10	6:52	6:18	7:27	5:36	7:59	5:16	8:25	5:26	8:26	5:55	7:57	6:26	7:08	6:58	6:17	6:35	4:34	7:07	4:20
11	7:17	4:40	6:52	5:18	7:08	6:53	6:16	7:28	5:35	8:00	5:16	8:26	5:27	8:26	5:56	7:55	6:27	7:06	6:59	6:15	6:36	4:33	7:08	4:20
12	7:17	4:41	6:51	5:20	7:07	6:55	6:15	7:29	5:34	8:01	5:16	8:26	5:27	8:25	5:57	7:54	6:28	7:04	7:00	6:13	6:37	4:32	7:09	4:20
13	7:17	4:42	6:50	5:21	7:05	6:56	6:13	7:30	5:32	8:02	5:15	8:27	5:28	8:25	5:58	7:53	6:29	7:03	7:01	6:12	6:37	4:32	7:10	4:21
14	7:16	4:44	6:48	5:22	7:03	6:57	6:11	7:31	5:31	8:03	5:15	8:29	5:29	8:24	5:59	7:51	6:30	7:01	7:02	6:10	6:39	4:31	7:11	4:21
15	7:16	4:45	6:47	5:23	7:02	6:58	6:10	7:32	5:30	8:04	5:15	8:27	5:30	8:23	6:00	7:50	6:31	6:59	7:04	6:09	6:41	4:30	7:11	4:21
16	7:15	4:46	6:46	5:25	7:00	6:59	6:08	7:33	5:30	8:05	5:16	8:28	5:31	8:23	6:01	7:48	6:33	6:58	7:05	6:07	6:42	4:29	7:12	4:21
17	7:15	4:47	6:44	5:26	6:58	7:00	6:07	7:34	5:29	8:06	5:16	8:28	5:31	8:22	6:02	7:47	6:34	6:56	7:06	6:05	6:42	4:28	7:13	4:22
18	7:14	4:48	6:43	5:27	6:57	7:01	6:05	7:35	5:28	8:07	5:16	8:28	5:32	8:21	6:03	7:45	6:35	6:54	7:07	6:04	6:44	4:27	7:13	4:22
19	7:14	4:49	6:41	5:28	6:55	7:02	6:04	7:37	5:27	8:08	5:16	8:28	5:33	8:21	6:04	7:44	6:36	6:52	7:08	6:02	6:46	4:27	7:14	4:22
20	7:13	4:51	6:40	5:30	6:53	7:04	6:02	7:38	5:26	8:09	5:16	8:29	5:34	8:20	6:05	7:42	6:37	6:51	7:09	6:01	6:47	4:26	7:14	4:22
21	7:12	4:52	6:39	5:31	6:52	7:05	6:01	7:39	5:25	8:10	5:16	8:29	5:35	8:19	6:06	7:41	6:38	6:49	7:10	5:59	6:48	4:25	7:15	4:23
22	7:12	4:53	6:37	5:32	6:50	7:06	5:59	7:40	5:24	8:11	5:17	8:29	5:36	8:18	6:07	7:39	6:39	6:47	7:12	5:58	6:49	4:25	7:15	4:24
23	7:11	4:54	6:36	5:33	6:48	7:07	5:58	7:41	5:24	8:12	5:17	8:29	5:37	8:17	6:08	7:38	6:40	6:45	7:13	5:57	6:50	4:24	7:16	4:25
24	7:10	4:55	6:34	5:35	6:46	7:08	5:56	7:42	5:23	8:13	5:17	8:30	5:38	8:16	6:09	7:38	6:41	6:44	7:14	5:55	6:51	4:24	7:16	4:25
25	7:10	4:57	6:33	5:36	6:45	7:09	5:55	7:43	5:22	8:14	5:17	8:30	5:39	8:15	6:10	7:35	6:42	6:43	7:15	5:54	6:52	4:23	7:17	4:26
26	7:09	4:58	6:31	5:37	6:43	7:10	5:53	7:44	5:22	8:15	5:18	8:30	5:40	8:14	6:11	7:33	6:43	6:40	7:16	5:52	6:54	4:23	7:17	4:26
27	7:08	4:59	6:29	5:38	6:41	7:11	5:52	7:45	5:21	8:16	5:18	8:30	5:41	8:13	6:12	7:31	6:44	6:38	7:18	5:51	6:55	4:22	7:17	4:27
28	7:07	5:01	6:28	5:39	6:40	7:12	5:51	7:46	5:20	8:16	5:19	8:30	5:41	8:12	6:13	7:30	6:45	6:37	7:19	5:50	6:56	4:22	7:17	4:28
29	7:06	5:02	6:26	5:41	6:38	7:14	5:49	7:48	5:20	8:17	5:19	8:29	5:42	8:11	6:14	7:28	6:46	6:35	7:20	5:48	6:57	4:21	7:18	4:29
30	7:05	5:03			6:36	7:15	5:48	7:49	5:19	8:18	5:20	8:29	5:43	8:10	6:15	7:27	6:47	6:33	7:21	5:47	6:58	4:21	7:18	4:29
31	7:04	5:04			6:35	7:16		no ann	5:19	8:19			5:44	8:9	6:16	7:25			7:22	5:46			7:18	4:30

Eastern Standard Time approximate for Central Connecticut and adjusted for Daylight Saving Time.



Be A Good Steward. Clean. Drain. Dry. StopAquaticHitchhikers.org



Important Information for anyone using a kayak, canoe, stand up paddleboard or other manually propelled boat.

Manually propelled boating activities such as rowing, stand up paddleboarding (SUP), canoeing and kayaking are rapidly evolving. It seems that new styles of these boats and ways to enjoy them are appearing nearly every day. Boats such as pedal driven kayaks and inflatable stand up paddleboards are attracting many new boaters and opening up new waters for many. Although these boats are attracting attention, traditional canoeing and kayaking activities are also gaining in popularity.

Unfortunately, the increase number of manually propelled boaters has also increased the number of paddling related injuries and deaths. No formal education is required to use a manually propelled boat in Connecticut. However, here are some rules that should be followed and good advice that will help keep your day on the water safe, comfortable, and fun from the start.

Take a lesson: Before venturing out on the water, consider taking a paddling course. The time and money you spend are well worth the investment! Knowing how to dress, the correct paddle strokes, the navigation rules, what equipment you should have with you on the water and how to use it, what to do in an emergency, being able to right and get back in your boat if you capsize are all skills that may lengthen your season and add to your boating enjoyment. Many of the paddling related accidents and deaths in Connecticut might have been avoided had the victims received some form of education.

Do NOT paddle impaired: Do not drink alcohol or use drugs with serious side effects before or while paddling. These substances can reduce reaction time, balance, coordination, and judgment - all of which are vital to your survival in a threatening situation.

Put contact information on your boat: Attach an "IF FOUND" sticker to your unregistered boat or write the boat owners contact information in the boat. This contact information can help rescuers locate you faster should an emergency situation occur and the boat is found unattended. (See page 43, for more information about "If Found" stickers.)

Know your ability: Be honest with yourself when planning a trip. Rough water, white water, or rapids can be difficult for experienced paddlers and are no place for beginners. Check the weather forecast, tides and water flows before heading out to a location and for the

Paddling Is Like Other Sports! You need to have the right equipment and know the rules so that you can perform your best. Wear a hat to keep you warm or cool. Outer layers should be Base layers help move water repellent and moisture away from wind resistant your skin Purchase and WEAR a Comfortable Life Jacket Gloves intended for wet conditions will add greatly to your paddling comfort Avoid cotton fabrics. they retain moisture insulating layers and do not retain heat should be made of as well as other fabrics natural (wool) or synthetic (fleece) fibers. These fabrics are breathable and insulate you when wet Footwear designed Street shoes will for water sports can become water keep your feet warmer logged and will and dryer than sho not keep you designed for land us

Always dress appropriately keeping in mind the water temperature. The best clothing recommendations will change seasonally but should always include wearing a life jacket.

PADDLING AWARENESS

period of time you plan to be on the water. Changes in weather, tides and water flows can easily turn a calm waterbody that is within your paddling abilities into a deadly environment. Our website contains links to a number of good Connecticut weather forecasts and resources. www.ct.gov/deep/boatingweather.

Plan ahead: Know the waters that you are paddling and plan your day accordingly. Tell someone where you are going, what boat you are taking and when you plan on returning; this is called filing a "float plan." The information in a "float plan" will help first responders find and rescue you faster should an accident occur.

Avoid Paddling Alone: Paddle with a friend or group. You will have someone that can help you get back in your boat or call for help if needed.

Wear appropriate clothing: The correct clothing choices can add significantly to your paddling comfort, extend your boating season and might save your life. Chose the most appropriate clothing. Dress in layers that will retain body heat when wet (fleece) and outer layers that repels water. Avoid cotton, which stays wet and does not retain heat. Wear a hat! If you are a paddling in the cold water seasons consider investing in a wet or drysuit, you will be amazed at the difference in comfort they make.

WEAR A LIFE JACKET! The majority of paddlers that have died in Connecticut were NOT wearing a life jacket. Sadly, if they had been, the outcome of these accidents could have been much different. Connecticut law requires there be a properly fitting life jacket for everyone onboard a manually propelled vessel at all times. It also requires that all children less than thirteen years of age at any time during the year, and all adults between Oct 1 and May 31, wear a properly fitting life jacket while onboard a manually propelled vessel.

Note: Stand-up paddleboards are considered vessels (boats) by the U.S. Coast Guard unless they are being used in a surf zone or designated swim area. Anyone who is using a stand-up paddleboard is required to abide by all boating laws.

Attach a whistle to vour life iacket: The sound of a whistle will travel farther than your voice and will better attract attention. Connecticut and federal laws require a sound producing device onboard all vessels.

Bring a communication device: Carry a phone in a water-proof bag and/or a waterproof marine VHF radio. In coastal/tidal waters a VHF radio is the best way to call for help. By using its modern VHF radio technology, the US Coast Guard can accurately pinpoint the location of a VHF radio transmission and send rescuers to that location faster than using traditional searching techniques. Use VHF channel 16 to call the USCG. It is the international distress, safety and hailing channel.

Know the local regulations and navigation rules: Waterways are filled with all types of vessels engaged in many different activities. Knowing and understanding the basic "rules of the road" will help make everyone's day on the water much safer and enjoyable. Please DO NOT paddle in the middle of main channels, high traffic areas or interfere with the passage of other boat traffic.

Keep a lookout: Small paddlecraft can be difficult to see. Always keep an eye out for other boats that are coming close to you. If possible, wear brightly colored clothes or use other means to make you and your boat more visible on the water. Beware, that large boats DO NOT stop very quickly. Do your best to avoid putting yourself in a dangerous situation and remember that larger boats may not be able to avoid a collision.



BOATING ACCIDENT REPORT

PREVIOUS EDITIONS ARE OBSOLETE Revised 9/2016

STATE OF CONNECTICUT DEPARTMENT OF ENERGY & ENVIRONMENTAL PROTECTION **BUREAU OF OUTDOOR RECREATION**

BOATING DIVISION

P.O. BOX 280, OLD LYME CT 06371-0280 (860) 434-8638 or FAX (860) 434-3501



POLICE DEPARTMENT NAME AND CASE NO. (If any)

The operator of a vessel used for recreational purposes is required to file a report in writing within 48 hours whenever an accident results in loss of life, disappearance from a vessel or injury which requires medical attention beyond first aid. If total damage to all property is in excess of \$500, a report must be filed within 5 days. Reports shall be submitted to the commissioner of Energy and Environmental Protection at the above address. If the operator is unable to report the accident, the boat owner or survivor of the accident should prepare the report. Any person violating these requirements is subject to the penalties prescribed by law. YOUR VESSEL INFORMATION (Vessel # 1) COMPLETE ALL BLOCKS (Indicate those not applicable by "N/A" NAME AND ADDRESS OF OPERATOR GENDER OPERATOR'S EXPERIENCE ON THIS VESSEL OPERATOR'S FORMAL BOATING INSTRUCTION Under 20 hours 100 to 500 hours (Check all that apply) 20 to 100 hours Over 500 hours None OPERATOR'S PHONE NUMBER State Course OPERATOR'S EXPERIENCE ON OTHER VESSELS USCG Aux. Course Under 20 hours 100 to 500 hours **US Power Squadrons** OPERATOR'S SAFE BOATING OR PWC CERTIFICATE # 20 to 100 hours Over 500 hours Other unknown unknown NAME AND ADDRESS OF OWNER SAME AS ABOVE RENTED BOAT? NUMBER OF PEOPLE ON BOARD NUMBER OF PEOPLE BEING TOWED ex. skier, tuber ___ Y □ N REGISTRATION NUMBER STATE MAKE MODEL & YEAR HULL INDENTIFICATION NUMBER **BOAT NAME** TYPE OF VESSEL HULL MATERIAL ENGINE TYPE PROPULSION **ENGINES** LENGTH BEAM (Width) DEPTH FROM TRANSOM TO KEEL ft. Propeller Paddlecraft **Auxiliary Sail PWC** Fiberglass Outboard Manual Cabin Motorboat Pontoon Boat Rubber/Vinyl/Canvas Pod Drive Water Jet **FUEL TYPE** Houseboat Rowboat Plastic Sterndrive Sail Inflatable Boat Sail ONLY Steel Other Air Thrust Gasoline Electric Open Motorboat Other Wood Other HP Other ☐ Diesel Other SAFETY EQUIPMENT ON VESSEL HAS VESSEL HAD A VESSEL SAFETY CHECK WITHIN THE PAST YEAR? Were They USCG approved? Yes No PERSONAL FLOTATION DEVICES Number of Life Were They Used? Yes No Yes No Given A VSC Sticker? Yes No Jackets Onboard: Yes No Were They Accessible? ORGANIZATION THAT CONDUCTED THE VESSEL SAFETY CHECK FIRE EXTINGUISHERS Were They Used? Yes No USCG Auxiliary US Power Squadrons DEEP Other Number of Fire Extinguishers and Type: **ACCIDENT DETAILS** DATE OF ACCIDENT # VESSELS INVOLVED NAME OF WATER BODY EXACT LOCATION If possible, provide Latitude and Longitude **INEAREST TOWN** AM PM WEATHER CONDITIONS WAVE CONDITIONS VISIBILITY EST. AIR TEMP STRONG CURRENT? WEATHER ENCOUNTERED? Good Poor ☐ Yes ☐ No was as forecast None Clear Raining Calm (Under 6in.) CONGESTED WATERS? not as forecast Fair Light (0 - 12 mph) Cloudy Hazy Choppy (6in. - 2ft.) ☐ Yes No no forecast obtained Moderate (12-25 mph) EST, WATER TEMP TIME OF DAY HAZARDOUS WATERS? None Foggy Snowing Rough (2ft. - 6ft.) Strong (25-55 mph) Yes Yes ☐ No Other Very Rough (over 6ft.) Stormy (over 55 mph) Day Night ESTIMATED SPEED OPERATOR/PASSENGER ACCIDENT EVENTS (Check all applicable) CONTRIBUTING FACTORS (check all applicable) ACTIVITIES (Check all applicable) 0 - 10 mph None Collision w/ Recreational Vessel Alcohol Use People on Gunwale/Bow/Transom Collision w/ Commercial Vessel Drug Use Force of Wake/Wave 11 -20 mph Recreational 21 - 40 mph Collision w/ Fixed Object Hazardous Waters Heavy Weather Sharp Turn Over 40 mph Commercial Collision w/ Floating Object **Excessive Speed** Collision w/Submerged Object Improper Anchoring **Hull Failure** OPERATION AT TIME OF ACCIDENT Starting in Gear Improper Loading Sinking (Check all applicable) Restricted Vision (ex., fog) Fishing Grounding Overloading Hunting White Water Activity Missing/Inadequate Aids to Nav. Cruising (underway under power) Capsizing Improper Lookout Changing Direction Operator Inattention Inadequate On-Board Nav. Lights Flooding / Swamping Changing Speed Tubing Fire / Explosion (Fuel) Operator Inexperience Dam/Lock Language Barrier Racing Waterskiing Fire / Explosion (Non-Fuel) Other (describe) Sailing Starting Engine Navigation Rules Violation Person Electrocuted At Anchor **Making Repairs** Carbon Monoxide Exposure Failure to Vent Ignition of Fuel or Vapors Relaxing Tied to Dock / Mooring Person Struck By Vessel Rowing / Paddling Other: (list) Person Fell Overboard Machinery Failure **Equipment Failure** Drifting Person Struck By Propeller (check applicable below) (check applicable below) **Being Towed** Sudden Medical Condition Engine Sail/Mast **Auxiliary Equipment** Towing Another Vessel Person Fell On/Within Vessel Fire Extinguisher Electrical Sys. Seats Launching Mishap of Skier, Tuber, wake brd On-Board Lights Fuel System Sound Equip. (ex. horn) Person Left Vessel Voluntarily Docking / Undocking Radio Ventilation Other Other: (list) Person Ejected from Vessel Throttle Steering Other (describe) Shift On-Board Nav. Aids (ex., GPS)

	INJUI	RED / MISSING / I	DECEASED						
NAME AND ADDRESS OF VICTIM	AGE D.O.B.	GENDER M [☐ F ONBOAF		A PFD WORN?	☐ Treatment Beyond 1st Aid☐ Victim Was Hospitalized			
	DEATH CAUSED BY: (If	applicable) Other	, MISSING	TYPE OF INJURY		LOCATION OF INJURY			
NAME AND ADDRESS OF VICTIM	AGE D.O.B.	GENDER	ONBOAR	· · · · ·	A PFD WORN?	☐ Treatment Beyond 1st Aid☐ Victim Was Hospitalized			
	DEATH CAUSED BY: (If	applicable) Trauma Other	MISSING Y N	TYPE OF INJURY		LOCATION OF INJURY			
NAME AND ADDRESS OF VICTIM	AGE D.O.B.	GENDER	ONBOAR	RD VESSEL WAS	A PFD WORN?				
		□ M [F		res 🗌 No	Treatment Beyond 1st Aid Victim Was Hospitalized			
	DEATH CAUSED BY: (If Drowning	applicable) Trauma	MISSING Y N	TYPE OF INJURY		LOCATION OF INJURY			
NOTE: If more space is needed to	o list information con	cerning Injured /	Missing / Dec	eased persons	please attach	n a separate page.			
		PROPERTY DAM	IAGE						
I —	RTY DAMAGE DESCRIPTION (essel Was A Loss.	\$	——— Vessel's	Value					
Other Property \$									
	A	CCIDENT DESCR	IPTION						
		ALCOHOL / DRUG	G USE						
Did the operator consume any alcohol or do drugs				A Little	ot None	Alcohol Drugs Both			
Did any of the passengers consume any alcohol or vessel?	do drugs before or dur	ing the operation o	_	_	ot None	Alcohol Drugs Both			
Was there any alcohol or drugs onboard during the If this accident involved more than one vessel, was	•			A Little □ A Lo	ot None None	☐ Alcohol ☐ Drugs ☐ Both ☐ Alcohol ☐ Drugs ☐ Both			
vessel(s) had consumed any alcohol or done drugs	5?								
OTHER VESSEL (Vessel NAME AND ADDRESS OF OPERATOR	AGE D.O.B.	els were involved, ple GENDER		parate sheet of po ATION NUMBER	,	formation. FACTURER			
	OPERATOR'S PHONE N	□ M [TIFICATION NUMBER			
	OFERATOR 3 FITONET	NOMBEN	BOATNA	NVIL.	TIOLE INDEN	TIFICATION NOWIBER			
	TYPE OF VESSEL (Use	categories from page 1		ox.) OPERATION (U	se categories froi	m page 1) RENTED BOAT?			
NAME, ADDRESS, AND PHONE NUMBER OF OWNER	SAME AS ABOVE			11.		NUMBER OF PEOPLE ON BOARD			
		SIGNATURE							
The information on this form is certific	ed under penalty			ue and comp	olete.				
X Signature of person completing th	nis report	Date		Printed name of person completing this report					
Address (Street, Town, State	e)	Phone							
INVOLVEMENT: Operator Owner V	Witness: Other:								

 $This form is available on-line in a PDF version you can fill out on your computer. Visit: \underline{www.ct.gov/deep/boating}$



ENGAGE.

CONNECT.

When you join America's Boating Club, you learn boating skills, share in the fun, and connect to the boating community. Come boat with us!



Learn more at www.americasboatingclub.org



America's Boating Club® is a registered trademark of the United States Power Squadrons®

Proudly sponsored by the United States Power Squadrons of Darien, Fairfield (Penfield), Greenwich, Hartford, Lake Candlewood, Manchester, Meriden, Middletown, Milford, New Britain, New Haven, New London, Norwalk, Norwich, Saybrook, Stamford and Waterbury.

BOAT SAFE CONNECTICUT

"Boating Education Simplified" **One-day State Boating License Class**

We are the Preferred Connecticut boating education and licensing provider to Carefree Boat Clubs, Freedom Boat Clubs, Marinas, Park and Rec.

Departments, and Yacht Clubs throughout the state. How about your club or

organization?

We make boating safe. simple and fun for everyone!

Boat Safe Connecticut provides public and private boating license classes in CT and neighboring states. We offer on-the-water and hands-on training. Licensed U.S.C.G. Captains are available for boat delivery, off season shuttling and charters.

Receive your license that day!













Nothing says it better than our customers:

Mark is great, covered a lot of questions we had outside the curriculum. Our family took the class in our home and got our certificates that day. Couldn't have gone better. - George Cole, Greenwich, CT

Great instructor with a wealth of boating knowledge and many years of experience. Use of boating props, relevant boating stories, student participation in demonstrations and humor make what can be a long class more enjoyable and recall of pertinent information at test time much easier. A great class for anyone looking for certification or just more boating knowledge.

- Laurie H., Somers, CT

An efficient and effective way to get your boating license from a deeply knowledgeable instructor!

- Jim Forde, Stamford, CT